

FREDERICK W. HODGE COLLECTION



The original of this book is in the Cornell University Library.

There are no known copyright restrictions in the United States on the use of the text.

THE

CORONADO EXPEDITION

1540-1542

BY

GEORGE PARKER WINSHIP

EXTRACT FROM THE FOURTEENTH ANNUAL REPORT OF THE BUREAU OF ETHNOLOGY



WASHINGTON
GOVERNMENT PRINTING OFFICE
1896

THE CORONADO EXPEDITION, 1540-1542

BY

GEORGE PARKER WINSHIP

CONTENTS

	Page
Introductory note	339
Itinerary of the Coronado expeditions, 1527–1547	341
Historical introduction	345
The causes of the Coronado expedition, 1528-1539	345
Alvar Nuñez Cabeza de Vaca	345
The governors of New Spain, 1530-1537	350
The reconnoissance of Friar Marcos de Niza	353
The effect of Friar Marcos' report	362
The expedition to New Mexico and the great plains	373
The organization of the expedition	373
The departure of the expedition	382
The expedition by sea under Alarcon	385
The journey from Culiacan to Cibola	386
The capture of the Seveu Cities	388
The exploration of the country	389
The Spaniards at Zuñi	389
The discovery of Tusayan and the Grand canyon	390
The Rio Grande and the great plains	390
The march of the army from Culiacan to Tignex	391
The winter of 1540-1541 along the Rio Grande	392
The Indian revolt	392
The stories about Quivira	393
The journey across the buffalo plains	395
The winter of 1541-1542	399
The friars remain in the country	400
The return to New Spain	401
The end of Coronado	402
Some results of the expedition	403
The discovery of Colorado river	403
The voyage of Alarcon	403
The journey of Melchior Diaz	406
The Indian uprising in New Spain, 1540-1542	408
Further attempts at discovery	411
The voyage of Cabrillo	411
Villalobos sails across the Pacific	412
The narrative of Castañeda	413
Bibliographic note	413
The Spanish text	414
Proemio	414
Primera parte	416
Capitulo primero donde se trata como se supo la primera pobla-	
cion de las siete ciudades y como Nuño de guzman hiçoa rmada	
para descubrirlla	416
I'	-

•	
The narrative of Castañeda—Continued.	Page
The Spanish text—Continued.	
Primera parte—Continued.	
Capitulo segundo como bino a ser gouernador françisco uasques coronado y la segundo relaçion que dio cabeça de uaca	417
Capitulo terçero como mataron los de cibola a el negro esteuan y fray marcos bolbio huyendo	418
Capitulo quarto como el buen don Antonio de mendoça hiço jor- nada para el descubrimiento de Cibola	419
Capitulo quinto que trata quienes fueron por capitanes a cibola Capitulo sexto como se juntaron en conpostela todas las capitanias	420
y salieron en orden para la jornada	421 422
Capitulo otauo como el campo entro cu la uilla de culiacan y el recebimiento que se hiço y lo que mas acaeçio hasta la partida	423
Capitulo nueve como el canpo salio de culiacan y llego el general a cibola y el campo a señora y lo que mas acaecio	424
Capitulo decimo como el campo salio de la nilla do senora que- dando la nilla poblada y como llego a cibola y lo que le a nino en el camino a el capitan melchior dias yendo en demanda de los	
nabios y como descubrio el rio del tisou	425
que mas acaecion	428
Capitulo doçe como binieron a cibola gentes de cicuye a ber los christianos y como fue her ^{do} de aluarado a ber las uacas	430
Capitulo trece como el general llego con poca gente la nia de tuta- haco y dexo campo a don tristan que lo llebo a tiguex	432
Capitulo catorce como el campo salio de sibola para tiguex y lo que les acaeçio en el camino con niebe	432
Capitulo quinçe como se alço tiguex y el castigo que eu ellos ubo sin que lo ubiese en el causador	433
Capitulo desiseis como se puso cerco a tignex y se gano y lo que mas acontencio mediante el cerco	435
Capitulo desisiete como binieron a el campo mensajeros del ualle de señora y como murio el capitan melchior dias eu la jornada	
de tizon	438
çipio de la riqueça	439
Capitulo desinueve como salieron en demanda de quiura y lo que acontecio eu el camino	440
Capitulo neinte como cayeron grandes piedras en el campo y como se descubrio otra barranca donde se dibidio el campo en dos partes	442
Capitulo ueinte y uno como el campo bolbio a tiguex y el general llego a quiuira	443
Capitulo ueinte y dos como el general bolbio de quiuira y se hiçie- ron otras entradas debajo del norte	445
Segunda parte en que se trata de los pueblos y prouincias de altos y de	7.40
sus ritos y costumbres recopilada por pedro de castañeda ueçuno de la ciudad de Naxara	446
Capitulo primero de la prouincia de Culiacan y de sus ritos y cos-	*40

The narrative of Castañeda—Continued.	Page
The Spanish text—Continued.	
Segunda parte—Continued.	
Capitulo segundo de la prouincia de petlatlan y todo lo poblado	
hasta chichilticale	448
Capitulo tercero de lo ques chichilticale y el despoblado de cibola	
sus costumbres y ritos y de otras cosas	450
Capitulo quarto como se tratan los de tiguex y de la prouincia de	
tiguex y sus comarcas	451
Capitulo quinto de cicuyc y los pueblos de su contoruo y de como	
uuas geutes binieron a conquistar aquella tierra	452
Capitulo sexto en que se declara quantos fueron los pueblos que se	
uieron en los poblados de terrados y lo poblado de ello	454
Capitulo septimo que trata de los llanos que se atrabesaron de	
bacas y de las gentes que los habitan	455
Capitulo ocho de quiuira y en que rumbo esta y la notiçia que dan.	456
Tercera parte como y en que se trata aquello que aconteçio a francisco	
uasques coronado estando inbernando y como dexo la jornada y se	
bolbio a la nueba españa	458
Capitulo primero como bino de Señora dou pedro de touar con	200
gente y se partio para la uueba españa dou garci lopes de car-	
denas	458
Capitulo segundo como cayo el general y se hordeno la buelta	-00
para la nueba españa.	459
Capitulo terçero como se alço Suya y las causas que para ello die-	100
ron los pobladores.	460
Capitulo quarto como se quedo fray juan de padilla y fray luis en	100
la tierra y el campo se aperçibio la buelta de mexico	461
Capitulo quinto como el canpo salio del poblado y camiuo a culia-	102
can y lo que aconteçio en el camino	462
Capitulo sexto como el general salio de culiacan para dar quenta a	-0-
el uisorey del campo que le encargo	463
Capitulo septimo de las cosas que le acouteçieron al capitan Juan	-00
gallego por la tierra alçada lleuando el socorro	464
Capitulo otauo en que se quentan algunas cosas admirables que se	
bieron en los llanos con la façion de los toros	466
Capitulo uono que trata el rumbo que llebo el campo y como se	
podria yr a buscar otra uia que mas derecha fuese abieudo de	
boluer aquella tierra	46 8
Translation of the narrative of Castaneda	470
Preface	470
First Part	472
Chapter 1, which treats of the way we first came to know about	
the Seven Cities, and of how Nuño de Guzmau made an expedi-	470
tion to discover them	472
Chapter 2, of how Francisco Vazquez Coronado came to be gov-	454
ernor, and the second account which Cabeza de Vaca gave	474
Chapter 3, of how they killed the negro Stephen at Cibola, and	475
Friar Marcos returned in flight	475
expedition to discover Cibola	476
Chapter 5, concerning the captains who went to Cibola	477
Chapter 6, of how all the companies collected in Compostela and	#11
set off on the journey in good order	478
Chapter 7, of how the army reached Chiametla, and the killing	110
of the army-master, and the other things that happened up to	
the arrival at Culiacan	479

The narrative of Castañeda—Continued.	Page
Translation of the narrative of Castaneda—Continued.	
First Part—Continued.	
Chapter 8, of how the army entered the town of Culiacan and the	
reception it received, and other things which happened before	
the departure	481
	401
Chapter 9, of how the army started from Culiacan and the arrival	
of the general at Cibola and of the army at Señora and of other	400
things that happened	482
Chapter 10, of how the army started from the town of Señora, leaving it inhabited, and how it reached Cibola, and of what happened to Captain Melchior Diaz on his expedition in search	
of the ships and how he discovered the Tison (Firebrand)	404
river	484
Chapter 11, of how Don Pedro de Tovar discovered Tusayan or	
Tutahaco and Don Garcia Lopez de Cardenas saw the Firebrand	
river and the other things that had happened	487
Chapter 12, of how people came from Cicuye to Cibola to see the	
Christians, and how Hernando de Alvarado went to see the	
cows	490
Chapter 13, of how the general went toward Tutahaco with a few	
men and left the army with Don Tristan, who took it to Tiguex	492
Chapter 14, of how the army went from Cibola to Tiguex and	
what happened to them on the way, on account of the snow	493
Chapter 15, of why Tiguex revolted, and how they were pun-	
ished, without being to blame for it	494
Chapter 16, of how they besieged Tiguex and took it, and of what	
happened during the sicge	497
Chapter 17, of how messengers reached the army from the valley of Señora, and how Captain Melchior Diaz died on the expe-	
dition to the Firebrand river	501
Chapter 18, of how the general managed to leave the country in	
peace so as to go in search of Quivira, where the Turk said	
there was the most wealth	502
Chapter 19, of how they started in search of Quivira and of what	
happened on the way	504
Chapter 20, of how great stones fell in the camp, and how they	
discovered another ravine, where the army was divided into	
two parts	506
Chapter 21, of how the army returned to Tignex and the general	
reached Quivira	508
Chapter 22, of how the general returned from Quivira and of	
other expeditions toward the north	510
Second Part, which treats of the high villages and provinces and of	
their habits and customs, as collected by Pedro de Castañeda, native	
of the city of Najara	512
Chapter 1, of the province of Culiacan and of its habits and	
customs	513
Chapter 2, of the province of Petlatlan and all the inhabited	
country as far as Chichilticalli	514
Chapter 3, of Chichilticalli and the desert, of Cihola, its customs	
and habits, and of other things	516
Chapter 4, of how they live at Tiguex, and of the province of Tiguex and its neighborhood	
Chapter 5, of Cicuye and the villages in its neighborhood, and	5 1 9
of how some people came to conquer this country	523
The state of the s	1140

The narrative of Castaneda—Continued.	Page
Translation of the narrative of Castaneda-Continued.	_
Second Part—Continued.	
Chapter 6, which gives the number of villages which were seen in	
the country of the terraced houses, and their population	524
Chapter 7, which treats of the plains that were crossed, of the cows,	
and of the people who inhabit them	526
Chapter 8, of Quivira, of where it is and some information about	
it	528
Third Part, which describes what happened to Francisco Vazquez	0_0
Coronado during the winter, and how he gave up the expedition	
and returned to New Spain	530
Chapter 1, of how Don Pedro de Tovar came from Señora with	
some men, and Don Garcia Lopez de Cardenas started back to	
New Spain.	530
Chapter 2, of the general's fall and of how the return to New Spain	000
was ordered	531
Chapter 3, of the rebellion at Suya and the reasons the settlers	002
gave for it	533
Chapter 4, of how Friar Juan de Padilla and Friar Luis remained	000
in the country and the army prepared to return to Mexico	534
Chapter 5, of how the army left the settlements and marched to	
Culiacan, and of what happened on the way	537
Chapter 6, of how the general started from Culiacan to give the	
viceroy an account of the army with which he had been in-	
trusted	538
Chapter 7, of the adventures of Captain Juan Gallego while he	
was bringing reenforcements through the revolted country	540
Chapter 8, which describes some remarkable things that were seen	
on the plains, with a description of the bulls	541
Chapter 9, which treats of the direction which the army took, and	
of how another more direct way might be found if anyone was	
going to return to that country	544
Translation of the letter from Mendoza to the King, April 17, 1540	547
Translation of the letter from Coronado to Mendoza, August 3, 1540	552
Translation of the Traslado de las Nuevas	564
Relación postrera de Sívola	566
Spanish text	566
Translation	568
Translation of the Relacion del Suceso	572
Translation of a letter from Coronado to the King, October 20, 1541	580
Translation of the narrative of Jaramillo	584
Translation of the report of Hernando de Alvarado	594
Testimony concerning those who went on the expedition with Francisco Vaz-	
quez Coronado.	596
A list of works useful to the student of the Coronado expedition	599

TLLUSTRATIONS

			Page
PLATE	XXXVIII.	The New Spain and New Mexico country	345
		The Ulpius globe of 1542	349
		Sebastian Cabot's map of 1544	353
		Map of the world by Ptolemy, 1548	357
		Battista Agnese's New Spain, sixteenth century	361
		The City of Mexico about 1550, by Alonzo de Santa Cruz	365
	XLIV.	Zaltieri's karte, 1566	369
		Mercator's northwestern part of New Spain, 1569	373
		Mercator's interior of New Spain, 1569	377
		Abr. Ortelius' Theatrum Orbis Terrarum, 1570.	381
		Dourado's Terra Antipody Regis Castele Inveta, 1580	385
		Western hemisphere of Mercator, 1587	389
		Northern half of De Bry's America Sive Novvs Orbis, 1596	393
		Wytfliet's Vtrivsqve Hemispherii Delineatio, 1597	397 401
		Wytfliet's New Granada and California, 1597	
		Wytfliet's kingdoms of Quivira, Anian, and Tolm, 1597	405 409
		Matthias Quadus' Fasciculus Geographicus, 1608	512
		The buffalo of Gomara, 1554	516
		The buffalo of De Bry, 1595.	520
		On the terraces at Zuñi.	525
		Middle court at Zuñi	527
		Zuñi court, showing "balcouy"	529
		Zuni court, showing baroury	531
		Zuñis in typical modern costume	534
		Hopi maidens, showing primitive Pueblo bairdressing	536
		-Hopi grinding and paper-bread making	539
		Hopi basket maker	543
		Pueblo pottery making	547
		Pueblo spinning and weaving	551
		The Tewa pueblo of P'o-who-gi or San Ildefonso	555
		Pueblo of Jemez	559
	LXX.	Ruius of Spanish church above Jemez	562
	LXXI.	The Keres pueblo of Sia	569
	LXXII.	The Keres pueblo of Cochití	571
	LXXIII.	The Tewa pueblo of Nambe	573
	LXXIV.	A Nambe Indian in war costume.	576
	LXXV.	A Nambe water carrier	578
1	LXXVI.	The Keres pueblo of Katishtya or San Felipe	583
		The south town of the Tiwa pueblo of Taos	585
	LXXVIII.	The Tewa pueblo of K'hapóo or Santa Clara	587
		The Tewa pueblo of Ohke or San Juan	589
	LXXX.	A native of San Juan	592
		A native of Pecos	596
	LXXXII.	Facsimile of pages of Castañeda's relacion	456
	LXXXIII.	Facsimile of pages of Castañeda's relacion	442
	LXXXIV.	Facsimile of pages of Castañeda's relacion	466
	14 ETE	I——22	

THE CORONADO EXPEDITION, 1540-1542

BY GEORGE PARKER WINSHIP

INTRODUCTORY. NOTE

The following historical introduction, with the accompanying translations, is the result of work in the Seminary of American History at Harvard University. Undertaken as a bit of undergraduate study, it has gradually assumed a form which has been considered worthy of publication, chiefly because of the suggestions and assistance which have been given with most generous readiness by all from whom I have had occasion to ask help or advice. To Dr Justin Winsor; to Professor Henry W. Haynes, who opened the way for students of the early Spanish history of the North American southwest: to Dr J. Walter Fewkes, who has freely offered me the many results of his long-continued and minute investigations at Tusayan and Zuñi; and to the careful oversight and aid of Mr F. W. Hodge and the other members of the Bureau of Ethnology, much of the value of this work is due. Mr Augustus Hemenway has kindly permitted the use of the maps aud documents deposited in the archives of the Hemenway Southwestern Archeological Expedition by Mr Adolph F. Bandelier. My indebtedness to the researches and writings of Mr Bandelier is evident through-Señor Joaquin Garcia Icazbalceta-whose death, iu November, 1894, removed the master student of the documentary history of Mexico-most courteously gave me all the information at his command, and with his own hand copied the Relación postrera de Sívola, which is now for the first time printed. The Spanish text of Castañeda's narrative, the presentation of which for the first time in its original language affords the best reason for the present publication, has been copied and printed with the consent of the trustees of the Lenox Library in New York, in whose custody is the original manuscript. I am under many obligations to their librarian, Mr Wilberforce Eames, who has always been ready to assist me by whatever means were within his power.

The subject of this research was suggested by Professor Channing of Harvard. If my work has resulted in some contribution to the literature of the history of the Spanish conquest of America, it is because of his constant guidance and inspiration, and his persistent refusal to

consent to any abandoning of the work before the results had been expressed in a manner worthy of the university.

Before the completion of the arrangements by which this essay becomes a part of the annual report of the Director of the Bureau of Ethnology, it had been accepted for publication by the Department of History of Harvard University.

GEORGE PARKER WINSHIP
Assistant in American History
in Harvard University.

Cambridge, Massachusetts, February, 1895.

ITINERARY OF THE CORONADO EXPEDITIONS, 1527-1547

1527

June 17 Narvaez sails from Spain to explore the mainland north of the Gulf of Mexico.

1528

April 15 Narvaez lands in Florida.

Sept. 22 The failure of the Narvaez expedition is assured.

1535

Cortes makes a settlement in Lower California. Mendoza comes to Mexico as viceroy of New Spain.

1536

April Cabeza de Vaca and three other survivors of the Narvaez expedition arrive in New Spain.

The Licenciate de la Torre takes the residencia of Nuño de Guzman, who is imprisoned until June 30, 1538.

1537

Franciscau friars labor among the Indian tribes living north of New Spain.

Coronado subdues the revolted miners of Amatepeque.

The proposed expedition under Dorantes comes to naught.

April 20 De Soto receives a grant of the mainland of Florida.

1538

September It is rumored that Coronado has been nominated governor of New Galicia.

1539

Pedro de Alvarado returns from Spain to the New World.

March 7 Friar Marcos de Niza, accompanied by the negro Estevan, starts from Culiacan to find the Seven Cities.

April 18 The appointment of Coronado as governor of New Galicia is confirmed.

May De Soto sails from Habana.

May 9 Friar Marcos enters the wilderness of Arizona.

May 21 Friar Marcos learns of the death of Estevan.

May 25 De Soto lands on the coast of Florida.

July 8 Ulloa sails from Acapulco nearly to the head of the Gulf of California in command of a fleet furnished by Cortes.

August Friar Marcos returns from the north and certifies to the truth

Sept. 2 of his report before Mendoza and Coronado.

October The news of Niza's discoveries spreads through New Spain.

November Mendoza begins to prepare for an expedition to conquer the Seven Cities of Cibola.

Melchior Diaz is sent to verify the reports of Friar Marcos. De Soto finds the remains of the camp of Narvaez at Bahia de los Cavallos.

Nov. 12 Witnesses in Habana describe the effect of the friar's reports.

1540

Jan. 1 Mendoza celebrates the new year at Pasquaro.

Jan. 9 Coronado at Guadalajara.

Feb. 5 Cortes stops at Habana on his way to Spain.

The members of the Cibola expedition assemble at Compostela, where the viceroy finds them on his arrival.

Feb. 22 Review of the army on Sunday.

Feb. 23 The army, under the command of Francisco Vazquez Coronado, starts for Cibola (not on February 1).

Feb. 26 Mendoza returns to Compostela, having left the army two days before, and examines witnesses to discover how many citizens of New Spain have accompanied Coronado. He writes a letter to King Charles V, which has been lost.

March The army is delayed by the cattle in crossing the rivers.

The death of the army master, Samaniego, at Chiametla.

Return of Melchior Diaz and Juan de Saldivar from Chichilticalli.

March 3 Beginning of litigation in Spain over the right to explore and conquer the Cibola country.

March 28 Reception to the army at Culiacan, on Easter day.

April The army is entertained by the citizens of Culiacan.

Mendoza receives the report of Melchior Diaz' exploration, perhaps at Jacona.

Coronado writes to Mendoza, giving an account of what has already happened, and of the arrangements which he has made for the rest of the journey. This letter has been lost.

April 17 Mendoza writes to the Emperor Charles V.

April 22 Coronado departs from Culiacan with about seventy-five horsemen and a few footmen.

April Coronado passes through Petatlan, Cinaloa, Los Cedros, May Yaquemi, and other places mentioned by Jaramillo.

May 9 Alarcon sails from Acapulco to cooperate with Coronado.

The army starts from Culiacan and marches toward the
Corazones or Hearts valley.

May 26 Coronado leaves the valley of Corazones. He proceeds to Chidehilticalli, passing Senora or Sonora and Ispa, and thence crosses the Arizona wilderness, fording many rivers.

The army builds the town of San Hieronimo in Corazones valley.

)	Α	9
)	4	·O

WINSHIP]	ITINERARY, 1540-1541 343			
July 7	Coronado reaches Cibola and captures the first city, the pueblo of Hawikuh, which he calls Granada.			
July 11	The Indians retire to their stronghold on Thunder mountain.			
July 15	Pedro de Tovar goes to Tusayan or Moki, returning within thirty days.			
July 19	Coronado goes to Thunder mountain and returns the same day.			
Aug. 3	Coronado writes to Mendoza. He sends Juan Gallego to Mexico, and Melchior Diaz to Corazones with orders for the army. Friar Marcos accompanies them.			
Aug. 25(?)	Lopez de Cardenas starts to find the canyons of Colorado river, and is gone about eighty days.			
Aug. 26	Alarcon enters the mouth of Colorado river.			
Aug. 29	Hernando de Alvarado goes eastward to Tiguex, on the Rio Grande, and to the buffalo plains.			
	Pedro de Alvarado arrives in New Spain.			
Sept. 7	Hernando de Alvarado reaches Tiguex.			
•	Diaz and Gallego reach Corazones about the middle of September, and the army starts for Cibola.			
	Coronado visits Tutahaco.			
September to January	The army reaches Cibola, and goes thence to Tiguex for its winter quarters. The natives in the Rio Grande pueblos revolt and are subjugated. The Turk tells the Spaniards about Quivira.			
October	Diaz starts from Corazones before the end of September, with twenty-five men, and explores the country along the Gulf of California, going beyond Colorado river. Diego de Alcaraz is left in command of the town of San			
N 7	Hieronimo.			
Nov. 29	Mendoza and Pedro de Alvarado sign an agreement in regard to common explorations and conquests.			
15 4 1				
Jan. 8	Diaz dies on the return from the mouth of the Colorado, and his companions return to Corazones valley.			
March	Alcaraz, during the spring, moves the village of San Hieronimo from Corazones valley to the valley of Suya river.			
April 20	Beginning of the Mixton war in New Galicia. Coronado writes a letter to the King from Tiguex, which has			

been lost. Tovar and perhaps Gallego return to Mexico Coronado starts with all his force from Tignex to cross the April 23 buffalo plains to Quivira. The army is divided somewhere on the great plains, perhaps May on Canadian river. The main body returns to Tiguex, arriving there by the middle or last of June.

De Soto crosses the Mississippi.

June Coronado, with thirty horsemen, rides north to Quivira, where he arrives forty-two (?) days later.

June 24 Pedro de Alvarado is killed at Nochistlan, in New Galicia.

August Coronado spends about twenty-five days in the country of Quivira, leaving "the middle or last of August."

Sept. 28 The Indians in New Galicia attack the town of Guadalajara, but are repulsed.

Oct. 2 Coronado returns from Quivira to Tiguex and writes a letter to the King.

November Cardenas starts to return to Mexico with some other invalids from the army. He finds the village of Suya in ruins and hastily returns to Tiguex.

December Coronado falls from his horse and is seriously injured.

The Mixton peñol is surrendered by the revolted Indians during holiday week.

1542

Coronado and his soldiers determine to return to New Spain. They start in the spring, and reach Mexico probably late in the autumn. The general makes his report to the viceroy, who receives him coldly. Coronado not long after resigns his position as governor of New Galicia and retires to his estates.

April 17 De Soto reaches the mouth of Red river, where he dies, May 21.

June 27 Cabrillo starts on his voyage up the California coast. He dies in January, 1543, and the vessels return to New Spain by April, 1544.

Nov. I Villalobos starts across the Pacific. His fleet meets with many misfortunes and losses. The survivors, five years or more later, return to Spain.

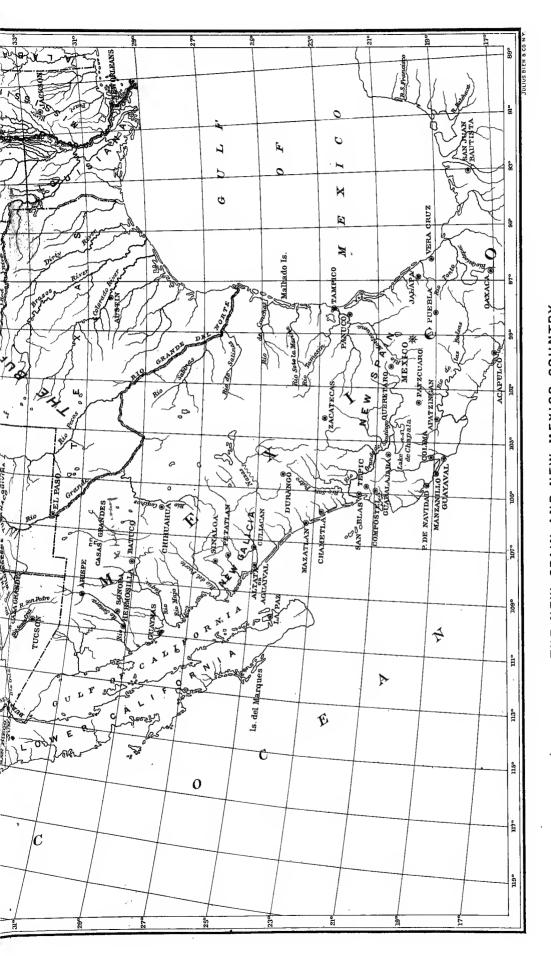
Nov. 25 Friar Juan de la Cruz is killed at Tiguex, where he remained when the army departed for New Spain. Friar Luis also remained in the new country, at Cicuye, and Friar Juan de Padilla, at Quivira, where he is killed. The companions of Friar Juan de Padilla make their way back to Mexico, arriving before 1552.

1544

Nov. 30 Promulgation of the New Laws for the Indies. Sebastian Cabot publishes his map of the New World.

1547

Mendoza, before he leaves New Spain to become viceroy of Peru, answers the charges preferred against him by the officials appointed to investigate his administration.



THE NEW SPAIN AND NEW MEXICO COUNTRY.

HISTORICAL INTRODUCTION

THE CAUSES OF THE CORONADO EXPEDITION, 1528-1539
ALVAR NUÑEZ CABEZA DE VACA

The American Indians are always on the move. Tribes shift the location of their homes from season to season and from year to year, while individuals wander at will, hunting, trading or gossiping. This is very largely true today, and when the Europeans first came in contact with the American aborigines, it was a characteristic feature of Indian life. The Shawnees, for example, have drifted from Georgia to the great lakes, and part of the way back, during the period since their peregrinations can first be traced. Traders from tribe to tribe, in the days when European commercial ideas were unknown in North America, carried bits of copper dug from the mines in which the aboriginal implements are still found, on the shores of Lake Superior, to the Atlantic coast on the one side and to the Rocky mountains on the other. The Indian gossips of central Mexico, in 1535, described to the Spaniards the villages of New Mexico and Arizona, with their manystoried houses of stone and adobe. The Spanish colonists were always eager to learn about unexplored regions lying outside the limits of the white settlements, and their Indian neighbors and servants in the valley of Mexico told them many tales of the people who lived beyond the mountains which hemmed in New Spain on the north. One of these stories may be found in another part of this memoir, where it is preserved in the narrative of Pedro Castañeda, the historian of the Coronado expedition. Castañeda's hearsay report of the Indian story, which was related by an adventurous trader who had penetrated the country far to the north, compares not unfavorably with the somewhat similar stories which Marco Polo told to entertain his Venetian friends. 1 But whatever may have been known before, the information which led to the expedition of Friar Marcos de Niza and to that of Francisco Vazquez Coronado was brought to New Spain late in the spring of 1536 by Alvar Nuñez Cabeza de Vaca.

In 1520, before Cortes, the conqueror of Motecuhzoma, had made his peace with the Emperor Charles V and with the authorities at Cuba, Panfilo de Narvaez was dispatched to the Mexican mainland, at the

^{&#}x27;The Indian's story is in the first chapter of Castañeda's Narrative. Some additional information is given in Bandelier's Contributions to the History of the Southwest, the first chapter of which is entitled "Sketch of the knowledge which the Spaniards io Mexico possessed of the countries north of the province of New Galicia previous to the return of Cabeza de Vaca." For bibliographic references to this and other works referred to throughout this memoir, see the list at the end of the paper.

head of a considerable force. He was sent to subdue and supersede the conqueror of Mexico, but when they met, Cortes quickly proved that he was a better general than his opponent, and a skillful politician as well. Narvaez was deserted by his soldiers and became a prisoner in the City of Mexico, where he was detained during the two years which followed. Cortes was at the height of his power, and Narvaez must have felt a longing to rival the successes of the conqueror, who had won the wealth of the Mexican empire. After Cortes resumed his dutiful obedience to the Spanish crown, friends at home obtained a royal order which effected the release of Narvaez, who returned to Spain at the earliest opportunity. Almost as soon as he had established himself anew in the favor of the court, he petitioned the King for a license which should permit him to conduct explorations in the New World. After some delay, the desired patent was granted. authorized Narvaez to explore, conquer, and colonize the country between Florida and the Rio de Palmas, a grant comprising all that portion of North America bordering on the Gulf of Mexico, which is now included within the limits of the United States. Preparations were at once begun for the complete organization of an expedition suitable to the extent of this territory and to the power and dignity of its governor.

On June 17, 1527, Narvaez, governor of Florida, Rio de Palmas and Espiritu Santo—the Rio Grande and the Mississippi on our modern maps—sailed from Spain. He went first to Cuba, where he refitted his fleet and replaced one vessel which had been lost in a hurricane during the voyage. When everything was ready to start for the unexplored mainland, he ordered the pilots to conduct his fleet to the western limits of his jurisdiction—our Texas. They landed him, April 15, 1528, on the coast of the present Florida, at a bay which the Spaniards called Bahia de la Cruz, and which the map of Sebastian Cabot enables us to identify with Apalache bay. The pilots knew that a storm had driven them out of their course toward the east, but they could not calculate on the strong current of the gulf stream. They assured the commander that he was not far from the Rio de Palmas, the desired destination, and so he landed his force of 50 horses and 300 men-just half the number of the soldiers, mechanics, laborers, and priests who had started with him from Spain ten months before. He sent one of his vessels back to Cuba for recruits, and ordered the remaining three to sail along the coast toward the west and to wait for the army at the fine harbor of Panuco, which was reported to be near the mouth of Palmas river. fate of these vessels is not known.

Narvaez, having completed these arrangements, made ready to lead his army overland to Panuco. The march began April 19. For a while, the Spaniards took a northerly direction, and then they turned toward the west. Progress was slow, for the men knew nothing of the country, and the forests and morasses presented many difficulties to the soldiers unused to woodcraft. Little help could be procured from the Indians, who soon became openly hostile wherever the Spaniards encountered them. Food grew scarce, and no persuasion could induce the natives to reveal hidden stores of corn, or of gold. On May 15, tired and discouraged, the Spaniards reached a large river with a strong current flowing toward the south. They rested here, while Cabeza de Vaca, the royal treasurer accompanying the expedition, took a small party of soldiers and followed the banks of the river down to the sea. The fleet was not waiting for them at the mouth of this stream, nor could anything be learned of the fine harbor for which they were searching. Disappointed anew by the report which Cabeza de Vaca made on his return to the main camp, the Spanish soldiers crossed the river and continued their march toward the west. They plodded on and on, and after awhile turned southward, to follow down the course of another large river which blocked their westward march. On the last day of July they reached a bay of considerable size, at the mouth of the river. They named this Bahia de los Cavallos, perhaps, as has been surmised, because it was here that they killed the last of their horses for food. The Spaniards, long before this, had become thoroughly disheartened. Neither food nor gold could be found. The capital cities, toward which the Indian captives had directed the wandering strangers, when reached, were mere groups of huts, situated in some cases on mounds of earth. Not a sign of anything which would reward their search, and hardly a thing to eat, had been discovered during the months of toilsome marching. The Spaniards determined to leave the country. They constructed forges in their camp near the seashore, and hammered their spurs, stirrups, and other iron implements of warfare into nails and saws and axes, with which to build the boats necessary for their escape from the country. Ropes were made of the tails and manes of the horses, whose hides, pieced out with the shirts of the men, were fashioned into sails. By September 22, five boats were ready, each large enough to hold between 45 and 50 men. In these the soldiers embarked. Scarcely a man among them knew anything of navigation, and they certainly knew nothing about the navigation of this coast. They steered westward, keeping near the land, and stopping occasionally for fresh water. Sometimes they obtained a little food.

Toward the end of October they came to the mouth of a large river which poured forth so strong a current that it drove the boats out to sea. Two, those which contained Narvaez and the friars, were lost. The men in the other three boats were driven ashore by a storm, somewhere on the coast of western Louisiana or eastern Texas.¹ This was

The most important source of information regarding the expedition of Narvaez is the Relation written by Caheza de Vaca. This is best conculted in Buckingham Smith's translation. Mr Smith includes in his volume everything which he could find to supplement the main narration. The best study of the route followed by the survivors of the expedition, after they landed in Texas, is that of Bandelier in the second chapter of his Contributions to the History of the Southwest. In this essay Bandelier has brought together all the documentary evidence, and he writes with the knowledge obtained by traveling through the different portions of the country which Caheza de Vaca must have

in the winter of 1528–29. Toward the end of April, 1536, Cabeza de Vaca, Alonso del Castillo Maldonado, Andres Dorantes, and a negro named Estevan, met some Spanish slave catchers near the Rio de Petatlan, in Sinaloa, west of the mountains which border the Gulf of California. These four men, with a single exception, were the only survivors of the three hundred who had entered the continent with Narvaez eight years before.

Cabeza de Vaca and his companions stayed in Mexico for several months, as the guests of the viceroy, Don Antonio de Mendoza. At first, it was probably the intention of the three Spaniards to return to Spain, in order to claim the due reward for their manifold sufferings. Mendoza says, in a letter dated December 10, 1537,² that he purchased the negro Estevan from Dorantes, so that there might be someone left in New Spain who could guide an expedition back into the countries about which the wanderers had heard. An earlier letter from the viceroy, dated February 11, 1537, commends Cabeza de Vaca and Francisco Dorantes—he must have meant Andres, and perhaps wrote it so in his original manuscript—as deserving the favor of the Empress. Maldonado is not mentioned in this letter, and no trace of him has been found after the arrival of the four survivors in Mexico. All that we know about him is that his home was in Salamanca.³

Cabeza de Vaca and Dorantes started from Vera Cruz for Spain in October, 1536, but their vessel was stranded before it got out of the harbor. This accident obliged them to postpone their departure until the following spring, when Cabeza de Vaca returned home alone. He told the story of his wanderings to the court and the King, and was rewarded, by 1540, with an appointment as adelantado, giving him the command over the recently occupied regions about the Rio de la Plata. The position was one for which he was unfitted, and his subordinates

traversed. Dr J. G. Shea, in his chapter in the Narrative and Critical History of America, vol. ii, p. 286, disagrees in some points with Mr Bandelier's interpretation of the route of Cabeza de Vaca west of Texas, and also with Mr Smith's identifications of the different points in the march of the main army before it embarked from the Bahia de los Cavallos. Other interesting conjectures are given in H. H. Bancroft's North Mexican States, vol. i, p. 63, and map at p. 67.

Buckingham Smith collected in his Letter of Hernando de Soto, pp. 57-61, and in his Narrative of the Career of Hernando de Soto (see index), all that is known in regard to Ortiz, one of the soldiers of Narvaez, who was found among the Indians by De Soto in 1540.

'Mendoza to Charles V, 10 Diciembre, 1537. Cabeza de Vaca y Dorantes, despues de haber llegada aquí, determinaron de irac en España, y viendo que si V. M. era servido de enviar aquella tierra alguna gente para eaber de cierto lo que era no quedaba persona que pudiesc ir con ella ni dar ninguna razon, compré à Dorantes para este ofecto un negro que vino de allà y se halló con ellos en todo, que se llama Estéban, por ser persona de razon. Despues sucedió, como el navio en que Dorantes iba se volvió al puerto, y sabido esto, yo le escribi à la Vera-Cruz, rogándole que vinicse aquí; y como llegó à esta ciudad, yo le bablé diciéndole que hubiese por bien de volver à esta tierra con algunos religiosos y gente de caballo, que yo le daria à oalalla, y saber de cierto lo que en ella babia. Y cl vista mi voluntad, y el servicio que yo le pues delantre que hacia con ello à Dios y à V. M., me respondió que holgaba dello, y así ostoy determinado de envialle allà con la gente de caballo y religiosos que digo. Pienso que ha de redundar dello grau servicio à Dios y à V. M.—From the text printed in Pacheco y Cardenas, Docs. de Indias, ii, 206.

³Some recent writers have been misled by a chance comma inserted by the copyist or printer in one of the old narratives, which divides the name of Maldonado—Alonso del Caetillo. Maldonado—making it appear as if there were five instead of four survivors of the Narvaez expedition who made their way to Mexico.

THE ULPIUS GLOBE OF 1542

sent him back to Spain. The complaints against him were investigated by the Council for the Indies, but the judgment, if any was given, has never been published. He certainly was not punished, and soon settled down in Seville, where he was still living, apparently, twenty years later.¹

While Dorantes was stopping at Vera Cruz during the winter of 1536-37, he received a letter from Mendoza, asking him to return to the City of Mexico. After several interviews, the viceroy induced Dorantes to remain in New Spain, agreeing to provide him with a party of horsemen and friars, in order to explore more thoroughly the country through which he had wandered. Mendoza explains the details of his plans in the letter written in December, 1537, and declares that he expected many advantages would be derived from this expedition which would redound to the glory of God and to the profit of His Majesty the The viceroy was prepared to expend a large sum—3,500 or 4,000 pesos-to insure a successful undertaking, but he promised to raise the whole amount, without taking a single maravedi from the royal treasury, by means of a more careful collection of dues, and especially by enforcing the payment of overdue sums, the collection of which hitherto had been considered impossible. This reform in the collection of rents and other royal exactions and the careful attention to all the details of the fiscal administration were among the most valuable of the many services rendered by Mendoza as viceroy. The expedition under Dorautes never started, though why nothing came of all the preparations, wrote Mendoza in his next letter to the King, "I never could find out."2

The three Spaniards wrote several narratives of their experiences on the expedition of Narvaez, and of their adventurous journey from the gulf coast of Texas to the Pacific coast of Mexico.³ These travelers, who had lived a savage life for so long that they could wear no clothes, and were unable to sleep except upon the bare ground, had a strange tale to tell. The story of their eight years of wandering must have been often repeated—of their slavery, their buffalo-hunting expeditions, of the escape from their Indian masters, and their career as traders and as medicine men. These were wonderful and strange expe-

¹ Besides the general historians, we have Caheza de Vaca's own account of his career in Paraguay in his Comentarios, reprinted in Vedia, Historiadores Primitivos, vol. i. Ternaux translated this narrative into French for his Voyages, part vi.

²The Spanish text of this letter has not been seen since Ramusio nsed it in making the translation for his Viaggi, vol. iii, fol. 355, ed. 1556. There is no dato to the letter as Ramusio gives it. Ternaux-Compans translated it from Ramnsio for his Cibola volume (Voyages, vol. ix, p. 287). It is usually cited from Ternaux's title as the "Première lettre de Mendoza." I quote from the French text the portion of the letter which explains my narrative: ". . Andrès Dorantès, un de ceux qui firent partie de l'armée de Pamphilo Narvaez, vint près de moi. J'eus de fréquents entretiens avec lui; je pensai qu'il pouvait rendre un grand service à votre majesté; si je l'expédiaie avec quarante ou cinquante chevaux et tous les objets nécessaires pour découvrir ce pays. Je dépensai beaucoup d'argent pour l'expédition, mais je ne sais pas comment il se fit que l'affaire n'eut pas de enite. De tous les préparatifs que j'avais faite, il ne me resta qu'un nègre qui est venu avec Dorantès, quelques esclaves que j'avais achetés, et des Indiens, naturels de ce pays, que j'avais fait rassembler."

³Two of these are extant—the Relacion of Cabeza de Vaca and Oviedo's version of an account signed by the three Spaniards and sent to the Real Audiencia at Santo Domingo, in his Historia General de las Indias, lib. xxxv, vol. iii, p. 582, ed. 1853.

riences, but the story contained little to arouse the eager interest of the colonists in New Spain, whose minds had been stirred by the accounts which came from Pern telling of the untold wealth of the Incas. A few things, however, had been seen and heard by the wanderers which suggested the possibility of lands worth conquering. copper hawks-bell, thick and large, figured with a face," had been given to Cabeza de Vaca, soon after he started on his journey toward Mexico. The natives who gave this to him said that they had received it from other Indians, "who had brought it from the north, where there was much copper, which was highly esteemed." After the travelers had crossed the Rio Grande, they showed this bell to some other Indians, who said that "there were many plates of this same metal buried in the ground in the place whence it had come, and that it was a thing which they esteemed highly, and that there were fixed habitations where it came from."1 This was all the treasure which Cabeza de Vaca could say that he had seen. He had heard, however, of a better region than any he saw, for the Indians told him "that there are pearls and great riches on the coast of the South sea (the Pacific), and all the best and most opulent countries are near there." We may be sure that none of this was omitted whenever he told the Spanish colonists the story of the years of his residence in Texas and of the months of his journey across northern Mexico.2

THE GOVERNORS OF NEW SPAIN, 1530-1537

Don Antonio de Mendoza, "the good viceroy," had been at the head of the government of New Spain for two years when Cabeza de Vaca arrived in Mexico. The effects of his careful and intelligent administration were already beginning to appear in the increasing prosperity of the province and the improved condition of the colonists and of their lands. The authority of the viceroy was ample and extensive, although he was limited to some extent by the audiencia, the members of which had administered the government of the province since the retirement of Cortes. The viceroy was the president of this court, which had resumed more strictly judicial functions after his arrival, and he was officially advised by his instructions from the King to consult with his fellow members on all matters of importance.

Nuño de Guzman departed for New Spain in 1528, and became the head of the first audiencia. Within a year he had made himself so deservedly unpopular that when he heard that Cortes was coming back to Mexico from Spain, with the new title of marquis and fresh grants of power from the King, he thought it best to get out of the way of his rival. Without relinquishing the title to his position in the capital

¹ See Buckingham Smith's translation of Cabeza de Vaca's Narrativo, p. 150.

²The effect of the stories told by Cabeza de Vaca, and later by Friar Marcos, is considered in a paper printed in the Proceedings of the American Historical Association at Washington, 1894, "Why Coronado went to New Mexico in 1540."

city, Guzman collected a considerable force and marched away toward the west and north, determined to win honor and security by new conquests. He explored and subdued the country for a considerable distance along the eastern shores of the Gulf of California, but he could find nothing there to rival the Mexico of Motecnhzoma. reports reached Charles V of the manner in which Guzman had been treating the Indians and the Spanish settlers, and so, March 17, 1536,1 the King appointed the Licentiate Diego Perez de la Torre to take the residencia² of Guzman. At the same time Torre was commissioned to replace Guzman as governor of New Galicia, as this northwestern province had been named. The latter had already determined to return to Spain, leaving Dou Christobal de Oñate, a model executive and administrative official, in charge of his province. Guzman almost succeeded in escaping, but his judge, who had landed at Vera Cruz by the end of 1536, met him at the viceroy's palace in Mexico city, and secured his arrest before he could depart. After his trial he was detained in Mexico until June 30, 1538, when he was enabled to leave New Spain by an order which directed him to surrender his person to the officers of the Casa de Contratacion,³ at Seville. Guzman lost no time in going to Spain, where he spent the next four years in urging his claims to a right to participate in the northern conquests.

Torre, the licentiate, had barely begun to reform the abuses of Guzman's government when he was killed in a conflict with some revolted Indian tribes. Oñate again took charge of affairs until Mendoza appointed Luis Galindo chief justice for New Galicia. This was merely a temporary appointment, however, until a new governor could be selected. The viceroy's nomination for the position was confirmed by the King, in a cedula dated April 18, 1539, which commissioned Francisco Vazquez Coronado as governor.

Cortes had been engaged, ever since his return from Spain, in fitting out expeditions which came to nothing,⁵ but by which he hoped to accomplish his schemes for completing the exploration of the South sea. His leisure was more than occupied by his efforts to outwit the agents of the viceroy and the audiencia, who had received orders from the King to investigate the extent and condition of the estates held by Cortes. In the spring of 1535, Cortes established a colony on the opposite coast of California, the supposed Island of the Marquis, at Santa

¹The best sources for these proceedings is in Mota Padilla's Historia de la Nueva Galicia (ed. Icazbalceta, pp. 104-109). A more available account in English is in H. H. Baneroft's Mexico, vol. ii, p. 457.

²An official investigation into the administration of an official who is about to be relieved of his duties.

³The best account, in English, of the Casa de Contratacion is given by Professor Bernard Moses, of Borkeley, California, in the volume of papers read before the American Historical Association at its 1894 meeting.

⁴See Fragmentos de una Historia de la Nueva Galicia, by Father Tello (Icazbalceta, Documentos de Mexico, vol. ii, p. 369).

⁵Mendoza, in the "première lettre," gives a brief sketch of the efforts which Cortes had been making, and then adds: "Il ne put donc jamais su faire la conquête; il semblait même que Dieu voulût miraculeusement l'en éloigner." Ternaux, Cibola volume, p. 287.

Cruz,¹ near the modern La Paz. Storms and shipwreck, hunger and surfeiting, reduced the numbers and the enthusiasm of the men whom he had conducted thither, and when his vessels returned from the mainland with the news that Mendoza had arrived in Mexico, and bringing letters from his wife urging him to return at once, Cortes went back to Mexico. A few months later he recalled the settlers whom he had left at Santa Cruz, in accordance, it may be, with the command or advice of Mendoza.² When the stories of Cabeza de Vaca suggested the possibility of making desirable conquests toward the north, Cortes possessed a better outfit for undertaking this work than any of the others who were likely to be rivals for the privilege of exploring and occupying that region.

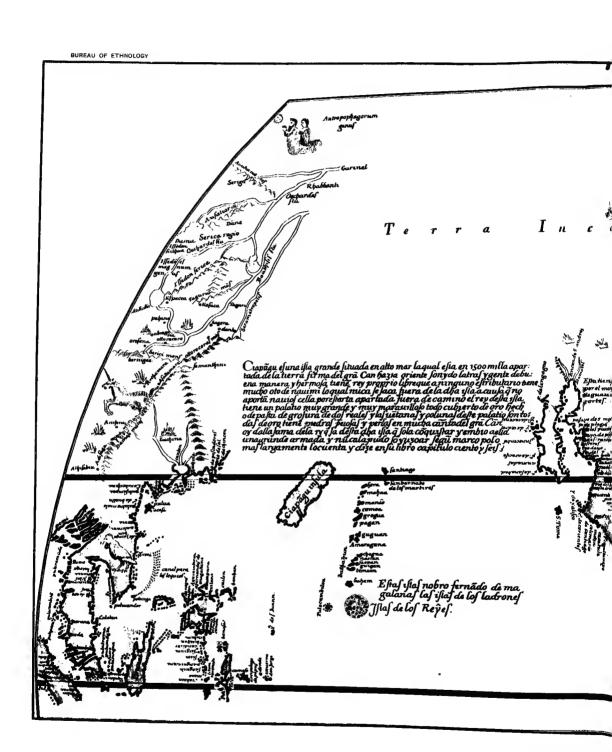
Pedro de Alvarado was the least known of these rival claimants. He had been a lieutenant of Cortes until he secured an independent command in Guatemala, Yucatan and Honduras, where he subdued the natives, but discovered nothing except that there was nowhere in these regions any store of gold or treasures. Abandoning this field, he tried to win a share in the conquests of Pizarro and Almagro. He approached Peru from the north, and conducted his army across the mountains. This march, one of the most disastrous in colonial history, so completely destroyed the efficiency of his force that the conquerors of Peru easily compelled him to sell them what was left of his expedi-They paid a considerable sum, weighed out in bars of silver which he found, after his return to Panama, to be made of lead with a silver veneering.3 Alvarado was ready to abandon the work of conquering America, and had forwarded a petition to the King, asking that he might be allowed to return to Spain, when Mendoza, or the audiencia which was controlled by the enemies of Alvarado, furthered his desires by ordering him to go to the mother country and present himself before the throne. This was in 1536. While at court Alvarado must have met Cabeza de Vaca. He changed his plans for making a voyage to the South seas, and secured from the King, whose favor he had easily regained, a commission which allowed him to build a fleet in Central America and explore the South sea-the Pacific-toward the west or the north. He returned to America early in 1539, bringing with him everything needed in the equipment of a large fleet.

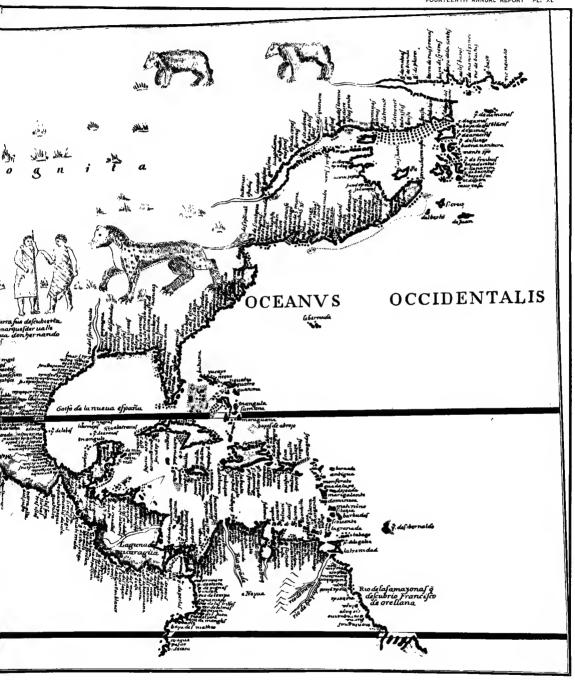
Mendoza, meanwhile, 1536-1539, had been making plans and preparations. He had not come to the New World as an adventurer, and he lacked the spirit of eager, reckless, hopeful expectation of wealth and fame, which accomplished so much for the geographical unfolding of the two Americas. Mendoza appears to have arranged his plans as carefully as if he had been about to engage in some intrigue at court. He rec-

¹ On the maps it is usually designated as S. t.

²The details of this episode are given in the relations and petitions of Cortes. H. H. Baneroft tells the story in his North Mexican States, vol. i, p. 77. The Cortes map of 1536 is reproduced, from a tracing, iu Winsor's Narrative and Critical History of America, vol. ii, p. 442.

³This is the story which Garcilaso de la Vega tells in his Commentales Reales, pt. II, lib. ii.





'S MAP OF 1544

ognized his rivals and their strength. Nuño de Guzman was in disgrace and awaiting a trial, but he was at the court, where he could urge his claims persistently in person. Cortes was active, but he was where Mendoza could watch everything that he tried to do. He might succeed in anticipating the viceroy's plans, but his sea ventures heretofore had all been failures. So long as he kept to the water there seemed to be little danger. Mendoza's chief concern appears to have been to make sure that his rivals should have no chance of uniting their claims against him. Representing the Crown and its interests, he felt sure of everything else. The viceroy had no ambition to take the field in person as an explorer, and he selected Alvarado as the most available leader for the expedition which he had in mind, probably about the time that the latter came back to the New World. He wrote to Alvarado, suggesting an arrangement between them, and after due consideration on both sides, terms and conditions mutually satisfactory were agreed on. Mendoza succeeded in uniting Alvarado to his interests, and engaged that he should conduct an expedition into the country north of Mexico. This arrangement was completed, apparently, before the return of Friar Marcos from his reconnoissance, which added so largely to the probabilities of success.

THE RECONNOISSANCE OF FRIAR MARCOS DE NIZA

Mendoza did not confine himself to diplomatic measures for bringing about the exploration and conquest which he had in mind. In his undated "première lettre" the viceroy wrote that he was prepared to send Dorantes with forty or fifty horses and everything needed for an expedition into the interior; but nothing was done.

About this time, 1537-38, Friar Juan de la Asuncion seems to have visited the inland tribes north of the Spanish settlements. Mr Bandelier has presented all the evidence obtainable regarding the labors of this friar. The most probable interpretation of the statements which refer to his wanderings is that Friar Juan went alone and without official assistance, and that he may have traveled as far north as the river Gila. The details of his journey are hopelessly confused. It is more than probable that there were a number of friars at work among the outlying Indian tribes, and there is no reason why one or more of them may not have wandered north for a considerable distance. During the same year the viceroy made an attempt, possibly in person, to penetrate into the country of Topira or Topia, in northwestern Durango,2 but the mountains and the absence of provisions forced the party to return. It may be that this fruitless expedition was the same as that in which, according to Castañeda, Coronado took part, while Friar Marcos was on his way to Cibola. It is not unlikely, also,

¹Contributions to the History of the Southwest, pp. 79-103.

²This region is identified by Bandelier in his Contributions, p. 104, note. The letter from which the details are obtained, written to accompany the report of Friar Marcos when this was transmitted to the King, is in Ramusio, and also in Ternaux, Cibola volume, p. 285.

¹⁴ ETH-23

that Friar Marcos may have made a preliminary trip toward the north, during the same year, although this is hardly more than a guess to explain statements, made by the old chroniclers, which we can not understand.

As yet nothing had been found to verify the reports brought by Cabeza de Vaca, which, by themselves, were hardly sufficient to justify the equipment of an expedition on a large scale. But Mendoza was bent on discovering what lay beyond the northern mountains. He still had the negro Estevan, whom he had purchased of Dorantes, besides a number of Indians who had followed Cabeza de Vaca to Mexico and had been trained there to serve as interpreters. The experience which the negro had gained during the years he lived among the savages made him invaluable as a guide. He was used to dealing with the Indians, knew something of their languages, and was practiced in the all important sign manual.

Friar Marcos de Niza was selected as the leader of the little party which was to find out what the viceroy wanted to know. Aside from his reconnoitering trip to Cibola, very little is known about this friar. Born in Nice, then a part of Savoy, he was called by his contemporaries a Frenchman. He had been with Pizarro in Peru, and had witnessed the death of Atahualpa. Returning to Central America, very likely with Pedro de Alvarado, he had walked from there barefooted, as was his custom, up to Mexico. He seems to have been somewhere in the northwestern provinces of New Spain, when Cabeza de Vaca appeared there after his wanderings. A member of the Franciscan brotherhood, he had already attained to some standing in the order, for he signs his report or personal narration of his explorations, as vicecommissary of the Franciscans. The father provincial of the order, Friar Antonio de Ciudad-Rodrigo, on August 26, 1539, certified to the high esteem in which Friar Marcos was held, and stated that he was skilled in cosmography and in the arts of the sea, as well as in theology.

This choice of a leader was beyond question an excellent one, and Mendoza had every reason to feel confidence in the success of his undertaking. The viceroy drew up a set of instructions for Friar Marcos, which directed that the Indians whom he met on the way should receive the best of treatment, and provided for the scientific observations which all Spanish explorers were expected to record. Letters were to be left wherever it seemed advisable, in order to communicate with a possible sea expedition, and information of the progress of the party was to be sent back to the viceroy at convenient intervals. These instructions are a model of careful and explicit directions, and show the characteristic interest taken by Mendoza in the details of everything with which he was concerned. They supply to some extent,

¹This certification, with the report of Friar Marcos and other documents relating to him, is printed in the Pacheco y Cardenas Coleccion, vol. iii, pp. 325–351.

also, the loss of the similar instructions which Coronado must have received when he started on his journey in the following February.¹

Friar Marcos, accompanied by a lay brother, Friar Onorato, according to Mendoza's "première lettre." left Culiacan on March 7, 1539. Coronado, now acting as governor of New Galicia, had escorted them as far as this town and had assured a quiet journey for a part of the way beyond by sending in advance six Indians, natives of this region, who had been "kept at Mexico to become proficient in the Spanish language and attached to the ways of the Christians."2 The friars proceeded to Petatlan, where Friar Onorato fell sick, so that it was necessary to leave him behind. During the rest of the journey, Friar Marcos was the only white man in the party, which consisted of the negro Estevan, the Indian interpreters, and a large body of natives who followed him from the different villages near which he passed. The friar continued his journey to. "Vacapa," which Mr Bandelier identifies with the Eudeve settlement of Matapa in central Sonora, where he arrived two days before Passion Sunday, which in 1539 fell on March 23.3 At this place he waited until April 6, in order to send to the seacoast and summon some Indians, from whom he hoped to secure further information about the pearl islands of which Cabeza de Vaca had heard.

The negro Estevan had been ordered by the viceroy to obey Friar Marcos in everything, under pain of serious punishment. While the friar was waiting at Vacapa, he sent the negro toward the north, instructing him to proceed 50 or 60 leagues and see if he could find anything which might help them in their search. If he found any signs of a rich and populous country, it was agreed that he was not to advance farther, but should return to meet the friar, or else wait where he heard the good news, sending some Indian messengers back to the friar, with a white cross the size of the palm of his hand. If the news was very promising, the cross was to be twice this size, and if the country about which he heard promised to be larger and better than New Spain, a cross still larger than this was to be sent back. Castañeda preserves a story that Estevan was sent ahead, not only to explore and pacify the country, but also because he did not get on well with his superior, who objected to his eagerness in collecting the turquoises and other things which the natives prized and to the moral effect of his relations with the women who followed him from the tribes which they met on their way. Friar Marcos says nothing about this in his narrative, but he had different and much more important ends to accomplish by his report, compared with those of Castañeda, who may easily have gathered the gossip from some native.

¹The instructions given to Friar Marcos have been translated by Bandelier in his Contributione, p.109. The best account of Friar Marcos and his explorations is given in that volume.

²Herrera, Historia General, dec. vi, lib. vii, cap. vii.

³Bandelier, in bis Contributions, p. 122, says this was "about the middle of April," but his chronology at this point must be at fault.

Estevan started on Passion Sunday, after dinner. Four days later messengers sent by him brought to the friar "a very large cross, as tall as a man." One of the Indians who had given the negro his information accompanied the messengers. This man said and affirmed, as the friar carefully recorded, "that there are seven very large cities in the first province, all under one lord, with large houses of stone and lime; the smallest one-story high, with a flat roof above, and others two and three stories high, and the house of the lord four stories high. They are all united under his rule. And on the portals of the principal houses there are many designs of turquoise stones, of which he says they have a great abundance. And the people in these cities are very well clothed. . . . Concerning other provinces farther on, he said that each one of them amounted to much more than these seven cities." All this which the Indian told Friar Marcos was true: and, what is more, the Spanish friar seems to have correctly understood what the Indian meant, except that the Indian idea of several villages having a common allied form of government was interpreted as meaning the rule of a single lord, who lived in what was to the Indians the chief, because the most populous, village. These villages of stone and lime-or rather of stone and rolls or balls of adobe laid in mud mortar and sometimes whitened with a wash of gypsum1-were very large and wondrous affairs when compared with the huts and shelters of the Seri and some of the Piman Indians of Sonora.2 The priest can hardly be blamed for translating a house entrance into a doorway instead of picturing it as a bulkhead or as the hatchway of a ship. The Spaniards-those who had seen service in the Indies-had outgrown their earlier custom of reading into the Indian stories the ideas of government and of civilization to which they were accustomed in Europe. But Friar Marcos was at a disadvantage hardly less than that of the companions of Cortes. when they first heard of Moctecuhzoma, because his experience with the wealth of the New World had been in the realm of the Incas. He interpreted what he did not understand, of necessity, by what he had seen in Peru.

The story of this Indian did not convince the friar that what he heard about the grandeur of these seven cities was all true, and he decided not to believe anything until he had seen it for himself, or had at least received additional proof. The friar did not start immediately for the seven cities, as the negro had advised him to do, but waited until he could see the Indians who had been summoned from the seacoast. These told him about pearls, which were found near their homes. Some "painted" Indians, living to the eastward, having their faces, chests, and arms tattooed or decorated with pigments, who were perhaps the Pima or Sobaipuri Indians, also visited him while he was staying at Vacapa and gave him an extended account of the seven cities, very similar to that of the Indian sent by Estevan.

See F. W. Hodge, "Aboriginal Use of Adobes," The Archæologiet, Columbus, Ohio, August, 1895.
 These are described in the Castañeda narrative.

MAP OF THE WORLD BY PTOLEMY, 1548

Friar Marcos started on the second day following Pascua Florida, or Easter, which came on April 6, 1539. He expected to find Estevan waiting at the village where he had first heard about the cities. A second cross, as big as the first, had been received from the negro, and the messengers who brought this gave a fuller and much more specific account of the cities, agreeing in every respect with what had previously been related. When the friar reached the village where the negro had obtained the first information about the cities, he secured many new details. He was told that it was thirty days' journey from this village to the city of Cibola, which was the first of the seven. Not one person alone, but many, described the houses very particularly and showed him the way in which they were built, just as the messengers had done. Besides these seven cities, he learned that there were other kingdoms, called Marata, Acus, and Totonteac. The linguistic students, and especially Mr Frank Hamilton Cushing, have identified the first of these with Matyata or Makyata, a cluster of pueblos about the salt lakes southeast of Zuñi, which were in ruins when Alvarado saw them in 1540, although they appeared to have been despoiled not very long before. Acus is the Acoma pueblo and Totonteac was in all. probability the province of Tusayan, northwestward from Zuñi. friar asked these people why they went so far away from their homes, and was told that they went to get turquoises and cow skins, besides other valuable things, of all of which he saw a considerable store in the village.

Friar Marcos tried to find out how these Indians bartered for the things they brought from the northern country, but all he could understand was that "with the sweat and service of their persons they went to the first city, which is called Cibola, and that they labored there by digging the earth and other services, and that for what they did they received turquoises and the skins of cows, such as those people had." We now know, whatever Friar Marcos may have thought, that they doubtless obtained their turquoises by digging them out of the rocky ground in which they are still found in New Mexico, and this may easily have seemed to them perspiring labor. It is not clear just how they obtained the buffalo skins, although it was doubtless by barter. The friar noticed fine turquoises suspended in the ears and noses of many of the people whom he saw,1 and he was again informed that the principal doorways of Cibola were ceremonially ornamented with designs made of these stones. Mr Cushing has since learned, through tradition, that this was their custom. The dress of these people of Cibola, including the belts of turquoises about the waist, as it was described to the friar, seemed to him to resemble that of the Bohemians, or gypsies. The cow skins, some of which were given to him. were tanned and finished so well that he thought it was evident that they had been prepared by men who were skilled in this work.

¹In lieu of turquoises the Pima and Maricopa today frequently wear small beaded ringe pendent from the ears and coptum.

At this point in his narrative Friar Marcos first uses the word pueblo, village, in referring to the seven cities, a point which would be of some interest if only we could be sure that the report was written from notes made as he went along. He certainly implies that he kept some such record when he speaks of taking down the statements of the Indian who first told him about the seven cities. It looks as if the additional details which he was obtaining gradually dimmed his vision of cities comparable to those into which he had seen Pizarro gather the golden ransom of Atahualpa.

Friar Marcos had not heard from Estevan since leaving Vacapa, but the natives told him that the negro was advancing toward Cibola, and that he had been gone four or five days. The friar started at once to follow the negro, who had proceeded up Sonora valley, as Mr Bandelier traces the route. Estevan had planted several large crosses along the way, and soon began to send messengers to the friar, urging the latter to hasten, and promising to wait for him at the edge of the wilderness which lay between them and the country of Cibola. followed as fast as he could, although constantly hindered by the natives, who were always ready to verify the stories he had already heard concerning Cibola. They pressed him to accept their offers of turquoises and of cow skins in spite of his persistent refusals. At one village, the lord of the place and his two brothers greeted the friar, having collars of turquoises about their necks, while the rest of the people were all encaconados, as they called it, with turquoises, which hung from their ears and noses. Here they supplied their visitor with deer, rabbits, and quail, besides a great abundance of corn and piñon seed. They also continued to offer him turquoises, skins, fine gourds, and other things which they valued. The Sobaipuri Indians, who were a branch of the Papago, among whom the friar was now traveling, according to Bandelier, seemed to be as well acquainted with Cibola as the natives of New Spain were with Mexico, or those of Peru with Cuzco. They had visited the place many times, and whatever they possessed which was made with any skill or neatness had been brought. so they told him, from that country.

Soon after he encountered these people, the friar met a native of Cibola. He was a well-favored man, rather old, and appeared to be much more intelligent than the natives of this valley or those of any of the districts through which the friar had passed in the course of his march. This man reported that the lord of Cibola lived and had his seat of government in one of the seven cities called Ahacus, and that he appointed men in the other cities who ruled for him. Ahacus is readily identified with Hawikuh, one of the present ruins near K'iap-kwainakwin, or Ojo Caliente, about 15 miles southwest of Zuñi. On questioning this man closely, the friar learned that Cibola—by which, as Bandelier and Cushing maintain, the Indian meant the whole range occupied by the Zuñi people—was a large city, in which a great many

people dwelt and which had streets and open squares or plazas. In some parts of it there were very large houses, which were ten stories high, and the leading men met together in these on certain days of the year. Possibly this is one of the rare references in the accounts of these early visits to Zuũi, to the ceremonials of the Pueblo Indians, which have been studied and described with so much care by later visitors, notably by Mrs M. C. Stevenson and by Dr J. Walter Fewkes of the Hemenway Southwestern Archeological Expedition.

This native of Cibola verified all the reports which the friar had already heard. Marata, he said, had been greatly reduced by the lord of Cibola during recent wars. Totonteac was a much larger and richer place, while Acus was an independent kingdom and province. The strange thing about all these reports is not that they are true, and that we can identify them by what is now known concerning these Indians, but the hard thing to understand is how the Spanish friar could have comprehended so well what the natives must have tried to tell him. When one considers the difficulties of language, with all its technicalities, and of radically different conceptions of every phase of life and of thought, the result must be an increased confidence in the common sense and the inherent intelligence of mankind.

On his way up this valley of Sonora, Friar Marcos heard that the seacoast turned toward the west. Realizing the importance of this point, he says that he "went in search of it and saw clearly that it turns to the west in 35 degrees." He was at the time between 31 and 311 degrees north, just opposite the head of the Gulf of California. If Bandelier's identification of the friar's route is accepted—and it has a great deal more in its favor than any other that can be proposed with any due regard to the topography of the country-Friar Marcos was then near the head of San Pedro valley, distant 200 miles in a direct line from the coast, across a rough and barren country. Although the Franciscan superior testified to Marcos' proficiency in the arts of the sea, the friar's calculation was 31 degrees out of the way, at a latitude where the usual error in the contemporary accounts of expeditions is on the average a degree and a half. The direction of the coast line does change almost due west of where the friar then was, and he may have gone to some point among the mountains from which he could satisfy himself that the report of the Indians was reliable. There is a week or ten days, during this part of the journey, for which his narrative gives no specific reckoning. He traveled rather slowly at times, making frequent stops, so that the side trip is not necessary to fill this gap. The point is a curious one; but, in the absence of any details, it is hardly likely that the friar did more than secure from other Indians stories confirming what he had already been told.

Friar Marcos soon reached the borders of the wilderness—the country in and about the present White Mountain Apache reservation in Arizona. He entered this region on May 9, and twelve days later a young man

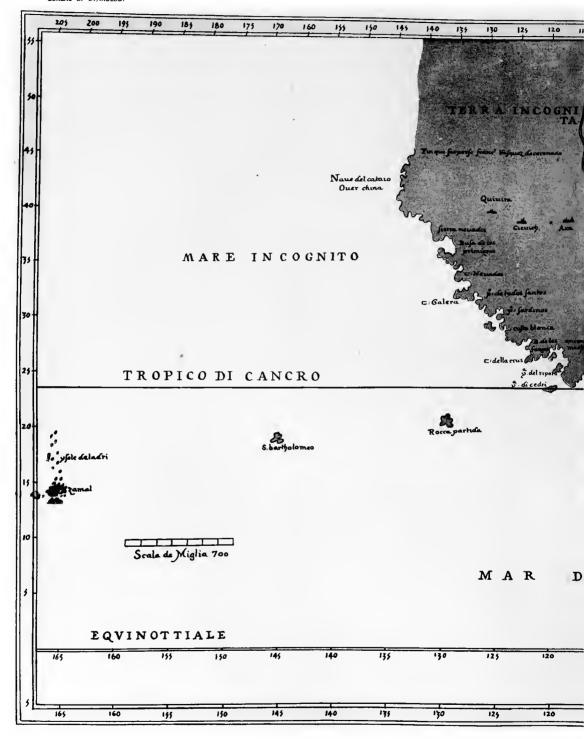
who had been with Estevan, the son of one of the Indian chiefs accompanying the friar, met him and told the story of the negro's death. Estevan had hastened to reach Cibola before the friar, and just prior to arriving at the first city he had sent a notice of his approach to the chief of the place. As evidence of his position or authority, he sent a gourd, to which were attached a few strings of rattles and two plumes, one of which was white and the other red.

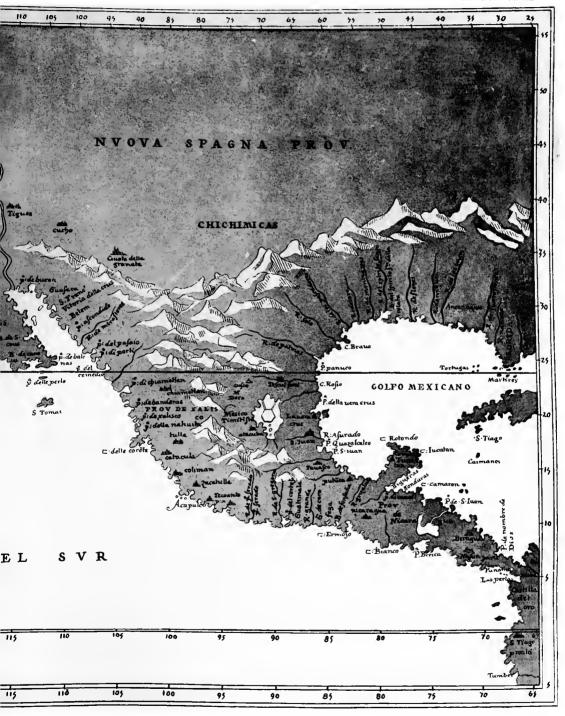
While Cabeza de Vaca and his companions were traveling through Texas, the natives had flocked to see these strange white men and soon began to worship them, pressing about them for even a touch of their garments, from which the Indians trusted to receive some healing power. While taking advantage of the prestige which was thus obtained, Cabeza de Vaca says that he secured some gourds or rattles, which were greatly reverenced among these Indians and which never failed to produce a most respectful behavior whenever they were exhibited. was also among these southern plains Indians that Cabeza de Vaca heard of the permanent settlements toward the north. Castañeda says that some of these plains Indians came each year to Cibola to pass the winter under the shelter of the adobe villages, but that they were distrusted and feared so much that they were not admitted into the villages unless unarmed, and under no conditions were they allowed to spend the night within the flat-roof houses. The connection between these Indian rattles and the gourd which Estevan prized so highly can not be proven, but it is not unlikely that the negro announced his arrival to the Cibola chiefs by sending them an important part of the paraphernalia of a medicine man of a tribe with which they were at enmity.

There are several versions of the story of Estevan's death, besides the one given in Friar Marcos' narrative, which were derived from the natives of Cibola. Castañeda, who lived among these people for a while the next year, states that the Indians kept the negro a prisoner for three days, "questioning him," before they killed him. He adds that Estevan had demanded from the Indians treasures and women, and this agrees with the legends still current among these people.1 When Alarcon ascended Colorado river a year later, and tried to obtain news of Coronado, with whom he was endeavoring to cooperate, he heard of Estevan, who was described as a black man with a beard, wearing things that sounded, rattles, bells, and plumes, on his feet and armsthe regular outfit of a southwestern medicine man.2 Friar Marcos was told that when the messengers bearing the gourd showed it to the chief of the Cibola village, he threw it on to the ground and told the messengers that when their people reached the village they would find out what sort of men lived there, and that instead of entering the place they would all be killed. Estevan was not at all daunted when this answer was reported to him, saying that everything would be right

¹Bandelier, Contributions, pp. 154, 155.

²There is an admirable and extended account, with many illustrations, of the Apache medicine men, by Captain John G. Bourke. in the ninth report of the Bureau of Ethnology.





N, SIXTEENTH CENTURY

when he reached the village in person. He proceeded thither at once, but instead of being admitted, he was placed under guard in a house near by.1 All the turquoises and other gifts which he had received from the Indians during his journey were taken from him, and he was confined with the people who accompanied him, over night, without receiving anything to eat or drink. The next morning Estevan tried to run away, but was overtaken and killed. The fugitives who brought this news to Friar Marcos said that most of their companions also had been killed. The Iudians who had followed the friar forthwith began to mourn for three hundred of their relations and friends, who had perished, they declared, as a result of their confidence in his forerunner. This number was undoubtedly an exaggeration. Castañeda heard that the natives of Cibola kept a few lads from among those who were with the negro, "and sent back all the rest, numbering about sixty." The story of Estevan's death is reputed to have been preserved among the legends of the Indians of Zuñi. According to this tradition, the village at which the "Black Mexican" was killed was K'iakima, a village now in ruins, situated on a bluff at the southwestern angle of Thunder mountain mesa; but this is totally at variance with the historical evidence, which seems to point quite conclusively to Hawikuh, the first village encountered from the southwest, as the scene of Estevan's death.2 One of the Indian stories of Estevan's death is that their wise men took the negro out of the pueblo during the night, and "gave him a powerful kick, which sped him through the air back to the south, whence he came!"

The killing of Estevan made it impossible for Friar Marcos, alone and unprepared for fighting, to enter the Cibola region. The first reports of the disaster, as is usually the custom, told of the death of all who accompanied the negro, and in consequence there was much wailing among the Indians who had followed the friar. They threatened to desert him, but he pacified them by opening his bundles and distributing the trinkets brought from Mexico. While they were enjoying these, he withdrew a couple of stone-throws for an hour and a half to pray. Meanwhile, the Indians began again to think of their lost friends, and decided to kill the friar, as the indirect cause of the catastrophe. But when he returned from his devotions, reinvigorated, and learned of their determination, he diverted their thoughts by producing some of the things which had been kept back from the first distribution of the contents of his packs. He expounded to them the folly of killing him, since this would do him no hurt because he was a Christian and so would go at once to his home in the sky, while other Christians would come in search of him and kill all of them, in spite of his own desires to prevent, if possible, any such revenge. "With many other words" he

¹Thie is precisely the method pursued by the Zuñis today against any Mexicane who may be found in their vicinity during the performance of an outdoor ceremonial.

²This question has been fully discussed by F. W. Hodge. See "The First Discovered City of Cibola," American Anthropologist, Washington, April, 1895.

succeeded at last in quieting them and in persuading two of the chief Indians to go with him to a point where he could obtain a view of the "city of Cibola." He proceeded to a small hill, from which he saw that it was situated on a plain on the slope of a round height. "It has a very fine appearance for a village," he writes, "the best that I have seen in these parts. The houses, as the Indians had told me, are all of stone, built in stories, and with flat roofs. Judging by what I could see from the height where I placed myself to observe it, the settlement is larger than the city of Mexico. . . . It appears to me that this land is the best and largest of all those that have been discovered."

"With far more fright than food," the friar says he retraced his way toward New Spain, by hasty marches. During his journey to Cibola, he had heard of a large and level valley among the mountains, distant four or five days from the route which he followed, where he was told that there were many very large settlements in which the people wore clothes made of cotton. He showed his informants some metals which he had, in order to find out what there was in that region, and they picked out the gold, saying that the people in the valley had vessels made of this material and some round things which they hung from their ears and noses. They also had some little shovels of this same metal, with which they scraped themselves to get rid of their sweat. On his way back, although he had not recovered from his fright, the friar determined to see this valley. He did not dare to venture into it, because, as he says, he thought that those who should go to settle and rule the country of the seven cities could enter it more safely than he. He did not wish to risk his own life, lest he should be prevented from making the report of what he had already seen. He went as far as the entrance to the valley and saw seven good-looking settlements at a distance, in a very attractive country, from which arose a great deal of smoke. He understood from the Indians that there was much gold in the valley, and that the natives used it for vessels and ornaments, repeating in his narrative the reports which he had heard on his outward journey.

The friar then hastened down the coast to Culiacan, where he hoped, but failed, to find Coronado, the governor of the province. He went on to Compostela, where Coronado was staying. Here he wrote his report, and seut the announcement of his safe return to the viceroy. A similar notification to the provincial of his order contained a request for instructions as to what he should do next. He was still in Compostela on September 2, and as Mendoza and Coronado also were there, he took occasion to certify under oath before them to the truth of all that he had written in the report of his expedition to Cibola.

THE EFFECT OF FRIAR MARCOS' REPORT

In his official report it is evident that Friar Marcos distinguished with care between what he had himself seen and what the Indians had told him. But Cortes began the practice of attacking the veracity and

good faith of the friar, Castañeda continued it, and scarcely a writer on these events failed to follow their guidance until Mr Bandelier undertook to examine the facts of the case, and applied the rules of ordinary fairness to his historical judgment. This vigorous defender of the friar has successfully maintained his strenuous contention that Marcos neither lied nor exaggerated, even when he said that the Cibola pueblo appeared to him to be larger than the City of Mexico. All the witnesses agree that these light stone and adobe villages impress one who first sees them from a distance as being much larger than they really are. Mexico in 1539, on the other hand, was neither imposing The great communal houses, the "palace of Montenor populous. zuma," had been destroyed during or soon after the siege of 1521. The pueblo of Hawikuh, the one which the friar doubtless saw, contained about 200 houses, or between 700 and 1,000 inhabitants. There is something naïve in Mr Bandelier's comparison of this with Robert Tomson's report that the City of Mexico, in 1556, contained 1,500 Spanish households. He ought to have added, what we may be quite sure was true. that the population of Mexico probably doubled in the fifteen years preceding Tomson's visit, a fact which makes Niza's comparison even more reasonable.2

The credit and esteem in which the friar was held by the viceroy. Mendoza, is as convincing proof of his integrity as that derived from a close scrutiny of the text of his narrative. Mendoza's testimony was given in a letter which he sent to the King in Spain, inclosing the report written by Friar Marcos, the "première lettre" which Ternaux This letter spoke in laudatory terms of translated from Ramusio. the friar, and of course is not wholly unbiased evidence. It is at least sufficient to counterbalance the hostile declarations of Cortes and Castañeda, both of whom had far less creditable reasons for traducing the friar than Mendoza had for praising him. "These friars," wrote Mendoza of Marcos and Onorato, "had lived for some time in the neighboring countries; they were used to hard labors, experienced in the ways of the Indies, conscientious, and of good habits." It is possible that Mendoza felt less confidence than is here expressed, for before he organized the Coronado expedition, late in the fall of this year 1539, he ordered Melchior Diaz to go and see if what he could discover agreed with the account which Friar Marcos gave.3

However careful the friar may have been, he presented to the vice-roy a report in which gold and precious stones abounded, and which stopped just within sight of the goal—the Seven Cities of Nuño de Guzman and of the Indian traders and story tellers. Friar Marcos had


¹Tomeon's exceedingly interesting narrative of his experiences in Mexico is printed in Hakluyt, vol. iii, p. 447, ed. 1600.

²Compare the ground plan of Hawikuh, by Victor Mindeleff, in the eighth annual report of the Bureau of Ethnology, pl. xLvi, with the map of the city of Mexico (1550?), hy Alonzo de Santa Cruz, pl. xLiii of this paper.

³Diaz etarted November 17, 1539. The report of his trip is given in Mendoza's letter of April 17, 1540, in Pacheco y Cardenas, ii, p. 356, and translated herein.

something to tell which interested his readers vastly more than the painful, wonderful story of Cabeza de Vaca. The very fact that he took it for granted, as he says in his report, that they would go to populate and rule over this land of the Seven Cities, with its doorways studded with turquoises, was enough to insure interest. He must, indeed, have been a popular preacher, and when the position of father provincial to the Franciscans became vacant, just now, brother Marcos, already high in the order and with all the fresh prestige of his latest achievements, was evidently the subject for promotion. Castañeda, who is not the safest authority for events preceding the expedition, says that the promotion was arranged by the viceroy. This may have been so. His other statement is probable enough, that, as a result of the promotion, the pulpits of the order were filled with accounts of such marvels and wonders that large numbers were eager to join in the conquest of this new land. Whatever Friar Marcos may have sacrificed to careful truth was atoned for, we may be sure, by the zealous, loyal brethren of blessed Saint Francis.

Don Joan Suarez de Peralta was born, as Señor Zaragoza shows in his admirable edition of the Tratado del Descubrimiento de las Yndias y su Conquista, in Mexico between 1535 and 1540, and probably nearer the first of these five years. In the Tratado, Suarez de Peralta gives a most interesting description of the effect produced in Mexico by the departure and the return of the Coronado expedition. He can hardly have had very vivid personal recollections of the excitement produced by the reports of Friar Marcos, yet his account is so clear and circumstantial that it evidently must be the narrative of an eyewitness, though recorded, it may be, at secondhand. He tells us that "the country was so stirred up by the news which the friar had brought from the Seven Cities that nothing else was thought about. For he said that the city of Cibola was big enough to contain two Sevilles and over, and the other places were not much smaller; and that the houses were very fine edifices, four stories high; and in the country there are many of what they call wild cows, and sheep and goats and rich treasures. He exaggerated things so much, that everybody was for going there and leaving Mexico depopulated. The news from the Seven Cities inspired so eager a desire in every one that not only did the viceroy and the marquis (Cortes) make ready to start for there, but the whole country wanted to follow them so much that they traded for the licenses which permitted them to go as soldiers, and people sold these as a favor, and whoever obtained one of these thought that it was as good as a title of nobility at the least. For the friar who had come from there exaggerated and said that it was the best place in the world; the people in that country very prosperous, and all the Indians wearing clothes and the possessors of much cattle: the mountains like those of Spain, and the climate the same. wood, they burnt very large walnut trees, which bear quantities of



THE CITY OF MEXICO ABOUT 19



walnuts better than those of Spain. They have many mountain grapes, which are very good eating, chestnuts, and filberts. According to the way he painted it, this should have been the terrestrial paradise. For game, there were partridges, geese, cranes, and all the other winged creatures—it was marvelous what was there." And then Suarez adds, writing half a century later, "He told the truth in all this, because there are mountains in that country, as he said, and herds, especially of cows. There are grapes and game, without doubt, and a climate like that of Spain." 1

Second-hand evidence, recorded fifty years after the occurrence, is far from conclusive. Fortunately, we are able to supplement it by legal testimony, taken down and recorded under oath, with all the formalities of the old Spanish law customs. When the news of Friar Marcos' journey reached Spain there was much rivalry among those who claimed the privilege of completing the discovery. Much evidence was presented and frequent pleas were entered by all the men who had an active part and leadership in the conquest of the northern portion of the New World. In the course of the litigation the representative of the adelantado Hernando de Soto, presented some testimony which had been given in the town of San Cristobal de la Habana de la Isla Fernandina-Habana and Cuba-dated November 12, 1539. There were seven witnesses, from a ship which had been obliged to put into this port in order to procure water and other supplies, and also because some persons aboard had become very sick. Each witness declared that a month or more before-Friar Marcos arrived back in Mexico before the end of August, 1539-he had heard, and that this was common talk in Mexico, Vera Cruz, and in Puebla de los Angeles, that a Franciscan friar named Fray Marcos, who had recently come from the inland regions, said that he had discovered a very rich and very populous country 400 or 500 leagues north of Mexico. "He said that the country is rich in gold, silver and other treasures, and that it contains very large villages; that the houses are built of stone, and terraced like those of Mexico, and that they are high and imposing. The people, so he said, are shrewd, and do not marry more than one wife at a time, and they wear coarse woolen cloth and ride on some animals," the name of which the witness did not know. Another testified that the common report was that this country "was very rich and populous and had great walled cities, and that the lords of the cities were called kings, and that the people were very shrewd and use the Mexican language." But the witness to whose deposition we are most indebted was Andrés Garcia. This man declared that he had a son-in-law who was a barber, who had shaved the friar after he came back from the new country. The son-in-law had told the witness that the friar, while being

^{&#}x27;The Spanish text from which I have translated may be found on pages 144 and 148 of Zaragoza's edition of Suarez do Peralta's Tratado. This edition is of the greatest usefulness to every student of early Mexican history.

shaved, had talked about the country which he had discovered beyond the mountains. "After crossing the mountains, the friar said there was a river, and that many settlements were there, in cities and towns, and that the cities were surrounded by walls, with their gates guarded, and were very wealthy, having silversmiths, and that the women wore strings of gold beads and the men girdles of gold and white woolen dresses; and that they had sheep and cows and partridges and slaughterhouses and iron forges."

Friar Marcos undoubtedly never willfully told an untruth about the country of Cibola, even in a barber's chair. But there seems to be little chance for doubting that the reports which he brought to New Spain were the cause of much talk as well as many sermons, which gave rise to a considerable amount of excitement among the settlers, whose old-world notions had been upset by the reputed glory of the Montezumas and the wealth of the Incas. Very many, though perhaps not all, of the colonists were stirred with an eager desire to participate in the rich harvest awaiting the conquerors of these new

¹The depositiona as printed in the Pacheco y Cardenas Doce. de Indiaa, vol. xv., pp. 392-398, are as follows: Pedro Nuñez, teatigo reacebido en la dicha razon, juró aegun derecho, é dijo: . . . que estando en la ciudad de México, puede haber tres meaes [the evidence being taken November 12, 1539], poco mas é menos, oyó decir este teatigo públicamente, que habia venido un fraile Francisco, que se dice Fray Marcos, que vania la tierra adentro, é que decia el dicho fraile que ae habia descohierto nna tierra muy rica é muy poblada; é que habia cuatrocientas leguae dende México allá; é que dice que han de ir allá por cerca del rio de Palmas; . .

Garcia Navarro, oyó decir publicamente, puede haber un mes ó mes y medio [and ao all the remaining witnesaes] que había venido un fraile, nusvamente, de una tierra, nuevamente descobierta, que dicen ques quinientas legnas de México, en la tierra de la Florida, que dicen ques hácia la parte del Norte de la dicha tierra; la cual diz, que es tierra rica de oro é plata é otros resgates, é grandes pueblos; que las casas son de piedra é tarrados á la manera de México, é que tienen peso é medida, é gente de razon, é que no casan mas de una vez, é que viaten albornoces, é que andan cahalgando en unos animales, que no sabe cómo se llaman,

Francisco Serrano, . . . el fraile venia por tierra, por la via da Xalisco; é que e muy rica é muy poblada é grandea cindadea cercadas; é que los aeñorea dellas, se nombran Reyes; é que las casas aon sobradas, é ques gente de mucha razon; que la lengua es mexicana, . . .

Pero Sanchez, tinturaro . una tierra nueva mny rica é muy poblada de ciudades é villas; . . . per la vía de Xalisco . . . hácia en medio de la tierra. . . .

Franciaco de Leyva en la Vera-Cruz, oyó decir que habia veuido un fraile de una tierra nueva muy rica é muy poblada de ciudadea é villaa, é quea á la banda del Sur, . . . Otroei, dixo: que ea verdad que no embargaute que no toca en eate puerto, dejaba de aeguir su viaje; pero que entró en este puerto por necesidad que llevaba de agua é otros bastimentos é de ciertas personas que venian mny enfermos.

Hernando de Sotomayor . . . queataudo en la Puel·la de los Angelea . públicamente ae decia . . . é que las casas sou de piedras aobradadas, é las ciudades cercadas, é gente de razon; . . . 6 questa dicha tierra es la parte donde vino Dorantea é Cabeza de Vaca, los cuales escaparon de la armada de Narvacz; é que salue é vido este testigo, que fué mandado al maestre por mandado del la armada de Narvacz; é que salue é vido este testigo, que fué mandado al maestre por mandado del Virey é cen au mandamiento, que no tocase en parte ninguna, salvo que fuese derechamente á España, con la dicha nao, é quel accretario del Virey hizo un requirimiento al dicho maestre, viniendo por la mar, que no tocase en este puerto ui eu otra parte deatas islas. . [Thia atatement appoars in each deposition.]

Andrée Garcia, dixo: . . . queatando eu la ciudad de México, un Francisco de Billegas le dió cartas para dar en esta villa, para dar al Adelautado D. Hernando de Soto, é ei no lo hallase, que las llevase à España é las diese al hacedor auyo; é queste testigo tiene un yerno barbero que afeitaba al fraile que vino de la dicha tierra; é quel dicho au yerno, le dixo este testigo, queetando afeitando al dicho fraile, le dixo como antes quo llegasen à fa dicha tierra estaba una eierra, é que pasando la dicha sierra estaba un rio, é que babia muchas poblazones de ciudades é villas, é que las ciudades son cercadas é guardadas à las puertas, é mny ricas; é que habia plateros; é que las mngeres traiau sartas de oro é los hombres ciutos de oro, é que habia albarnios é obajas é vacas é perdices é carnicerias é herraria, é peso é medida; é que un Bocanegra, dixo á este testigo que as quedarc, que se habia descobierto un nuevo muudo.

lauds. Friar Marcos was not a liar, but it is impossible to ignore the charges against him quite as easily as Mr Bandelier has done.

Pedro Castañeda makes some very damaging statements, which are not conclusive proof of the facts. Like the statements of Suarez de Peralta, they represent the popular estimation of the father provincial, and they repeat the stories which passed current regarding him, when the later explorations had destroyed the vision that had been raised by the reports of the friar's exploration. The accusations made by Cortes deserve more careful consideration. Cortes returned to Spain about the time that the preparations for the Coronado expedition were defi-Soon after his arrival at court, June 25, 1540,1 he nitely begun. addressed a formal memorial to the Kiug, setting forth in detail the ill treatment which he had received from Mendoza. In this he declared that after the vicerov had ordered him to withdraw his men from their station on the coast of the mainland toward the north-where they were engaged in making ready for extended inland explorations—he had a talk with Friar Marcos. "And I gave him," says Cortes, "an account of this said country and of its discovery, because I had determined to send him in my ships to follow up the said northern coast and conquer that country, because he seemed to understand something about matters of navigation. The said friar communicated this to the said viceroy, and he says that, with his permission, he went by land in search of the same coast and country as that which I had discovered, and which it was and is my right to conquer. And since his return, the said friar has published the statement that he came within sight of the said country, which I deny that he has either seen or discovered; but instead, in all that the said friar reports that he has seen, he only repeats the account I had given him regarding the information which I obtained from the Indians of the said country of Santa Cruz, because everything which the said friar says that he discovered is just the same as what these said Indians had told me: and in enlarging upon this and in pretending to report what he neither saw nor learned, the said Friar Marcos does nothing new, because he has done this many other times, and this was his regular habit, as is notorious in the provinces of Peru and Guatemala; and sufficient evidence regarding this will be given to the court whenever it is necessary."2

This is a serious charge, but so far as is known it was never substantiated. Cortes was anxious to enforce his point, and he was not always scrupulous in regard to the exact truth. The important point is that such charges were made by a man who was in the position to learn all

¹The document, as printed in Doc. Inéd. Hist. España, vol. iv, pp. 209-217, is not dated. The date given in the text is taken from the heading or title to the petition, which, if not the original, has at least the authority of Señor Navarrete, the editor of this Colection when the earlier volumes were printed. This memorial appears, from the contents, to have been one of the documents submitted in the litigation then going on between the rival claimants for the privilege of exploring the country discovered by Friar Marcos, although the document is not printed with the other papers in the case.

the facts, and that the accusations were made before anyone knew how little basis there was for the stories which were the cause of the whole trouble. Without trying to clear the character of Cortes, it is possible to suggest the answer to the most evident reply to his accusationsthat he never published the stories which he says he received from the Indians. Cortes certainly did persist in his endeavors to explore the country lying about the head of the Gulf of California. If he ever heard from the Indians anything concerning the Cibola region-which is doubtful, partly because Cortes himself complains that if Mendoza had not interfered with the efficiency of his expeditions, he would have secured this information—it would still have been the best policy for Cortes to keep the knowledge to himself, so that possible rivals might remain ignorant of it until he had perfected his own plans. It may be questioned how long such secrecy would have been possible, but we know how successfully the Spanish authorities managed to keep from the rest of the world the correct and complete cartographical information as to what was being accomplished in the New World, throughout the period of exploration and conquest.

The truce—it can hardly be called a friendship—between Mendoza and Cortes, which prevailed during the first years of the viceroy's administration, could not last long. Mendoza, as soon as he was fairly settled in his position in New Spain, 1 asked the King for a license to make explorations. Cortes still looked on every rival in the work of extending this portion of the Spanish world as an interloper, even though he must have recognized that his prestige at the court and in the New World was rapidly lessening. The distrust with which each of the two regarded the other increased the trouble which was inevitable so soon as the viceroy, urged on by the audiencia, undertook to execute the royal orders which instructed him to investigate the extent of the estates held by Cortes, and to enumerate the Indians held to service by the conqueror. Bad feeling was inevitable, and the squabbles over forms of address and of precedence, which Suarez de Peralta records, were only a few of many things which reveal the relations of the two leading men in New Spain.

habló conmigo é yo le di noticia de esta dicha tierra y descubrimiento de ella, porque tenia determinacion de enviarlo en mis navíos en proseguimiento y conquista de la dicha costa y tierra, porque parescia que se le entendia algo de cosas de navegacion: el cual dicho fraile lo comunicó con el dicho visorey, y con su licencia diz que fué por tierra en demanda de la misma costa y tierra que yo habia descubierto, y que era y es de mi conquista; y despues que volvió el dicho fraile ha publicado que diz que llegó á vista de la dicha tierra; lo cual yo niego haber él visto ni descubierto, antes lo que el dicho fraile refiere haber visto, lo ha dicho y dice por sola la relacion que yo le habia hecho de la noticia que tenia de los indios de la dicha tierra de Santa Cruz que yo truje, porque todo lo que el dicho fraile se dice que refiere, es lo mismo que los dichos indios á mi mo dijeron; y en haberse en esto adelantado el dicho Fray Marcos fingiendo y refiriendo lo que no sabe ni vió, no hizo cosa nueva, porque otras muchas veces lo ha hecho y lo tiene por costumbre como es notorio en las provincias del Perú y Guatemala, y se dará de ello informacion bastante lnego en esta corte, siendo necesario."

¹The request occurs in the earliest lettere from the viceroy, and is repeated in that of December 10, 1537. This privilege was withdrawn from all governors in the colonies by one of the New Laws of 1543. (Icazbalceta, Col. Hist. Mexico, ii, 204.) The ill success of Coronado's efforts did not weaken Mendoza's desire to enlarge his territory, for he begs his agent in Spain, Juan de Aguilar, to secure for him a fresh grant of the privilege in a later letter. (Pacheco y Cardenas, Doc. de Indias, vol. iii, p. 506; B. Smith, Florida, p. 7.)

MARE IN ILD isegno del discoperio della. noua Franza, elquale se haunto ulli omente della noues ema navigatione de Francisi en quelluogo. Nel quele 51 restono tutti l'Isola, Porti, Capi et tunghi fra terrache inquel sono. AVACAL IN COGNITA

> **QVIVIRA** /PRO

MARE DE MANGI

CHINAN

SpleCano C. deliecorrete Y.delle Perle

MARE DEL SVR S.Tom. 250

COLI Tacantepech 5

GRANATA

S.Michel

E Chicana

C. daGue

SETENTR

COGNIT

LA]

FRA

PALCHEN

y. de P.Bonauent

y delle



We can not be certain what the plans of Cortes were, nor can we tell just how much he did to carry his schemes into execution, during the years from 1537 to 1540. Shortly after the men whom Cortes had established at Santa Cruz were recalled, a decree was issued, in the name of the audiencia, to forbid the sending of any expedition for exploration or conquest from New Spain. Cortes declared that he had at this time, September, 1538, nine good ships already built. He was naturally unwilling to give up all hope of deriving any benefit from. his previous undertakings, as would be inevitable if Mendoza should succeed in his projects for taking advantage of whatever good things could be found toward the north. The danger must have seemed clear. so soon as he learned of the departure of Friar Marcos and the negro on their journey toward the Seven Cities. There is no means of knowing whether Cortes had learned of the actual discovery of Cibola, when he suddenly ordered Francisco de Ulloa to take three vessels and sail up the coast toward the head of the Gulf of California. The friar may have sent Indian messengers to the viceroy so soon as he heard the native reports about the seven cities of Cibola, and it is possible that the news of his approaching return may have reached New Spain before the departure of Ulloa, which took place July 8, 1539, from Acapulco.1 It seems clear that this action was unexpected, and that it was a successful anticipation of preventive measures. In the statement of his grievances, Cortes declares that Mendoza not only threw every possible, obstacle in his way, seizing six or seven vessels which failed to get away with Ulloa, but that even after Ulloa had gone, the viceroy sent a strong force up the coast to prevent the ships from entering any of the ports. When stress of weather forced one of the ships to put into Guatulco, the pilot and sailors were imprisoned and the viceroy persistently refused to return the ship to its owner. About the same time, a mcssenger who had been sent to Cortes from Santiago in Colima was seized; and tortured, in the hope of procuring from him information about the plans of Cortes.2

After Friar Marcos came back from the north and filled the people in New Spain with the desire of going to this new country, Cortes realized that he could do nothing, even in the city which he had won for his King and for Europe, to prevent the expedition which Mendoza was already organizing. Early in 1540—we know only that he was on his way when he wrote to Oviedo from Habana on February 5—the conqueror of Motecuhzoma's empire left Mexico for the last time, and went to see what he could gain by a personal application at the court of His Majesty the Emperor, Charles V.

^{&#}x27;Ulloa's Relation is translated from Ramusio in Hakluyt, vol. iii, p. 397, ed. 1600.

²Memorial que dió al Rey el Marquee del Valle, en Madrid, 25 de junio, 1540: Printed in Doo. Inéd. España, vol. iv, p. 209. Compare with this account that in H. H. Bancroft's Mexico, vol. ii, p. 425. Mr Bancroft is alwaye a strong advocate of the cause of Cortes.

⁸ Oviedo, Hietoria General, vol. iv, p. 19.

Mendoza had guarded against rival expeditions from his own territory, and so soon as he knew that Friar Marcos had succeeded in his quest, he took precautions to prevent the news of the discovery from reaching other portions of the New World. His chief fear, probably, was lest De Soto, who had recently received a license to explore the country between the Rio de las Palmas, in the present Texas, and Florida. might direct his expedition toward the western limits of his territory, if he should learn of the rich prospects there. Mendoza probably did not know it, De Soto had sailed from Habana in May, 1539, and in July, sending back his largest ships, he began the long march through the everglades of Florida, which was to end in the Mississippi. Mendoza, with all the formality of the viceregal authority, ordered that no vessel sailing from New Spain should touch at any port in the New World on its way back to the home peninsula, and this notice was duly served on all departing shipmasters by the secretaries of the viceroy. By the middle of November, however, despite all this care, a ship from Vera Cruz sailed into the harbor of Habana. The master declared, on his oath, that he had been forced to put in there, because sickness had broken out aboard his vessel soon after the departure from New Spain and because he had discovered that his stock of provisions and water was insufficient for the voyage across the Atlantic. Curiously enough, one of the crew, possibly one of those who had been seized with the sickness, had in his possession some letters which he had been asked to deliver to Hernando De Soto, in Habana. Apparently the agent or friend of De Soto living in Mexico, one Francisco de Billegas. did not know that the adelantado had left Cuba, although he had arranged to have the letters carried to Spain and given to the representative of the adelantado there if De Soto was not found at Habana. De Soto had taken care that his interests should be watched and protected, in Spain as well as in the New World, when he started on his search for the land of wealth north of the Gulf of Mexico, the search on which Ayllon and Narvaez had failed so sadly.

It was the regular practice of all the governors and successful explorers in the colonies of the empire to maintain representatives in Spain who should look after their interests at court and before the administrative bureaus. When the news of Friar Marcos' discovery reached Europe, accompanied by reports of the preparations which Mendoza was making for an expedition to take possession of the new territory, protests and counterclaims were immediately presented in behalf of all those who could claim any right to participate in this new field of conquest. The first formal statements were filed with the Council for the Indies, March 3, 1540, and on June 10, 1541, the factor or representative of Cortes, whose petition is first among the papers relating to the case, asked for an extension of six days. This ends the

¹The capitulacion or agreement with De Soto is printed in Pacheco y Cardenas, Doc. de Indias, vol. xv, pp. 354-363.

documents concerning the litigation, so far as they have been printed.¹ Petitions, testimony, narratives of explorations and discoveries, acts taking possession of new lands, notifications and decisions, appeals and countercharges, were filed and referred, each claimant watching his rivals so closely and objecting to their claims so strenuously that the fiscal, Villalobos, in his report on the case, May 25, 1540, gives as one of the most conclusive reasons in favor of the advice which he offers to the Council, that each of the parties has clearly proved that none of the others have any right to claim a share in the newly discovered region by virtue of any grants, licenses, or achievements whatsoever.

Of the various claimants, the representative of the adelantado Hernando De Soto offered perhaps the best argument. The territory granted to De Soto extended on the west to the Rio de las Palmas, and this grant was the same as that previously made to Narvaez. The discovery had grown out of the expedition of Narvaez, to whose rights De Soto had succeeded, through the reports which Cabeza de Vaca carried to New Spain. The newly discovered region was evidently inland, and this fact disposed of the two prominent rivals, Cortes and Alvarado. The adelantado had expended large sums in preparing for this undertaking—a claim advanced with equal vigor by all the parties, and usually supported by specific accounts, which unfortunately are not printed—and it was only right that he should be given every opportunity to reap the full advantage from these outlays. Most important of all was the fact that De Soto was already in the country north of the gulf, in command of a large and well equipped force, and presumably on his way toward the region about which they were disputing. Because De Soto was there, urged his representative with strong and persistent emphasis, all other exploring expeditious ought to be kept away. It was clearly probable that great and notorious scandals would ensue unless this was guarded against, just as had happened in Peru. If this precaution was not taken, and two expeditions representing conflicting interests should be allowed to come together in the country beyond the reach of the royal restraint, many lives would inevitably be lost and great damage be done to the Spaniards, and to the souls of the Indians as well, while the enlargement of the royal patrimony would be hindered.2

Cortes reached Spain some time in April, 1540,3 and was able to direct his case in person for much of the time. He urged the priority of his

¹These documente fill 108 pages in volume xv of the Pacheco y Cardenas Documentoe de Indias. At least one other document presented in the case, the Capitulacion . . . que hizo Ayllon, is printed elsewhere in the same Coleccion. This, also, does not include the two long memorials which Cortes succeeded in presenting to the King in person.

²This much feared conjunction came very near to being realized. A comparison of the various plottings of the routes De Soto and Coronado may have followed and of their respective itineraries shows that the two parties could not have been far apart in the present Oklahoma or Indian territory, or perhaps north of that region. This evidence is confirmed by the story of the Indian woman, related by Castañeda. Dr J. G. Shea, in Winsor's Narrative and Critical History, vol. ii, p. 292, states that Coronado heard of his countryman De Soto, and sent a letter to him. This is almost certainly a mistake, which probably originated in a misinterpretation of a statement made by Jaramillo.


³ See his Carta in Doc. Ined. España, vol. civ, p. 491.

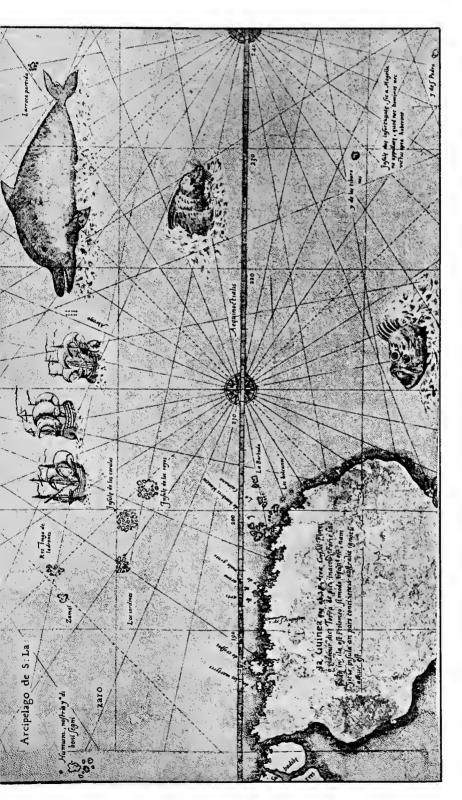
claims under the royal license, dating from 1529. He told of his many efforts to enlarge the Spanish domain, nudertaken at great expense, personal sacrifice and danger, and resulting in the loss of relations and friends. From all of this, as he carefully pointed out, neither His Majesty nor himself had received any proper benefit, though this was not the result of any fault or lack of diligence on his part, as he hastened to explain, but had been caused by the persistent and ill-concealed hostility of the audiencia and the viceroy in New Spain, "concerning all of which His Majesty must have been kept heretofore in ignorance."

Nuño de Guzman presented his case in person, though perhaps this was not so much because it was more effective as because his resources must have been limited and his time little occupied. He was able, indeed, to make out a very good argument, assuming his right to the governorship of New Galicia, a province which had been greatly enlarged by his conquests. These conquests were toward the north, and he had taken possession of all the land in that direction in behalf of His Catholic Majesty. He would have extended the Spanish territory much farther in the same direction, if only his zealous efforts had not been abruptly cut short by his persecutors, through whose malicious efforts he was even yet nominally under arrest. Nor was this all, for all future expeditions into the new region must go across the territory which was rightfully his, and they could only succeed by the assistance and resources which would be drawn from his country. Thus he was the possessor of the key to all that lay beyond.

The commission or license which Pedro de Alvarado took with him from Spain the year before these proceedings opened, granted him permission to explore toward the west and the north—the latter provision probably inserted as a result of the reports which Cabeza de Vaca brought to Spain. Alvarado had prepared an expedition at great expense, and since the new region lay within his grant, his advocate pleaded, it would evidently pertain to him to conquer it. Moreover, he was in very high favor at court, as is shown by the ease with which he regained his position, in spite of the attack by the Mexican audiencia, and also by the ease with which he obtained the papal permission allowing him to marry the sister of his former wife. But Alvarado figures only slightly in the litigation, and he may have appeared as a party in order to maintain an opposition, rather than with any hope or intention of establishing the justice of his claims. Everything seems to add to the probability of the theory that Mendoza effected an alliance with him very early. It is possible that the negotiations may have begun before Alvarado left Spain, although there is no certainty about anything which preceded the written articles of agreement. Some of the contemporary historians appear to have been ignorant even of these.

¹ The Titulo, etc, dated 6 Julio, 1529, is in Pacheco y Cardenas, Coleccion de Documentos Inéditos de Indias, vol. iv, pp. 572-574.





MERCATOR'S NORTHWESTERN PART OF NEW SPAIN, 1569

The Council for the Indies referred the whole matter of the petitions and accompanying evidence to the fiscal, the licentiate Villalobos, April 21, 1540. He made a report, which virtually decided the case, May 25. The parties were given an opportunity of replying to this, and they continued to present evidence and petitions and countercharges for a year longer. The final decision, if any was made, has not been printed. so far as I know, but the Council could hardly have done anything beyond formally indorsing the report of Villalobos. The duty of the fiscal was plain, and his report advises His Majesty not to grant any of the things asked for by the petitioners. He states that this discovery ought to be made by and in behalf of His Majesty, since the region was not included in any previous grant. Although the Crown had forbidden any further unlicensed explorations, this would not prevent expeditions being undertaken on the part of the Crown, which is always at liberty to explore at will. In effect, of course, the report sanctioned the exploration by Mendoza, who represented the royal interests and power. An objection was at once entered in behalf of De Soto, using the very good argument that Mendoza's expedition would be sent out either at the expense of the Crown or of his private fortune. If the former, it was claimed that as the explorer would have the glory in any event, the Crown ought to save the expense by allowing De Soto, who had already undertaken the same thing at his own cost, to make these discoveries, which he promised should redound to as great an extent to the glory and advantage of the Emperor. If Mendoza was undertaking this at his own expense, it was evident that he would desire to recover his outlay. Here he was merely on the same footing as De Soto, who was prepared to make a better offer to his Royal Master than Mendoza could possibly afford. In either case there was the danger of scandal and disaster, in case the two expeditions should be allowed to come together beyond the range of the royal oversight. No answer to this appeal is recorded, and the parties continued to argue down their opponents' cases, while the viceroy in New Spain started the expedition which, under the command of Francisco Vazquez Coronado, discovered the Pueblo Indians of New Mexico, the Grand canyon of the Colorado, and the bison of the great plains.

THE EXPEDITION TO NEW MEXICO AND THE GREAT PLAINS THE ORGANIZATION OF THE EXPEDITION

Two classes of colonists are essential to the security and the permanent prosperity of every newly opened country. In New Spain in the sixteenth century these two classes, sharply divided and almost antagonistic—the established settlers and the free soldiers of fortune—were both of considerable importance. Cortes, so soon as he had conquered the country, recognized the need of providing for its settlement by a stable population. In the petitions and memorials which he wrote in

1539 and 1540 he continually reiterates the declaration of the pains and losses sustained on account of his efforts to bring colonists from Spain to populate the New World. Whether he accomplished all that these memorials claim is doubtful, for there are comparatively few references to this class of immigrants during the years when Cortes was in a position to accomplish his designs. Mendoza declared that the increase of the European population in New Spain came largely after his own arrival there, in 1535, and this was probably true. The "good viceroy" unquestionably did more than anyone else to place the province on a permanent basis.¹

Mendoza supervised with great care the assignment of land to the newcomers, and provided tools and stock for those who had not the means of equipping their farms. As a royal decree forbade the granting of land to unmarried men, besides directing an increase of royal favor and additional grants proportionate to the increase of children, the viceroy frequently advanced the money which enabled men who were desirous of settling down to get married. When he came from Spain in 1535, he brought with him a number of eligible spinsters, and it is quite probable that, after these had found husbands, he maintained the supply of maids suitable to become the wives of those colonists who wished to experience the royal bounty and favor. Alvarado engaged in a similar undertaking when he came out to Guatemala in 1539, but with less success than we may safely hope rewarded the thoughtfulness of Mendoza.² A royal order in 1538 had decreed that all who held encomiendas should marry within three years, if not already possessed of a wife, or else forfeit their estates to married men. Some of the bachelor landholders protested against the enforcement of this order in Guatemala, because eligible white women could not be found nearer than Mexico. To remove this objection, Alvarado brought twenty maidens from Spain. Soon after their arrival, a reception was held, at which they were given a chance to see their prospective husbands. During the evening, one of the girls declared to her companions that she never could marry one of these "old fellows, . . . who were cut up as if they had just escaped from the infernal regions, . . . for some of them are lame, some have only one hand, others have no ears or only one eye, and some of them have lost half their The best of them have one or two scars across their foreheads."

¹ Fragmento Visita: Mendoza, Icazbalceta's Mexico, vol. ii, p. 90, § 86. "Porque autes que el dicho visorey viniese . . . había muy poca gente y los corregimientos bastaban para proveellos y susteutallos, y como despues de la venida del dicho visorey creció la gente y se aumentó, y de cada dia vienen gentes pobres á quien se ba de proveer de comer, con la dicha baja y vacaciones ee han proveido y remediado, y sin ella hubieran padecido y padecieran gran necesidad, y no se poblara tanto la tierra, y dello se dió noticia á S. M. y lo aprobó y se tuvo por servido en ello. § 194 (p. 117): Despues que el dicho visorey vino á esta Nueva España, continamente ha acogido en su casa á caballeros y otras personas que vienen necesitados de España y de otras partes, dándoles de comer y vestir, caballos y armas con que sirvan á S. M."...

² Garcilaso de la Vega, Comentarios Reales, part II, cap. i, llb. ii, p. 58 (ed. 1722), tells the story of Alvarado's experiment. The picture of the life and character of the Spanish conquerors of America, in the syes of a girl fresh from Europe, is so vivid and suggestive that its omission would be unjustifiable.

The story is that one of the "old fellows" overheard this outburst, reported it to his friends, and promptly went off and married the daughter of a powerful cacique.

Besides assisting his colonists to get wives, Mendoza did a great deal to foster the agricultural interests of the province. He continued the importation of cattle, which Cortes had begun, and also procured horses and sheep from Spain. He writes in one of his letters of the especial satisfaction that he felt because of the rapid increase of his merino sheep, in spite of the depredations of the natives and of wild animals. The chief concern of the officials of the audiencia had been the gold mines, which yielded a considerable revenue in certain districts; but Mendoza, without neglecting these, proved how large and reliable was the additional revenue which could be derived from other sources. The viceroy's success in developing the province can not be shown more clearly than by repeating the description of New Spain in 1555, written by Robert Tomson, an English merchant engaged in the Spanish trade. In the course of a business tour Tomson visited the City of Mexico. His commercial friends in the city entertained him most hospitably, and did their best to make his visit pleasant. He refused. however, to heed their warnings, and his indiscreet freedom of speech finally compelled the officials of the Inquisition to imprison him, thus adding considerably to the length of his residence in the city. After he returned home, he wrote a narrative of his tour, in which he says of New Spain:

"As for victuals in the said Citie, of beefe, mutton, and hennes, capons, quailes, Guiñy-cockes, and such like, all are very good cheape: To say, the whole quarter of an oxe, as much as a slaue can earry away from the Butchers, for flue Tomynes, that is, flue Royals of plate, which is just two shillings and sixe pence, and a fat sheepe at the Butchers for three Royals, which is 18. pence and no more. Bread is as good cheape as in Spaine, and all other kinde of fruites, as apples, peares, pomegranats, and quinces, at a reasonable rate. . . . [The country] doth yeeld great store of very good silke, and Cochinilla. . . . Also there are many goodly fruits, whereof we haue none such, as Plantanos, Guyaues, Sapotes, Tunas, and in the wildernes great store of blacke cheries, and other wholsome fruites. . . . Also the Indico that doeth come from thence to die blew, is a certaine hearbe. . . . Balme, Salsaperilla, cana fistula, suger, oxe hides, and many other good and seruiceable things the Countrey doeth yeeld, which are yeerely brought into Spaine, and there solde and distributed to many nations."

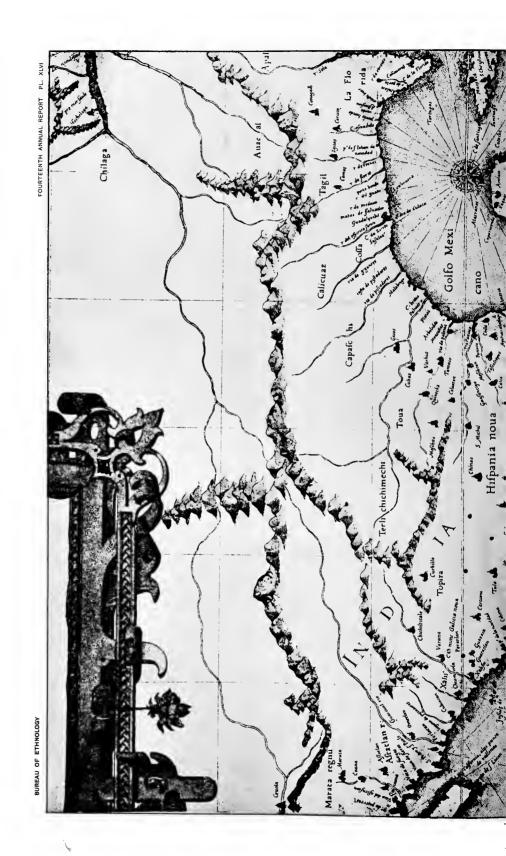
The other class among the colonists of New Spain in the second quarter of the sixteenth century "floated like cork on the water" on those who had established their homes in the New World.² The men

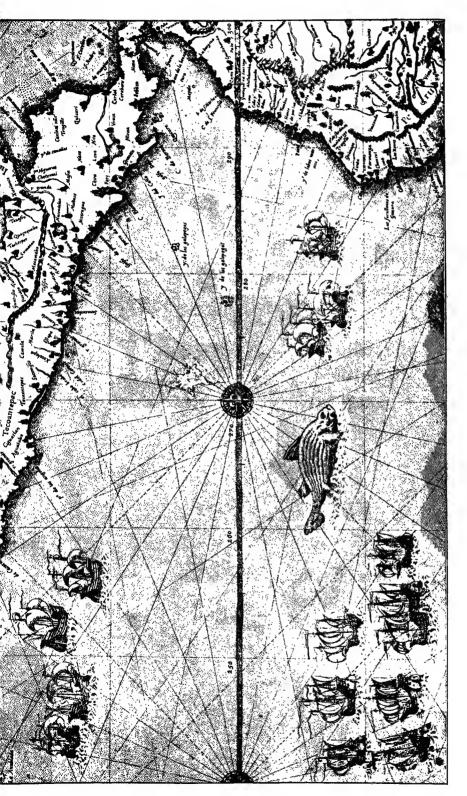
¹Tomson's whole narrative, in Hakluyt, Voyages, vol. iii, p. 447 (ed. 1600), is well worth reading. Considerable additional information in regard to the internal condition of New Spain, at a little later dats, may be found in the "Discourses" which follow Tomson's Narrative, in the same volume of Hakluyt.

²The proof text for this quotation, as for many of the following statements which are taken from Mota Padilla's Historia de la Nueva Galicia, may be found in footnotes to the passages which they illustrate in the translation of Castañeda's narrative. I hope this arrangement will prove most convenient for those who study the documents included in this memoir. I shall not attempt in the introductory narrative to make any further references showing my indehtedness to Mota Padilla's invaluable work.

who made it possible to live in security on the farms and ranches of the province had rendered many and indispensable services, and there was much that they might still do to enlarge its boundaries and make the security more certain. They were, nevertheless, a serious hindrance to the prosperity of the settlements. For the most part they were young men of all sorts and degrees. Among them were many sons of Spanish noblemen, like Mendoza the viceroy, whose brother had just succeeded his father as Marquis de Mondejar. Very much of the extension of the Spanish world by discovery and conquest was due to the sons of men of rank, who had, perhaps generally, begun to sow their wild oats in Spain and were sent across the Atlantic in order to keep them out of mischief at home, or to atone, it may be, for mischief already done. In action, these young caballeros were most efficient. By personal valor and ability, they held the positions of leadership everywhere, among men who followed whom and when they chose, and always chose the man who led them most successfully. When inactive, these same cavaliers were a most trying annoyance to any community in which they happened to be. Armed with royal letters and comprehensive introductions, they had to be entertained, at heavy charges. Masters of their own movements, they came as they liked, and very often did not go away. Lovers of excitement, they secured it regardless of other men's wives or property.

There had been few attractions to draw these adventurers away from Mexico, the metropolis of the mainland, for some time previous to 1539. Peru still offered excitement for those who had nothing to gain or lose, but the purely personal struggle going on there between Pizarro and Almagro could not arouse the energies of those who were in search of glory as well as of employment. A considerable part of the rabble which followed Nuño de Guzman during the conquest of New Galicia went to Pern after their chief had been superseded by the Licentiate de la Torre, so that one town is said to have disappeared entirely from this cause; but among these there were few men of good birth and spirit. Mendoza had been able, at first, to accommodate and employ those who accompanied him from Spain, like Vazquez Coronado, "being chiefly young gentlemen." But every vessel coming from home brought some companion or friend of those who were already in New Spain, and after Cabeza de Vaca carried the reports of his discoveries to the Spanish court, an increasing number came each season to join the already burdensome body of useless members of the viceregal household. The viceroy recognized the necessity of relieving the community of this burden very soon after he had established himself in Mexico, and he was continually on the watch for some suitable means of freeing himself from these guests. By 1539 the problem of looking after these young gentlemen-whose number is determined quite accurately by the two hundred and fifty or three hundred "gentlemen on horseback" who left New Spain with Coronado in the





THE INTERIOR OF NEW SPAIN, AFTER MERCATOR, 1569

spring of 1540—had become a serious one to the vicerov. desirable employment for all this idle energy would be, of course, the exploration and conquest of new country, or the opening of the border territory for permanent settlement. But no mere work for work's sake. no wild-goose chase, would do. These young gentlemen had many friends near to Charles V, who would have resented any abuse of privilege or of confidence. A suitable expedition could be undertaken only at considerable expense, and unless the cost could all be made good to the accountants in Spain, complaints were sure to be preferred against even the best of viceroys. So Mendoza entertained his guests as best he could, while they loafed about his court or visited his stock farms, and he anxiously watched the reports which came from the officials of the northwestern province of New Galicia and from the priests who were wandering and working among the outlying Indian tribes. When, late in the summer of 1539, Friar Marcos returned from the north, bringing the assurance that Cibola was a desirable field for conquest, the vicerov quickly improved the opportunity for which he had been waiting. Within a month and a half Mendoza had begun to organize the force which was to conquer this new country.

Compostela, on the Pacific coast, was announced as the place at which the force should assemble. The viceroy desired to have the army begin its march so soon as the roads were passable in the spring, and he wished also to relieve the Indians living in the districts between Mexico and the coast from as much as possible of the annoyance and loss which would be inevitable if the army started from Mexico and marched through this territory in a body. How much this forethought for the Indians was needed appears from Mendoza's reply to the accusations against him filed during the visita of 1547, which showed that all his care had not saved the Indians of Michoacan from needless injury at the hands of those who were on their way to join the gathering at Compostela. Incidentally, this arrangement also gave the capital city an earlier relief from its unwelcome guests.

Popular as was the expedition to the Seven Cities, there was a little opposition to the undertaking. When it became evident that a large force was about to leave the country, some of those who were to remain behind complained that all New Spain was being depopulated, and that no one would be left to defend the country in case of an Indian uprising. When Mendoza reached Compostela, by the middle of February, 1540, Coronado asked him to make an official investigation of these complaints. The formal request is dated February 21, and on the following day, Sunday, the viceroy held a grand review of the whole array, with everyone ready equipped for the march. As the men passed before the viceregal party the secretaries made an exact count and description of the force, but this document is not now known. Its loss is partly supplied by the sworn testimony of the officials who were best acquainted with the inhabitants of all parts of New Spain,

recorded a few days after the departure of the expedition. They declare that in the whole army there were only two or three men who had ever been settled residents in the country; that these few were men who had failed to make a living as settlers, and that, in short, the whole force was a good riddance.¹

The men who assembled at Compostela to start for the Seven Cities numbered, Mendoza stated at the time of the visita in 1547, "about two hundred and fifty Spaniards on horseback, . . . and about three hundred Indians, a few more or less." Mota Padilla, who must have used documents of the very best authority, nearly all of which have since disappeared, gives the number of the force as "two hundred and sixty horsemen, . . seventy footmen, . . and more than a thousand friendly Indians and Indian servants." Herrera, who used official documents, says that there were one hundred and fifty horsemen and two hundred footmen. Mendoza's statement of the number of Indians may be explained, if we suppose him to have referred only to the friendly Indians who went on the expedition as native allies. His statement is made in the course of a defense of his administration, when he was naturally desirous of giving as small a number as possible. Castañeda says that there were three hundred horsemen, and this number occurs in other early narratives.

Mendoza spared neither pains nor expense to insure the success of the expedition. Arms, horses, and supplies were furnished in abundance; money was advanced from the royal chest to any who had debts to pay before they could depart, and provision was made for the support of those who were about to be left behind by fathers, brothers, or husbands. The equipment of the force was all that the viceroy could desire. Arms and military supplies had been among the things greatly needed in New Spain when Mendoza reported its condition in his first letters to the home government. In 1537 he repeated his request for these supplies with increased insistence. The subject is not again mentioned in his letters, and we may fairly suppose that he had received the weapons and munitions of war, fresh from the royal arsenals of Spain. with which he equipped the expedition on whose success he had staked so much. It was a splendid array as it passed in review before Mendoza and the officials who helped and watched him govern New Spain, on this Sunday in February, 1540. The young cavaliers curbed the picked horses from the large stock farms of the viceroy, each resplendent in long blankets flowing to the ground. Each rider held his lance erect, while his sword and other weapons hung in their proper places at his side. Some were arrayed in coats of mail, polished to shine like that of their general, whose gilded armor with its brilliant trappings was to bring him many hard blows a few months later. Others wore iron helmets or vizored headpieces of the tough bullhide for which the country

¹The Testimonio contains so much that Is of interest to the historical student that I have translated it in full herein.

has ever been famous. The footmen carried crossbows and harquebuses, while some of them were armed with sword and shield. Looking on at these white men with their weapons of European warfare was the crowd of native allies in their paint and holiday attire, armed with the club and the bow of an Indian warrior. When all these started off next morning, in duly ordered companies, with their banners flying, upward of a thousand servants and followers, black men and red men, went with them, leading the spare horses, driving the pack animals, bearing the extra baggage of their masters, or herding the large droves of "big and little cattle," of oxen and cows, sheep, and, maybe, swine, which had been collected by the viceroy to assure fresh food for the army on its march. There were more than a thousand horses in the train of the force, besides the mules, loaded with camp supplies and provisions, and carrying half a dozen pieces of light artillery—the pedreros, or swivel guns of the period.

After the review, the army assembled before the viceroy, who addressed to them an exhortation befitting the occasion. Each man, whether captain or foot soldier, then swore obedience to his commander and officers, and promised to prove himself a loyal and faithful vassal to his Lord the King. During the preceding week the viceroy had divided the force into companies, and now he assigned to each its captain, as Castañeda relates, and announced the other officers of the army.

Francisco Vazquez Coronado—de Coronado it is sometimes written was captain-general of the whole force. "Who he is, what he has already done, and his personal qualities and abilities, which may be made useful in the various affairs which arise in these parts of the Indies, I have already written to Your Majesty," writes Mendoza to the Emperor, in the letter of December 10, 1537. This previous letter is not known to exist, and there is very little to supply the place of its description of the character and antecedents of Vazquez Coronado. His home was in Salamanca,² and he came to America in the retinue of Mendoza in 1535. His relations with his patron, the viceroy, previous to the return of the expedition from Cibola, appear always to have been most cordial and intimate. In 1537 Coronado married Beatrice de Estrada, a cousin by blood, if gossip was true, of the Emperor, Charles V. Her father, Alonso, had been royal treasurer of New Spain. From his mother-in-law Coronado received as a marriage gift a considerable estate, "the half of Tlapa," which was confirmed to him by a royal grant. Cortez complained that the income from this estate was worth more than 3,000 ducados, and that it had been unduly and inconsiderately alienated from the Crown. Coronado obtained also the estate of one Juan de Búrgos, apparently one of those who forfeited

¹Herrera, Historia General, dec. vi, lib. ix, cap. xi, vol. iri, p. 204 (ed. 1730), mentions pigs among the food supply of the army. For the above description, which is not so fanciful as it sounds, see notes from Mota Padilla, etc, accompanying the translation of Castañeda.

²Castañeda's statement is supported by Herrera, Historia General, dec. vi, lib. v, cap. ix, vol. iii, p. 121 (ed. 1730), and by Tello, in Icazbalceta's Mexico, vol. ii, p. 370.

^{*} See Baltasar Dorantes de Carranga, Sumaria Relación, Mex., 1902, p. 264 Coronado mas chios a brocker in-law of Junge de alvarado, brocher of Petro.

their land because they persisted in the unmarried state. This arrangement likewise received the royal approval. When, however, "the new laws and ordinances for the Indies" came out from Spain in 1544, after Coronado's return from the northern expedition, one of the sections expressly ordered an investigation into the extent and value of the estates held by Francisco Vazquez de Coronado, since it had been reported to the King that the number of Indians held to service on these estates was very excessive. Mendoza had to answer the same charge at his visita in 1547.

Mendoza sent Coronado, in 1537, to the mines at Amatepeque, where the negroes had revolted and "elected a king," and where they threatened to cause considerable trouble. The revolt was quelled, after some fighting, with the help of the Indians of the district. A couple of dozen of the rebels were hung and quartered at the mines or in the City of Mexico.³

In the following August, Coronado was legally recognized as a citizen of the City of Mexico, where he was one of three witnesses chosen to testify to the formal recognition by Cortes of the royal order which permitted De Soto to explore and conquer Florida.4 A month later. September 7, 1538, the representative of De Soto, Alvaro de Sanjurjo, summoned Coronado himself to recognize and promise obedience to the same royal order, "as governor, as the said Sanjurjo declared him to be, of New Galicia." Coronado readily promised his loyal and respectful obedience to all of His Majesty's commands, but observed that this matter did not concern him at all, "since he was not governor, nor did he know that His Majesty desired to have him serve in such a position; and if His Majesty should desire his services in that position, he would obey and submit to the royal provision for him whenever he was called on, and would do what was most serviceable to the royal interests." He adds that he knows nothing about the government of Ayllon or that of Narvaez, which were mentioned in the license to De Soto. This part of his statement can hardly have been strictly true. The answer was not satisfactory to Sanjurjo, who replied that he had received information that Coronado was to be appointed governor of New Galicia. The latter stated that he had already given his answer, and thereupon Sanjurio formally protested that the blame for any expenditures, damages, or scandals which might result from a failure to observe the royal order must be laid at the door of the one to whom they rightfully belonged, and that they would not result from any fault or omission on the part of De Soto. Sanjurjo may have received some hint or suggestion of the intention to appoint Coronado, but it is quite certain that no definite steps had yet been taken to supplant the licentiate, De la


¹See the Fregmento de Viaita, in Icazbalceta's Doo. Hist. Mexico, vol. ii, p. 95.

²The laws were aigned at Valladolid, June 4 and June 26, 1543, and the copy printed in Icazbalceta'e Doc. Hist. Mexico, vol. ii, p. 214, was promulgated in New Spain, March 13, 1544.

³See Mendoza's letter to the King, December 10, 1537.

⁴ The process which was served on Cortes is in Pacheco y Cardenas, Doc. de Indias, vol. xv, p. 371,

BUREAU OF ETHNOLOGY



ABR. ORTELIUS' THEATRUM ORBIS TERRARUM, 1570



Torre, as governor of New Galicia. Coronado's answer shows plainly that he intentionally refused to commit himself when so many things were uncertain, and when nothing was definitely known about the country of which Cabeza de Vaca had heard. Mendoza may have sug gested his appointment at an earlier date, but the King apparently waited until he learned of De la Torre's untimely death before approving the selection. The confirmation was signed April 18, 1539, and at the same time Coronado was appointed to take the residencia of his predecessor. The King agreed to allow the new governor a salary of 1,000 ducats from the royal treasure chests and 1,500 more from the province, with the proviso that the royal revenues were not to be held responsible for this latter sum in case New Galicia proved too poor to yield so large an amount. Coronado probably went at once to his province when he received the notice of his nomination, for he was in Guadalajara on November 19, 1538, where he approved the selection of judges and magistrates for the ensuing year by the city of Compostela, which had held its election before his arrival. At the same time he appointed the judges for Guadalajara.

Coronado probably spent the winter of 1538-39 in New Galicia, arranging the administration and other affairs of his government. entertained Friar Marcos, when the latter passed through his province in the spring of 1539, and accompanied the friar as far as Culiacan, the northernmost of the Spanish settlements. Here he provided the friar with Indians, provisions, and other things necessary for the journey to the Seven Cities. Later in the spring, the governor returned to Guadalajara, and devoted considerable attention to the improvement and extension of this city, so that it was able to claim and obtain from the King a coat of arms and the title of "city" during the following sum-He was again here on January 9, 1540, when he promulgated the royal order, dated December 20, 1538, which decreed that inasmuch as it was reported that the cities in the Indies were not built with sufficient permanency, the houses being of wood and thatched with straw, so that fires and conflagrations were of frequent occurrence, therefore no settler should thereafter build a house of any material except stone, brick, or unbaked brick, and the houses should be built after the fashion of those in Spain, so that they might be permanent, and an adornment to the cities. Between these dates it is very likely that Coronado may have made some attempt to explore the mountainous regions north of the province, as Castañeda says, although his evidence is by no means conclusive.

About midsummer of 1539, Friar Marcos came back from Cibola. Coronado met him as he passed through New Galicia, and together they returned to Mexico to tell the viceroy what the friar had seen and heard. Coronado remained at the capital during the autumn and early

[·]¹The grant, dated at Madrid, November 8, 1539, is given in Tello's Fragmento (Icazbalceta's Doc. Hist. Mexico, vol. ii, p. 371).

winter, taking an active part in all the preparations for the expedition which he was to command. After the final review in Compostela, he was placed in command of the army, with the title of captain-general.

THE DEPARTURE OF THE EXPEDITION

Monday, February 23, 1540, the army which was to conquer the Seven Cities of Cibola started on its uorthward march from Compostela.¹ For 80 leagues the march was along the "much-used roads" which followed the coast up to Culiacan.²

Everyone was eager to reach the wonderful regious which were to be their destination, but it was impossible to make rapid progress. The cattle could not be hurried, while the baggage animals and the carriers were so heavily laden with equipments and provisions that it was necessary to allow them to take their own time. Several days were lost at the Centizpac river, across which the cattle had to be trans-

¹Before the end of the mouth Mendoza wrote a letter to the King, in which he gave a detailed account of the preparations he had made to insure the anccess of the expedition, and of the departure of the army. This letter is not known to exist.

²This march from Compostela to Cnliacan, according to the letter which Coronado wrote from Granada-Zuñi on August 3, occupied eighty days. The same letter gives April 22 as the date when Coronado left Culiacan, after stopping for several days in that town, and this date is corroborated by another account, the Traslado de las Nnevas. April 22 is only sixty days after February 23, the date of the departure, which is fixed almost beyond question by the legal formalities of the Testimonio of February 21-26. We have only Ramnaio's Italian text of Coronado's August 3 letter, so that it is easy to suspect that a slip on the part of the translator causes the trouble. But to complicate matters, eighty days previous to April 22 is about the lat of February. Mota Padilla, who need material of great value in his Historia de la Nueva Galicia, says that the army marched from Compostela "el 1º de Febrero del año de 1540." Castañeda does not give much help, merely stating that the whole force was assembled at Compostela by "el dia de carnes tollendas," the carnival preceding Shrova tide, which in 1540 fell on February 10, Easter being March 28. Mendoza, who had spent the New Year's acason at Pasquaro, the acat of the bishopric of Michoacan, did not hasten his journey across the country, and we know only that the whole force had assembled bafore he arrived at Compostela. At least a fortnight would have been necessary for completing the organization of the force, and for collecting and arranging all the applies.

Another combination of datea makea it hard to decide how rapidly the army marched. Mandoza was at Compostela February 26. He presumably started on his return to Mexico very soon after that date. He went down that coast to Colima, where he was detained by an attack of fever for some days. Thence he proceeded to Jacona, where he wrote a letter to the King, April 17, 1540. March 20 Mendoza received the report of Melchior Diaz, who had spent the praceding winter in the country through which Friar Marcoa had traveled, trying to verify the friar's report. Diaz, and Saldivar his lientenant, on their return from the north, met the army at Chiametla as it was about to resume its march, after a few days' delay. Diaz stopped at Chiametla, while Saldivar carried the report to the viceroy, and he must have traveled very rapidly to deliver his packets on March 20, when Mendoza had left Colima, although he probably had not arrived at Jacona.

Everything points to the very slow progress of the force, hampered by the long haggage and provision trains. Castañeda says that they reached Culiacan just before Easter, March 26, less than thirty-five days after February 23. Here Coronado stopped for a fortnight's entertainment and rest, according to Castañeda, who was prosent. Mota Padilla says that the army stayed here a month, and this agrees with Castañeda's statement that the main body started a fortnight later than their general.

The attempt to arrange an itinerary of the expedition is perplexing, and has not been made easier by modern atodents. Professor Haynes, in his Early Explorations of New Mexico (Winsor's Narrative and Critical History, vol. ii, p. 481), following Bandelier's statement on page 26 of his Documentary History of Zuñi, says that the start from Compostela was made "in the last days of February, 1540." Mr Bandelier, however, who has given much more time to the study of everything connected with this expedition than has been possible for any other investigator, in his latest work—The Gilded Man, p. 164—adopts the date which is given by Mota Padilla. The best and the safest way out of this tangle in chronology is gained by accepting the three specific dates, February 23—or possibly 24—Easter, and April 22, dlaregarding every statement about the number of days intervening.

ported one at a time. At Chiametla there was another delay. Here the army camped in the remains of a village which Nuño de Guzman had established. The settlers had been driven away by a pestilence caught from the Indians, and by the fierce onslaught of the natives who came down upon them from the surrounding mountains. The food supply of Coronado's force was beginning to fail, and as the tribes hereabout were still in rebellion, it became necessary to send a force into the mountains to obtain provisions. The army master, Samaniego, who had been warden of one of the royal fortresses,1 commanded the foraging party. The men found themselves buried in the thick underbrush as soon as they passed beyond the limits of the clearing. One of the soldiers inadvertently, but none the less in disregard of strict orders, became separated from the main party, and the Indians, who were nowhere to be seen, at once attacked him. In reply to his cries, the watchful commander hastened to his assistance. The Indiaus who had tried to seize him suddenly disappeared. When everything seemed to be safe, Samaniego raised his visor, and as he did so an arrow from among the bushes pierced his eye, passing through the skull. The death of Samaniego was a severe loss to the expedition. Brave and skillful, he was beloved by all who were with him or under him. He was buried in the little chapel of the deserted village. The army postponed its departure long enough to capture several natives of the district, whose bodies were left hanging on the trees in order to counteract the bad augury which followed from the loss of the first life.2

A much more serious presage was the arrival at Chiametla, as the army was preparing to leave, of Melchior Diaz and Juan de Saldivar, or Zaldivar, returning from their attempt to verify the stories told by Melchior Diaz went to New Galicia with Nuño de Guz-Friar Marcos. man, and when Cabeza de Vaca appeared in that province, in May 1536, Diaz was in command of the outpost of Culiacan. He was still at Culiacan, in the autumn of 1539, when Mendoza directed him to take a mounted force and go into the country toward the north "to see if the account which Friar Marcos brought back agreed with what he could observe." He left Culiacan November 17, with fifteen horsemen, and traveled as far north as the wilderness beyond which Cibola was situated, following much the same route as the friar had taken, and questioning the Indians with great care. Many of the statements made by Friar Marcos were verified, and some new facts were obtained, but nowhere could he find any foundation for the tales of a wealthy and attractive country, except in the descriptions given by the Indians. The cold weather had begun to trouble his men seriously before he reached the limit of his explorations. He pushed on as far as Chichilticalli, however, but here the snows and fierce winds from across the

¹Mota Padilla says, "warden of one of the reyal storehouses in Mexico," which may refer to some other position held by Samaniego, or may have arisen from some confusion of names.

²This is taken from Mota Padilla's account of the incident, without any attempt to compare or to harmonize it with the atory told by Castañeda. Mota Padilla's version seems much the more reasonable.


wilderness forced him to turn back. At Chiametla he encountered Coronado's force. He joined the army, sending his lieutenant, Saldivar, with three other horsemen, to carry his report to the viceroy. This was delivered to Mendoza on March 20, and is embodied in the letter to the King, dated April 17, 1540.

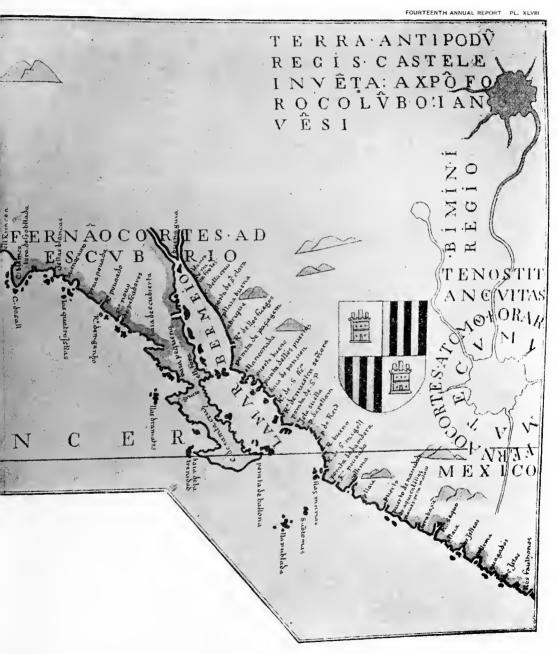
Coronado did not allow Diaz to announce the results of his reconnoissance to the soldiers, but the rumor quickly spread that the visions inspired by Friar Marcos had not been substantiated. Fortunately, the friar was himself in the camp. Although he was now the father provincial of the Franciscan order in New Spain, he had determined to accompany the expedition, in order to carry the gospel to the savages whose salvation had been made possible by his heroic journey of the preceding spring. The mutterings of suspicion and discontent among the men grew rapidly louder. Friar Marcos felt obliged to exhort them in a special sermon to keep up a good courage, and by his eloquence he succeeded in persuading them that all their labors would soon be well repaid.

From Chiametla the army resumed its march, procuring provisions from the Indians along the way. Mendoza stated, in 1547, that he took every precaution to prevent any injury or injustice being done to the Indians at the time of Coronado's departure, and that he stationed officials, especially appointed for this purpose, at convenient points on the road to Culiacan, who were ordered to procure the necessary provisions for the expedition. There are no means of telling how well this plan was carried into execution.


A day or two before Easter, March 28, 1540, the army approached Culiacan. The journey had occupied a little over a mouth, but when Coronado, from his lodging in the Cibola village of Granada, three months later, recalled the slow and tedious marches, the continual waiting for the lazy cattle and the heavily loaded baggage trains, and the repeated vexatious delays, we can hardly wonder that it seemed to him to have been a period of fourscore days' journey.

The town of San Miguel de Culiacan, in the spring of 1540, was one of the most prosperous in New Spain. Nuño de Guzman had founded the settlement some years before, and had placed Melchior Diaz in charge of it. The appointment was a most admirable one. Diaz was not of gentle birth, but he had established his right to a position of considerable power and responsibility by virtue of much natural ability. He was a hard worker and a skillful organizer and leader. He inspired confidence in his companions and followers, and always maintained the best of order and of diligence among those who were under his charge. Rarely does one meet with a man whose record for every position and every duty assigned to him shows such uniform and thorough efficiency. The settlement increased rapidly in size and in wealth, and when Coronado's force encamped in the surrounding fields, the citizens of the town insisted on entertaining in their own homes all of the gentlemen who





REGIS CASTELE INVETA



were with the expedition. The granaries of the place were filled with the surplus from the bountiful harvests of two preceding years, which sufficed to feed the whole army for three or four weeks, besides providing supplies sufficient for more than two months when the expedition resumed its march. These comfortable quarters and the abundant entertainment detained the general and his soldiers for some weeks. This was the outpost of Spanish civilization, and Coronado made sure that his arrangements were as complete as possible, both for the army and for the administration of New Galicia during his absence.

The soldiers, and especially the gentlemen among them, had started from Compostela with an abundant supply of luxurious furnishings and extra equipment. Many of them were receiving their first rough lessons in the art of campaigning, and the experiences along the way before reaching Culiacan had already changed many of their notions of comfort and ease. When the preparations for leaving Culiacan began, the citizens of the town received from their guests much of the clothing and other surplus baggage, which was left behind in order that the expedition might advance more rapidly, or that the animals might be loaded with provisions. Aside from what was given to the people of the place, much of the heavier camp equipage, with some of the superfluous property of the soldiers, was put on board a ship, the San Gabriel, which was waiting in the harbor of Culiacan. An additional supply of corn and other provisions also was furnished for the vessel by the generous citizeus.

THE EXPEDITION BY SEA UNDER ALARCON

A sea expedition, to cooperate with the land force, was a part of Mendoza's original plan. After the viceroy left Coronado, and probably while he was at Colima, on his way down the coast from Compostela, he completed the arrangements by appointing Hernando de Alarcon, his chamberlain according to Bernal Diaz, to command a fleet of two vessels. Alarcon was instructed to sail northward, following the coast as closely as possible. He was to keep near the army, and communicate with it at every opportunity, transporting the heavy baggage and holding himself ready at all times to render any assistance which Coronado might desire. Alarcon sailed May 9, 1540, probably from Acapulco.²

¹A note, almost as complicated as that which concerns the date of the army's departure, might be written regarding the length of the stay at Culiacan. Those who are curious can find the facte in Coronado's letter from Granada, in Caetaneda, and in the footnotes to the translation of the latter.

²The complete text of Alarcon's report was translated into Italian by Ramusio (vol. iii, fol. 363, ed. 1556), and the Spanish original is not known to exist. Herrera, however, gives an account which, from the close similarity to Ramusio's text and from the personality of the style, must have been copied from Alarcon's own narrative. The Ramusio text does not give the port of departure. Herrera says that the chips cailed from Acapulco. Castaneda implies that the start was made from La Natividad, but his information could hardly have been better than eccond hand. He may have known what the vicercy intended to do, when he bade the army furewell, two days north of Compostela. Alarcon reports that he put into the port of Santiago de Buena Esperanza, and as the only Santiago on the coast hereahout is south of La Natividad, which is on the coast of the district of Colima,

This port had been the seat of the shipbuilding operations of Cortes on the Pacific coast, and it is very probable that Alarcon's two ships were the same as those which the marquis claimed to have equipped for a projected expedition. Alarcon sailed north to Santiago, where he was obliged to stop, in order to refit his vessels and to replace some artillery and stores which had been thrown overboard from his companion ship during a storm. Thence he sailed to Aguaiauale, as Ramusio has it, the port of San Miguel de Culiacan. The army had already departed, and so Alarcon, after replenishing his store of provisions, added the San Gabriel to his fleet and continued his voyage. He followed the shore closely and explored many harbors "which the ships of the marquis had failed to observe," as he notes, but he nowhere succeeded in obtaining any news of the army of Coronado.

THE JOURNEY FROM CULIACAN TO CIBOLA

Melchior Diaz had met with so many difficulties in traveling through the country which the army was about to enter, on its march toward the Seven Cities, and the supply of food to be found there was everywhere so small, that Coronado decided to divide his force for this portion of the journey. He selected seventy-five or eighty horsemen, including his personal friends, and twenty-five or thirty foot soldiers. With these picked men, equipped for rapid marching, he hastened forward, clearing the way for the main body of the army, which was to follow more slowly, starting a fortnight after his own departure. With the footmen in the advance party were the four friars of the expedition, whose zealous eagerness to reach the unconverted natives of the Seven Cities was so great that they were willing to leave the main portion of the army without a spiritual guide. Fortunately for these followers, a broken leg compelled one of the brethren to remain behind. Coronado attempted to take some sheep with him, but these soon proved to be so great a hindrance that they were left at the river Yaquimi, in charge of four horsemen, who conducted them at a more moderate pace.

Leaving Culiacan on April 22, Coronado followed the coast, "bearing off to the left," as Mota Padilla says, by an extremely rough way, to the river Cinaloa. The configuration of the country made it necessary to follow up the valley of this stream until he could find a passage across the mountains to the course of the Yaquimi. He traveled alongside this stream for some distance, and then crossed to Sonora river.

H. H. Bancroft (North Mexican States, vol. i, p. 90) eays the fleet probably etarted from Acapulco. Bancroft does not mention Herrers, who is, I enppose, the conclusive authority. Gen. J. H. Simpson (Smithsonian Report for 1869, p. 315), accepted the start from La Natividad, and then identified this Santiago with the port of Compostela, which was well known under the name of Kalisco. The distance of Acapulco from Colima would explain the considerable lapse of time before Alaroon was ready to start.

¹Coronado's description of this portion of the route in the letter of Angust 3 is abbreviated, he says, hecause it was accompanied by a map. As this is lost, I am following here, as I shall do throughout the Introduction, Bandelier's identification of the route in his Historical Introduction, p. 10, and in his Final Report, part II, pp. 407-409. The itinerary of Jaramillo, confused and perplexing as it is, is the chief guide for the carlier part of the route. There is no attempt in this introductory narrative to repeat the details of the journey, when these may be obtained, much more satisfactorily, from the translation of the contemporary narratives which form the main portion of this memoir.

The Sonora was followed nearly to its source before a pass was discovered. On the northern side of the mountains he found a stream—the Nexpa, he calls it—which may have been either the Santa Cruz or the San Pedro of modern maps. The party followed down this river valley until they reached the edge of the wilderness, where, as Friar Marcos had described it to them, they found Chichilticalli.¹

Here the party camped for two days, which was as long as the general dared to delay, in order to rest the horses, who had begun to give out sometime before as a result of overloading, rough roads, and poor feed. The stock of provisions brought from Culiacan was already growing dangerously small, although the food supply had been eked out by the large cones or nuts of the pines of this country, which the soldiers found to be very good eating. The Indians who came to see him, told Coronado that the sea was ten days distant, and he expresses surprise, which Mr Bandelier has reëchoed, that Friar Marcos could have gone within sight of the sea from this part of the country.

Coronado entered the wilderness, the White Mountain Apache country of Arizona, on Saint John's eve, and in the quaint language of Hakluyt's translation of the general's letter, "to refresh our former trauailes, the first dayes we founde no grasse, but worser way of mountaines and badde passages."2 Coronado, following very nearly the line of the present road from Fort Apache to Gila river, proceeded until he came within sight of the first of the Seven Cities. The first few days of the march were very trying. The discouragement of the men increased with the difficulties of the way. The horses were tired, and the slow progress became slower, as horses and Indian carriers fell down and died. The corn was almost gone, and as a result of eating the fruits and herbs which they found along the way, a Spaniard and some of the servants were poisoned so badly that they died. The skull and horns of a great mountain goat, which were lying on the ground, filled the Europeans with wonder, but this was hardly a sign to inspire them with hopes of abundant food and gold. There were 30 leagues of this travailing before the party reached the borders of the inhabited country, where they found "fresh grass and many nutte and mulberrie trees."

The day following that on which they left the wilderness, the advance guard was met, in a peaceable manner, by four Indians. The Spaniards treated them most kindly, gave them beads and clothing, and "willed

¹This "Red House," in the Nahuatl tongue, has been identified with the Casa Grande ruins in Arizona ever since the revival of interest in Coronado's journey, which followed the explorations in the southwestern portion of the United States during the second quarter of the present century. Bandelier's study of the descriptions given by those who saw the "Red House" in 1539 and 1540, however, shows conclusively that the conditions at Casa Grande do not meet the requirements for Chichilticalli. Bandelier objects to Casa Grande because it is white, although he admits that it may once have been covered with the reddish paint of the Indians. This would suit Mota Padilla's explanation that the place was named from a house there which was daubed over with colored earth—almagre, as the natives called it. This is the Indian term for red ocher. Bandelier thinks that Coronado reached the edge of the wilderness, the White Mountain Apache reservation in Arizona, by way of San Pedro river and Arivaypa creek. This requires the location of Chichilticalli somewhere in the vicinity of the present Fort Grant, Arizona.

²Hakluyt, Voyagee, vol. iii, p. 375, ed. 1600.

them to return unto their city and bid them stay quiet in their houses fearing nothing." The general assured them that they need have no anxiety, because the newcomers had been sent by His Spanish Majesty, "to defend and ayde them."

THE CAPTURE OF THE SEVEN CITIES

The provisions brought from Culiacan or collected along the way were now exhausted, and as a sudden attack by the Indians, during the last night before their arrival at the cities, had assured the Spaniards of a hostile reception, it was necessary to proceed rapidly. The inhabitants of the first city had assembled in a great crowd, at some distance in front of the place, awaiting the approach of the strangers. While the army advanced, Garcia Lopez de Cardenas, who had been appointed to Samaniego's position as field-master, and Hernando Vermizzo, apparently one of the "good fellows" whose name Castañeda forgot, rode forward and summoned the Indians to surrender, in approved Castilian fashion, as His Majesty commanded always to be done. The natives had drawn some lines on the ground, doubtless similar to those which they still mark with sacred meal in their ceremonial dramatizations, and across these they refused to let the Spaniards pass, answering the summons with a shower of arrows. The soldiers begged for the command to attack, but Coronado restrained them as long as he could. When the influence of the friars was added to the pleas of the men-perhaps without waiting for the command or permission—the whole company uttered the Santiago, the sacred war cry of Saint James, against the infidels. and rushed upon the crowd of Indians, who turned and fled. Coronado quickly recalled his men from the pursuit, and ordered them to prepare for an assault on the city. The force was divided into attacking parties, which immediately advanced against the walls from all sides. The crossbowmen and harquebusiers, who were expected to drive the enemy back from the tops of the walls, were unable to accomplish anything, on account of their physical weakness and of accidents to their weapons. The natives showered arrows against the advancing foes, and as the Spaniards approached the walls, stones of all sizes were thrown upon them with skillful aim and practiced strength. The general, in his glittering armor, was the especial target of the defenders, and twice he was knocked to the ground by heavy rocks. headpiece and the devotion of his companions saved him from serious injury, although his bruises confined him to the camp for several days. The courage and military skill of the white men, weak and tired as they were, proved too much for the Indians, who deserted their homes after a fierce, but not protracted, resistance. Most of the Spaniards had received many hard knocks, and Aganiez Suarez-possibly another of the gentlemen forgotten by Castañeda-was severely wounded by arrows, as were also three foot soldiers.

The Indians had been driven from the main portion of the town, and with this success the Spaniards were satisfied. Food—"that which we

.





MERCATOR, 1587

needed a great deal more than gold or silver," writes one member of the victorious force—was found in the rooms already secured. The Spaniards fortified themselves, stationed guards, and rested. During the night, the Indians, who had retired to the wings of the main building after the conflict, packed up what goods they could, and left the Spaniards in undisputed possession of the whole place.

The mystery of the Seven Cities was revealed at last. The Spanish conquerors had reached their goal. July 7, 1540, white men for the first time entered one of the communal villages of stone and mud, inhabited by the Zuñi Indians of New Mexico. Granada was the name which the Spaniards gave to the first village—the Indian Hawikuh—in honor of the viceroy to whose birthplace they say it bore a fancied resemblance. Here they found, besides plenty of corn, beans and fowls, better than those of New Spain, and salt, "the best and whitest I have seen in all my life," writes one of those who had helped to win the town. But even the abundance of food could not wholly satisfy the men whose toilsome march of more than four months had been lightened by dreams of a golden haven. Friar Marcos was there to see the realization of the visions which the zealous sermons of his brethren and the prolific ardor of rumor and of common talk had raised from his truthful report. One does not wonder that he eagerly accepted the earliest opportunity of returning to New Spain, to escape from the not merely muttered complaints and upbraidings, in expressing which the general was chief.2

THE EXPLORATION OF THE COUNTRY

THE SPANIARDS AT ZUÑI

Some of the inhabitants of Hawikuh-Granada returned to the village, bringing gifts, while Coronado was recovering from his wounds. The general faithfully exhorted them to become Christians and to submit themselves to the sovereign over-lordship of His Majesty the Spanish

¹ Hawikuh, near Ojo Caliente, was the first village captured by the Spaniards, as Bandelier has shown in his Contributions, p. 166, and Documentary History of Zuūi, p. 29. The definite location of this village is an important point, and the problem of its site was one over which a great deal of argument had been wasted before Mr Bandelier published the results of his critical study of the southwestern country, undertskeu under the auspices of the Archæological Institute of America. It was under the impetue of the friendly guidance and careful ecrutiny of results by Professor Henry W. Haynes and the other members of the Institute that Mr Bandelier has done his best work. It is unfortunate that he did not use the letter which Coronado wrote from Granada-Hawikuh, August 3, 1540, which is the only official account of the march from Culiacan to Zuūi. The fact that Bandelier's results stand the tests surplied by this letter is the best proof of the exactness and accuracy of his work. (This note was written before the appearance of Mr Bandelier's Gilded Man, in which he states that Kiakima, instead of Hawikuh, is the Granada of Coronado. Mr F. W. Hodge, in an exhaustive paper on The First Discovered City of Cibola (American Anthropologiet, Washington, April, 1895), has proved conclusively that Mr Bandelier's earlier position was the correct one.)

² Marcos returned to Mexico with Juan de Gallego, who left Cibola-Zuñi eoon after August 3. Bandelier, in hie article on the friare, in the American Catholic Quarterly Review, vol. xv, p. 551, says that "the obvioue reason" for Marcos's return "was the feeble health of the friar. Hardship and physical suffering had nearly paralyzed the hody of the already aged man. He never recovered his vigor, and died at Mexico, after having in vain sought relief in the delightful climate of Jalapa, in the year 1558"—seventeen years later.

King. The interview failed to reassure the natives, for they packed all their provisions and property on the following day, and with their wives and children abandoned the villages in the valley and withdrew to their stronghold, the secure fastness on top of Taaiyalone or Thunder mountain.

As soon as he was able, Coronado visited the other villages of Cibola-Zuñi, observing the country carefully. He reassured the few Indians whom he found still living in the valley, and after some hesitation on their part succeeded in persuading the chiefs to come down from the mesa and talk with him. He urged them to return to their homes below, but without success. He was more fortunate in obtaining information regarding the surrounding country, which was of much use to him in directing further exploration. Then as now the rule held good that the Indians are much more likely to tell the truth when giving information about their neighbors than about themselves.

THE DISCOVERY OF TUSAYAN AND THE GRAND CANYON

A group of seven villages, similar to those at Cibola, was reported to be situated toward the west, "the chief of the towns whereof they have knowledge." Tucano was the name given to these, according to Ramusio's version of Coronado's letter, and it is not difficult to see in this name that of Tusayan, the Hopi or Moki settlements in north-eastern Arizona.

As soon as everything was quiet in the Cibola country, about the middle of July, Don Pedro de Tovar was ordered to take a few horsemen and his company of footmen and visit this district. Don Pedro spent several days in the Tusayan villages, and after he had convinced the people of his peaceable designs, questioned them regarding the country farther west. Returning to the camp at Cibola within the thirty days to which his commission was limited, Tovar reported that the country contained nothing to attract the Spaniards. The houses, however, were better than those at Cibola. But he had heard stories of a mighty river and of giant peoples living toward the west, and so Don Garcia Lopez de Cardenas was instructed to go and verify these reports. Cardenas started, perhaps on August 25. He had authority for eighty days, and within this term he succeeded in reaching the Grand canyon of Colorado river, which baffled his most agile companions in their efforts to descend to the water or to discover some means of crossing to the opposite side. He returned with only the story of this hopeless barrier to exploration westward.

THE RIO GRANDE AND THE GREAT PLAINS

The first expedition toward the east was sent out August 29 in charge of Don Hernando de Alvarado. Passing the rock of Acuco or Acoma—always a source of admiration—Alvarado reached the village and river of Tiguex—the Rio Grande—on September 7. Some time was spent in

visiting the villages situated along the stream. The headquarters of the party were at Tiguex, at or near the site of the present town of Bernalillo, and here a list was drawn up and sent to the general giving the names of eighty villages of which he had learned from the natives of this place. At the same time Alvarado reported that these villages were the best that had yet been found, and advised that the winter quarters for the whole force should be established in this district. He then proceeded to Cicuye or Pecos, the most eastern of the walled villages, and from there crossed the mountains to the buffalo plains. Finding a stream which flowed toward the southeast—the Canadian river, perhaps—he followed its course for a hundred leagues or more. Many of the "humpback oxen" were seen, of which some of the men may have remembered Cabeza de Vaca's description.

On his return, Alvarado found the army-master, Garcia Lopez de Cardenas, at Tiguex, arranging winter quarters sufficient to accommodate the whole force in this region. Coronado, who had made a trip to examine the villages farther south, along the Rio Grande, soon joined his lieutenants, leaving only a small force at Cibola to maintain the post. The whole of the advance party was now in Tiguex, and orders had been left at Cibola for the main body to proceed to the eastern settlements so soon as they should arrive from Cuhacan and Corazones.

THE MARCH OF THE ARMY FROM CULIACAN TO TIGUEX

The main portion of the army remained at Culiacan, under the command of Don Tristan de Arellano, when the general started for Cibola with his small party of companions. The soldiers completed the work of loading the San Gabriel with their surplus equipment and with provisions, and busied themselves about the town for a fortnight after the departure of their general. Some time between the first and middle of May, the army started to follow the route of the advance party. The whole force marched on foot, carrying their lances and other weapons, in order that the horses and other beasts, numbering more than six hundred, might all be loaded with provisions. It had taken Coronado and his party of horsemen, eager to push on toward their destination, more than a month to make the journey to Corazones or Hearts valley. We can only guess how much longer it took the slowly marching army to cover this first half of the distance to Cibola. The orders which the general had left with Arellano were that he should

JAlvarado's official report is probably the paper known as the Relacion de lo que. . . Alvarado y Frsy Joan de Padilla descubrieron en demanda de la mar del Snr, which is translated herein. The title, evidently the work of some later editor, is a misnomer so far as the Mar del Sur is concerned, for thie—the Pacific ocean—was west, and Alvarado's explorations were toward the east. This short report is of considerable value, but it is known only through a copy, lacking the list of villages which should have accompanied it. Mañoz judged that it was a contemporary official copy, which did not commend itself to that great collector and student of Spanish Americana. There is nothing about the doomnent to show the century or the region to which it relates, so that one of Hubert H. Bancroft's ecribes was misled into making a short abstract of it for his Central America, vol. ii, p. 185, as giving an account of an otherwise unknown expedition starting from another Granada, on the northern shore of Lake Nicaragua.

take the army to this valley, where a good store of provisions had been found by Melchior Diaz, and there wait for further instructions. Coronado promised to send for his soldiers as soon as he was sure that there was a country of the Seven Cities for them to conquer and settle.

In the valley of Corazones, which had been given its name by Cabeza de Vaca because the natives at this place offered him the hearts of animals for food, Arellano kept the soldiers busy by building a town on Suya river, naming it San Hieronimo de los Corazones—Saint Jerome of the Hearts. A small force was sent down the river to the seacoast, under the command of Don Rodrigo Maldonado, in the hope of communicating with the ships of Alarcon. Maldonado found neither signs nor news of the fleet, but he discovered a tribe of Indian "giants," one of whom accompanied the party back to the camp, where the soldiers were filled with amazement at his size and strength.

Thus the time passed until early in September, when Melchior Diaz and Juan Gallego brought the expected orders from the general. Gallego, who carried the letter which Coronado had written from Granada-Hawikuh on August 3, with the map and the exhibits of the country which it mentions, continued on to Mexico. He was accompanied by Friar Marcos. Diaz had been directed to stay in the new town of San Hieronimo, to maintain this post and to open communication with the seacoast. He selected seventy or eighty men—those least fitted for the hardships and struggles of exploration and conquest—who remained to settle the new town and to make an expedition toward the coast. The remainder of the army prepared to rejoin their general at Cibola, and by the middle of September the start was made.

After a long, rough march, in which little occurred to break the daily monotony, the soldiers reached the pueblo settlements. The bad weather had already begun, but the men were eager to continue their journey in spite of the snow and the fierce, cold winds. After a short rest, the force proceeded to Tiguex, where comfortable quarters were awaiting them, and in these they quickly settled for the winter.

THE WINTER OF 1540-1541 ALONG THE RIO GRANDE

THE INDIAN REVOLT

The first winter spent by white men in the pueblos of New Mexico was a severe one. Fortunately for the strangers, however, they were comfortably domiciled in the best houses of the country, in which the owners had left a plentiful supply of food, and this was supplemented by the livestock brought from New Spain.

During the late autumn the Indians assumed a hostile attitude toward their visitors, and were reduced to peaceful inactivity only after a protracted struggle, which greatly aggravated the conquerors. The Spanish story of this revolt is clear—that the Indians suddenly surprised the Europeans by attacking the horses and mules of the army, killing or driving off a number of them, after which the natives col-

NORTHERN HALF OF DE BRY'S "AMERICA SIVE NOVUS ORBIS," 1596

lected their fighting force into two of the strongest villages, from one of which they were able to defy the soldiers until thirst compelled them to abandon the stronghold. The defenders attempted to escape by stealth, but the sentries of the besieging force discovered them and aroused the camp. Many of the Indians were killed by the soldiers during the flight which followed, while others perished in the icy waters of the Rio Grande. During an attack on the second village, a few of the Spaniards who had succeeded in making their way to the highest portion of the buildings, escaped from their perilous position by inducing the native warriors to surrender. The Indians received an ample promise of protection and safety, but the captain of the attacking party was not informed of this, and in obedience to the general's orders that no prisoners should be taken, he directed that the captives should be burned as a warning to the neighboring tribes. This affair is a terrible blot on the record of the expedition and of those who composed it. In condemning it most severely, however, English readers should remember that they are only repeating the condemnations which were uttered by most of the men of rank who witnessed it, which were repeated in New Spain and in old Spain, and which greeted the commander when he led his expedition back to Mexico, to receive the cold welcome of the viceroy.

The Spaniards have told us only one side of the story of what was happening along the Rio Grande in the fall of 1540. The other side will probably never be heard, for it disappeared with the traditions of the Indian villagers. Without pretending to supply the loss, it is at least possible to suggest that the preparations by which the army-master procured the excellent accommodations for the force must have appeared very differently to the people in whose homes Cardenas housed the soldiers, and to those who passed the winter in these snug quarters. Castañeda preserved one or two interesting details which are as significant as is the striking fact that the peaceful natives who entertained Alvarado most freely in September were the leaders of the rebellion three months later.

As soon as Coronado's men had completed the reduction of the refractory natives, and the whole country had been overawed by the terrible punishment, the general undertook to recase blish peaceful relations and confident intercourse between his tamp and the surrounding villages. The Indians seem to have been ready to meet him almost half-way, although it is hardly surprising to find traces of an underlying suspicion, and a readiness for treacherous retaliation.

THE STORIES ABOUT QUIVIRA

While this reconciliation was being effected, Coronado heard from one of the plains Indians, held as a slave in the village of Cicuye

¹ Castañeda says that this Indian accompanied Alvarado on the first visit to the buffalo plains, and this may be true without disturbing the statement above.

or Pecos, the stories about Quivira, which were to add so much to the geographic extent of the expedition. When the Spaniards were about to kill this Indian—"The Turk," they called him —he told them that his masters, the people of Cicuye, had induced him to lead the strangers away to the pathless plains, where water was scarce and corn was unknown, to perish there, or, if ever they should succeed in finding the way back to the village settlements, tired and weak, to fall an easy prey to their enemies.

This plan was shrewdly conceived, and it very nearly succeeded. There is little reason why we should doubt the truth of the confession, made when the Indian could scarcely have hoped to save his life, and it affords an easy explanation of the way in which the exaggerated stories of Quivira originated and expanded. The Turk may have accompanied Alvarado on the first visit to the great plains, and he doubtless told the white men about his distant home and the roving life on the prairies. It was later, when the Spaniards began to question him about nations and rulers, gold and treasures, that he received, perhaps from the Spaniards themselves, the hints which led him to tell them what they were rejoiced to hear, and to develop the fanciful pictures which appealed so forcibly to all the desires of his hearers. The Turk, we can not doubt, told the Spaniards many things which were not true. But in trying to trace these early dealings of Europeans with the American aborigines, we must never forget how much may be explained by the possibilities of misinterpretation on the part of the white men, who so often heard of what they wished to find, and who learned, very gradually and in the end imperfectly, to understand only a few of the native languages and dialects. And besides this, the record of their observations, on which the students of today have to depend, was made in a language which knew nothing of the things which it was trying to describe. Much of what the Turk said was very likely true the first time he said it, although the memories of home were heightened, no doubt, by absence and distance. Moreover, Castañeda, who is the chief source for the stories of gold and lordly kings which are said to have been told by the Turk, in all probability did not know anything more than the reports of what the Turk was telling to the superior officers, which were passed about among the common foot soldiers.2 The present narrative has already shown the wonderful power of gossip, and when it is gossip recorded twenty years afterward, we may properly be cautious in believing it.

Coronado wrote to the King from Tiguex, on April 20, 1541, as he says in his next letter, that of October 20. The April letter, written just before the start for Quivira, must have contained a full and official account of all that had been learned in regard to the country toward

¹He was called "The Turk" hecause the Spaniards thought that he looked like one. Bandolier, in American Catholic Quarterly Review, vol. xv, p. 555, thinks this was due to the manner in which he wore his hair, characteristic of certain branches of the Pawnee.

 $^{^2}$ This probability is greatly strengthened by Mota Padllla's statement in relation to the Turk and Quivira, quoted in connection with Castañeda's narrative.

the east, as well as more reliable details than we now possess, of what had happened during the preceding fall and winter. But this April letter, which was an acknowledgment and answer to one from Charles V, dated in Madrid, June 11, 1540, has not been found by modern students. When the reply was dispatched, the messenger-probably Juan Gallego, who had perhaps brought the Emperor's letter from Mexico-was accompanied by Pedro de Tovar, who was going back to Corazones valley for reinforcements. Many mishaps had befallen the town of San Hieronimo during the year, and when the messengers arrived there they found it half deserted. Leaving Don Pedro here. Gallego hastened to Mexico, where he raised a small body of recruits. He was leading these men, whose number had been increased by some stragglers and deserters from the original force whom he picked up at Culiacan, toward Cibola and Quivira, when he met the expedition returning to New Spain. It was during this, probably his fifth trip over the road from Mexico to our New Mexico, that he performed the deeds of valor which Castañeda so enthusiastically recounts at the very end of his book.

THE JOURNEY ACROSS THE BUFFALO PLAINS

April 23, 1541, Coronado left the Tiguex country and marched toward the northeast, to the plains where lay the rich land of Quivira. Every member of the army accompanied the general, for no one was willing to be left behind when such glorious prospects of fame and fortune lay before them. A few of the officers suggested the wisdom of verifying these Indian tales in some measure before setting the whole force in motion and abandoning their only sure base of supplies. It seems as if there must have been other reasons influencing Coronado beyond those revealed in Castañeda's narrative; but, if so, we do not know what they were. The fear lest he might fail to accomplish any of the things which had been hoped for, the absence of results on which to base a justification for all the expense and labor, the thought of what would await him if he should return empty handed, are perhaps enough to account for the determination to risk everything and to allow no possible lack of zeal or of strength to interfere with the realization of the hopes inspired by the stories of Quivira.

Guided by the Turk, the army proceeded to Cicuye, and in nine days more they reached the buffalo plains. Here began the long march which was to be without any guiding landmarks. Just where, or how, or how far the Spaniards went, I can not pretend to say. After a month and more of marching—very likely just thirty-five days—their patience became exhausted. A second native of the plains, who accompanied the Spaniards from the pueblo country, had declared from the first that the Turk was lying, but this had not made them trust the latter any less. When, however, the Indians whom they found living among the buffalo herds began to contradict the stories of their guide, suspicion was aroused. The Turk, after much persuasive cross-questioning,

was at last induced to confess that he had lied. Quivira, he still insisted, existed, though it was not as he had described it. From the natives of the plains they learned that there were no settlements toward the east, the direction in which they had been traveling, but that toward the north, another good month's journey distant, there were permanent settlements. The corn which the soldiers had brought from Tiguex was almost gone, while the horses were tired and weak from the constant marching and buffalo chasing, with only grass for food. It was clearly impossible for the whole force to attempt this further journey, with the uncertain prospect of finding native tribes like those they had already seen as the only incentive. The general held a council of his officers and friends, and decided to select 30 of the best equipped horsemen. who should go with him and attempt to verify the new information.

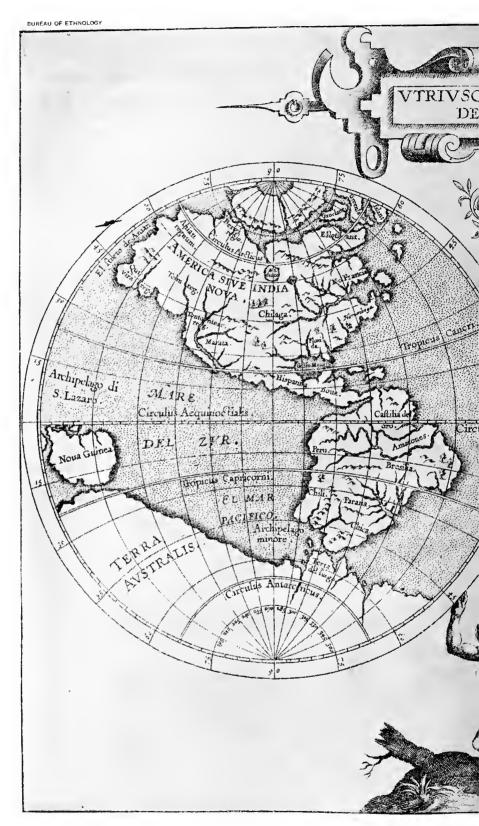
After Coronado had chosen his companions, the rest of the force was sent back to Tiguex, as Castañeda relates. The Indians whom they met on the plains furnished guides, who led the soldiers to the Pueblo settlements by a more direct route than that which the Turk had taken. But the marches were short and slow, so that it was the middle of July before they were again encamped alongside the Rio Grande. So far as is known, nothing of interest happened while they were waiting there for the return of the general.

Coronado and his companion horsemen followed the compass needle for forty-two days after leaving the main force, or, as he writes, "after traveling across these deserts for seventy-seven days in all," they reached the country of Quivira. Here he found some people who lived in permanent settlements and raised a little corn, but whose sustenance came mainly from the buffalo herds, which they hunted at regular seasons, instead of continuously as the plains Indians encountered previously had done.

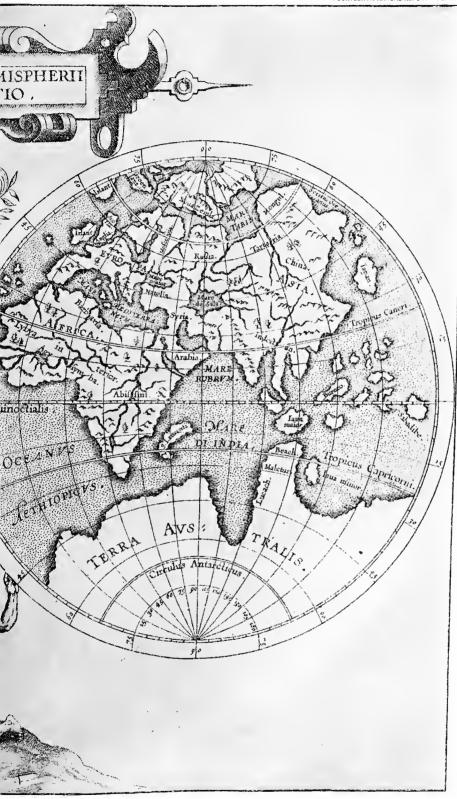
Twenty-five days were spent among the villages at Quivira, so that Jaramillo, one of the party, doubtless remembered correctly when he said that they were there after the middle of August.² There was

^{&#}x27;The Spaniarde had already observed two distinct branches of these pure uomade, whom they knew as Querechos and Teyas. Bandelier, in his Final Report, vol. i. p. 179, identified the Querechos with the Apaches of the plains, but later investigation by Mr James Mooney shows that Querecho is an old Comanche uame of the Toukawa of western central Texas (Hodge, Early Navajo and Apache, Am. Anthropelegist, Washington, July, 1895, vol. iii, p. 235). I am unable to find any single tribal group among the Indians whom we know which can be identified with the Teyas, unless, as Mr Hodge has suggested, they may have been the Cemanche, who reamed the plains from Yellowstone Park to Durange, Mexico.

² I am inclined, also, to believe Jaramillo's statement that the day's marches on the journey to Quivira were short ones. But when he writes that the journey occupied "more than thirty days, or almost thirty days' journey, although not leng day's marches,"—seguimos unestro viaje... más de treinta dlas ú casi troiuta dias do camino, aunque no de jornadas grandes—and again, that they decided to return "because it was already nearly the beginning of winter,... and lest the winter might prevent the return,"—noe paresció á todos, que puos que hera ya casi la hoca del inhierno, porque si me acuerdo hien, jera media y más de Agosto, y por ser pocos pera inhernar allí,... y porque el invierno no nos cerrase los caminos de nieves y rios que no nos dexessen pasar (Pacheco y Cardeuas, Doc. de Iudias, vol. xiv, pp. 312, 314)—we exporience some of the difficulties which make it hard to analyse the captain's recollections critically and satisfactorily.



WYTFLIET'S "VTRIVE



DELINEATIO," 1597

nothing here except a piece of copper hanging from the neck of a chief, and a piece of gold which one of the Spaniards was suspected of having given to the natives, which gave any promise of mineral wealth, and so Coronado determined to rejoin his main force. Although they had found no treasures, the explorers were fully aware of the agricultural advantages of this country, and of the possibilities for profitable farming, if only some market for the produce could be found.

Students of the Coronado expedition have very generally accepted the location of Quivira proposed by General Simpson, who put the northern point reached by Coronado somewhere in the eastern half of the border country of Kansas and Nebraska. If we take into account the expeditions which visited the outer limits of the Quivira settlements, this is not inconsistent with Bandelier's location of the main seat of these Indians "in northeastern Kansas, beyond the Arkansas river, and more than 100 miles northeast of Great Bend."

It is impossible to ignore the question of the route taken by Coronado across the great plains, although the details chiefly concern local historians. The Spanish travelers spent the summer of 1541 on the prairies west of the Mississippi and south of the Missouri. They left descriptions of these plains, and of the people and animals inhabiting them, which are of as great interest and value as any which have since been written. Fortunately it is not of especial importance for us to know the exact section of the prairies to which various parts of the descriptions refer.

From Cicuye, the Pecos pueblo, Coronado marched northeast until he crossed Canadian river, probably a little to the east of the present river and settlement of Mora.² This was about the 1st of May, 1541. From this point General Simpson, whose intimate knowledge of the surface of the country thirty-five years ago makes his map of the route across the plains most valuable, carried the line of march nearly north, to a point halfway between Canadian and Arkansas rivers. Then it turned east, or a trifle north of east, until it reached one of the tributaries of the Arkansas, about 50 miles or so west of Wichita, Kansas. The army returned by a direct route to Cicuye or Pecos river, striking that stream nearly east of Bernalillo-Tiguex, while Coronado proceeded due north to Quivira on the Kansas-Nebraska boundary.

Mr Bandelier has traced a route for the march across the plains which corresponds with the statements of the contemporary narratives somewhat more closely than does that of General Simpson.³ Crossing

¹ Final Report, vol. i, p. 170.

²¹ bid., vol. 1, p. 178.

³Bandelier's hest discussion of the route is in his article on Fray Juan de Padilla, in the American Catholio Quarterly Review, vol. xv, p. 551. The Gilded Mau also contains an outline of the probable route. An element in his calculation, to which he gives much prominence, is the tendency of one who is lost to wander always toward the right. This is strongly emphasized in the Gilded Mau; but it can, I think, hardly merit the importance which he gives to it. The emphasis appears, however, much more in Bandelier's words than in his results. I can not see that there is anything to show that the Indian guides ever really lost their reckoning.

Canadian river by a bridge, just south of where Mora river enters it, the Spaniards, according to Bandelier, marched toward the northeast for ten days, until they met the first of the plains Indians, the Querecho or Tonkawa. Thence they turned almost directly toward the rising sun. Bandelier thinks that they very soon found out that the guides had lost their reckoning, which presumably means that it became evident that there was some difference of opinion among the Indians. After marching eastward for thirty-five days or so, the Spaniards halted on the banks of a stream which flowed in the bottom of a broad and deep ravine. Here it was computed that they had already traveled 250 leagues-650 miles-from Tiguex. They had crossed no other large river since leaving the bridge over the Canadian, and as the route had been south of east, as is distinctly stated by one member of the force, they had probably reached the Canadian again. There is a reference to crossing what may have been the North Fork of the Canadian, in which case the army would now be on the north bank of the main river, below the junction of the two forks, in the eastern part of Indian Territory. Here they divided. The Teya guides conducted the main force directly back to the Rio Grande settlements. Coronado went due north, and a month later he reached a larger river. He crossed to the north bank of this stream, and then followed its course for several days, the direction being northeast. This river, manifestly, must be the Arkansas, which makes a sharp turn toward the northeast at the Great Bend, east of Fort Dodge, flowing in that direction for 75 miles. Jaramillo states that they followed the current of the river. As he approached the settled country, Coronado turned toward the north and found Quivira, in northeastern Kansas, not far south of the Nebraska boundary.1

The two texts of the Relacion del Suceso differ on a vital point;² but in spite of this fact, I am inclined to accept the evidence of this anonymous document as the most reliable testimony concerning the direction of the army's march. According to this, the Spaniards traveled

¹Bandelier accounts for sixty-seven days of short marches and occasional delays between the aeparation of the force on Canadian river and the arrival at Quivira. It may be that the aoventy seven days of desert marching which Coronado mentions in his letter of October 20, 1541, refers to this part of the journey, instead of to the whole of the journey from the bridge (near Mora on the Canadian) to Quivira. But the number sixty-seven originated in a blunder of Ternaux-Compana, who substituted it for seventy-seven, in translating this letter. The mistake evidently influenced Bandelier to extend the journey over more time than it really took. But this need not affect his results materially, if we extend the amount of ground covered by each day's march and omit numerous halts, which were very unlikely, considering the condition of his party and the desire to solve the mystery of Quivira. If the Spaniards crossed the Arkansas somewhere below Fort Dodge, and followed it until the river turns toward the southeast, Quivira can hardly have been east of the middle part of the state of Kanaaa. It was much more probably somewhere between the main forks of Kanaaa river, in the central part of that state. Bandelier agems to have abandoned his documents as he approached the goal, and to have transported Coronado across several branches of Kansas river, in order to fill out his sixty-seven days—which should have been seventy seven—and perhaps to reach the region fixed on by previous conceptions of the limit of exploration. He may have realized that the difficulty in his explanation of the route was that it required a reduction of about one fourth of the distance covered by the army in the eastward march, as plotted by General Simpson. This can be accounted for by the wandering path which the army followed. ² See the note at the end of the translation.

due east across the plains for 100 leagues—265 miles1—and then 50 leagues either south or southeast. The latter is the reading I should prefer to adopt, because it accommodates the other details somewhat better. This took them to the point of separation, which can hardly have been south of Red river, and was much more likely somewhere along the North Fork of the Canadian, not far above its junction with the main stream. From this point the army returned due west to Pecos river, while Coronado rode north "by the needle." From these premises, which are broad enough to be safe, I should be inclined to doubt if Coronado went much beyond the south branch of Kansas river, if he even reached that stream. Coronado probably spent more days on his march than General Simpson allowed for, but I do not think that he traveled nearly so far as General Simpson supposed. Coronado also returned to Cicuye by a direct route, which was about two-thirds as long as that of the outward march. The distances given for various portions of the journey have a real value, because each day's march was paced off by a soldier detailed for the purpose, who carefully recorded the distance covered.

THE WINTER OF 1541-1542

By October 20, 1541, Coronado was back in Tiguex, writing his report to the King, in which he expressed his anxiety lest the failure to discover anything of immediate material profit might react unfavorably on his own prospects. Letters and dispatches from Mexico and Spain were awaiting him at Tiguex. One of these informed Don Garcia Lopez de Cardenas of the death of his brother, by which he became heir to the family estates. Cardenas had broken his arm on the plains, and this injury was still troubling him when he received permission to return to New Spain. He was accompanied by the messengers carrying letters to the viceroy and by ten or twelve other invalids, "not one of whom could have done any fighting." The party had no trouble, however, until they reached Suya, in Corazones valley, the settlement which had taken the place of San Hieronimo. Pedro de Tovar had reduced the already feeble garrison at the latter post by half, when he took away the reinforcements six months before. The town had been much weakened by desertions, as well as by the loss of its commander, the invaluable Melchior Diaz, before this. The Indians quickly discerned the condition of the town, and its defenders were unable to maintain friendly relations with the surrounding tribes. When Cardenas reached the place, he found everything burned to the ground, and the bodies of Spaniards, Indians, and horses lying about. Indeed, he seems barely to have saved the invalids accompanying him from being added to the number of the massacred. The party succeeded in making its way to Cibola in safety, and from there they returned to Tiguex, where they found the general seriously ill. By this time the winter was

¹ The Spanish (judicial) league was equivalent to 2.63 statute miles.

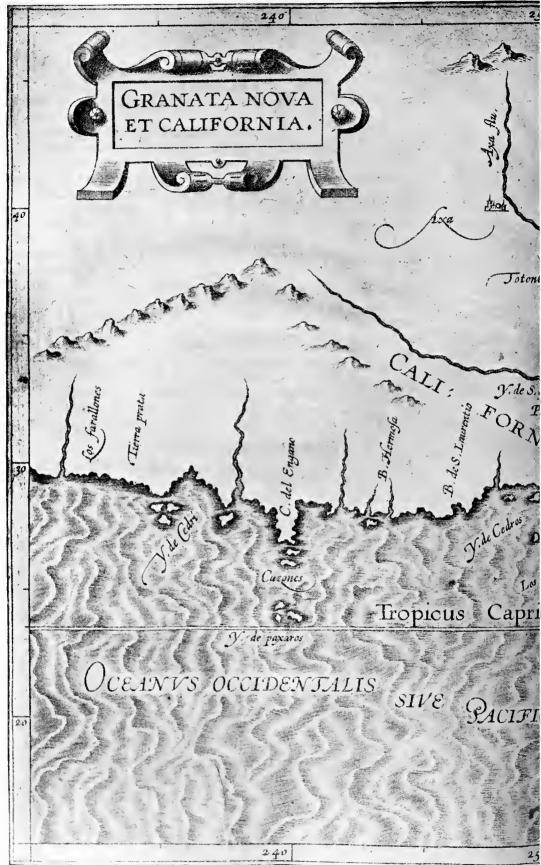
fairly begun, but the season, fortunately, was much less severe than the preceding one.

Two parties formed in the Spanish camp at Tiguex during the winter of 1541-42. The men who had seen Quivira can hardly have brought back from there much hope of finding gold or other treasure by further explorations in that country. But there were many who had not been there, who were unwilling to give up the ideas which had been formed during the preceding months. When the general parted from his army on the plains, he may have promised that he would return and lead the whole force to this land, if only it should prove to be such as their inclination pictured it. Many persisted in the belief that a more thorough exploration would discover some of the things about which they thought the Turk had told them. On the other hand, there were many besides the leader who were tired of this life of hardship, which had not even afforded the attractions of adventure and serious conflict. Few of them, doubtless, had wives and estates waiting to welcome them home, like their fortunate general, but most of the gentlemen, surely, were looking forward to the time when they could win wealth and glory, with which to return to old Spain, and add new luster to their family name. Castañeda gives a soldier's gossip of the intriguing and persuading which resulted in the abandonment of the Pueblo country, and Mota Padilla seems to support the main points in his story.

THE FRIARS REMAIN IN THE COUNTRY

When it was determined that the army should return to Mexico, the friars who had accompanied the expedition 1 resolved to remain in the newly discovered regions and continue their labors among the people there. Friar Juan de Padilla was the leader of the three missionaries. Younger and more vigorous than his brethren, he had from the first been the most active in constantly maintaining the oversight and discipline of the church. He was with Tovar when the Tusayan country on the west was discovered, and with Alvarado during the first visit to the Rio Grande and the buffalo plains on the east. When Coronado and his companion horsemen visited the plains of Kansas, Friar Juan de Padilla went with him on foot. His brief experience in the Quivira country led him to decide to go back to that district, when Coronado was preparing to return to New Spain. If the Indians who guided Coronado from Quivira to Cicuye remained in the pueblo country during the winter, Padilla probably returned with them to their homes. He was accompanied by Andres Docampo, a Portuguese, mounted on a mare according to most accounts, besides five Indians, negroes or halfbloods, two "donados" or lay brethren, Indians engaged in the church service, who came from Michoacan and were named Lucas and Sebastian. a mestizo or half-blood boy and two other servants from Mexico.

¹ Castañeda implies that Friar Antonio Victoria, who broke his leg near Culiacan, accompanied the maio force on its march to Cibola. This is the last heard of him, and it is much more probable that he remained in New Galicia.





The friar was successful in his labors until he endeavored to enlarge the sphere of his influence, when the jealousy, or possibly the cupidity, of the Indians led them to kill him, rather than permit the transference to some other tribe of the blessings which he had brought to them.¹

Friar Juau de la Cruz is not mentioned by Castañeda nor by Jaramillo, but Mendieta and Mota Padilla are very clear in their accounts of him. He was an older man than the others, and had been engaged in missionary work among the natives of the Jalisco country before he joined this expedition. Coronado left him at Tiguex, where he was killed, according to Mota Padilla. The date, in the martyrologies, is November 25, 1542. Many natives of the Mexican provinces stayed in the Pueblo country when Coronado abandoned it. Some of these were still at Cibola when Antonio de Espejo visited it in 1583, while others doubtless made their way back to their old homes in New Spain, and they may have brought the information about the death of Friar Juan.

Friar Luis Descalona, or de Ubeda as Mota Padilla calls him, was a lay brother, who selected Cicuye or Pecos as the seat of his labors in New Mexico. Neither the Spanish chronicles nor the Indian traditions which Mr Bandelier was able to obtain give any hint as to his fate or the results of his devotion to the cause of Christianity.

THE RETURN TO NEW SPAIN

The army started on its return from Tiguex to Cibola and thence to Culiacan and Mexico early in the spring of 1542. The march was without interruption or diversion. As the soldiers reentered New Galicia and found themselves once more among settlements of their own race, beyond the reach of hostile natives, the ranks dwindled rapidly. The men stopped to rest and to recruit their strength at every opportunity, and it was only with the greatest difficulty that Coronado was able to keep together the semblance of a force with which to make his entry into the City of Mexico. Here he presented his personal report to the viceroy. He had little to tell which could interest the disappointed Mendoza, who had drawn so heavily on the royal treasure box two years before to furnish those who formed the expedition with everything that they might need. Besides the loss in his personal estate, there was this use of the royal funds which had to be accounted for to the

¹Vetancurt, in the Menologia, gives the date of the martyrdom of Fray Juan de Padilla as November 30, 1544, and I see no reason to prefer the more general statements of Jaramillo, Castañeda, and Mota Padilla, which seem to imply that it took place in 1542. Docampo and the other companions of the friar brought the news to Mexico. They must have returned some time previous to 1552, for Gomara mentions their arrival in Tampico, on the Mexican gulf, in his Conquista de Mexico published in that year. Herrera and Gomara say that the fugitives had heen captured by Indians and detained as slaves for ten months. These historians state also that a dog accompanied the fugitives. Further mention of dogs in connection with the Coronado expedition is in the stories of one accompanying Estevan which Alaroon heard along Colorado river, also in the account of the death of Melchior Diaz, and in the reference by Castañeda to the use of these animals as beaste of burden by certain plains tribes.

Mendieta and Vetancurt say that, of the two donados, Schastian died soon after his return, and the other lived long as a missionary among the Zacatecas.

officials in Spain. It is the best proof of the strength of Mendoza's able and economical administration that no opposition ever succeeded in influencing the home government against him, and that the failure of this expedition, with the attendant circumstances, furnished the most serious charge which those who had displayed hostility toward him were able to produce.

When Coronado reached the City of Mexico, "very sad and very weary, completely worn out and shamefaced," Suarez de Peralta was a boy on the streets. We catch a glimpse of him in the front rows of a crowd watching an execution, this same winter of 1542-43, and we may be sure that he saw all that was going on, and that he picked up and treasured the gossip of the city. His recollections give a vivid picture of the return of the expedition, when Coronado "came to kiss the hand of the viceroy and did not receive so good a reception as he would have liked, for he found him very sad." For many days after the general reached the city the men who had followed him came straggling in, all of them worn out with their toils, clothed in the skins of animals, and showing the marks of their misfortunes and sufferings. "The country had been very joyous when the news of the discovery of the Seven Cities spread abroad, and this was now supplanted by the greatest sadness on the part of all, for many had lost their friends and their fortunes, since those who remained behind had entered into partnerships with those who went, mortgaging their estates and their property in order to procure a share in what was to be gained, and drawing up papers so that those who were to be present should have power to take possession of mines and enter claims in the name of those who were left behind, in accordance with the custom and the ordinances which the viceroy had made for New Spain. Many sent their slaves also, since there were many of these in the country at this time. Thus the loss and the grief were general, but the viceroy felt it most of all, for two reasons: Because this was the outcome of something about which he had felt so sure. which he thought would make him more powerful than the greatest lord in Spain, and because his estates were ruined, for he had labored hard and spent much in sending off the army. Finally, as things go, he succeeded in forgetting about it, and devoted himself to the government of his province, and in this he became the best of governors. being trusted by the King and loved by all his subjects."

THE END OF CORONADO

We do not know what became of Vazquez Coronado. The failure of the expedition was not his fault, and there is nothing to show that he ever sought the position which Mendoza intrusted to him. Neither is there any evidence that Mendoza treated him with any less marks of friendship after his return than before. The welcome home was not cordial, but there are no reports of upbraiding, nor any accusations of negligence or remissness. Coronado soon gave up his position as governor of New Galicia, but we need not suppose that he was compelled to resign. There was every reason why he should have desired to escape from a position which demanded much skill and unceasing active administration, but which carried with it no hope of reward or of honor. It is pleasant to believe that Coronado withdrew to his estates and lived happily ever after with his wife and children, spending his leisure in supervising the operations on his farm and ranch, and leading the uneventful life of a country gentleman. The only break in the monotony of which we happen to know—and this is the only part of this belief for which there is the slightest evidence that it is correct—came when he was accused, in 1544 and again in 1547, of holding more Indians to labor on his estates than were allowed by the royal regulations. We do not even know the outcome of this accusation. Vazquez Coronado sinks into oblivion after he made his report to the viceroy in the autumn of 1542.

SOME RESULTS OF THE EXPEDITION-1540-1547

THE DISCOVERY OF COLORADO RIVER

THE VOYAGE OF ALARCON

Coronado found no gold in the land of the Seven Cities or in Quivira, but his search added very much to the geographical knowledge of the Spaniards. In addition to the exploration of the Pueblo country of New Mexico and Arizona, and of the great plains as far north as Kansas or Nebraska, the most important subsidiary result of the expedition of 1540–1542 was the discovery of Colorado river. Hernando de Alarcon, who sailed from Acapulco May 9, 1540, continued his voyage northward along the coast, after stopping at the port of Culiacan to add the San Gabriel to his fleet, until he reached the shoals and sandbars at the head of the Gulf of California. The fleet which Cortes

¹ The maps of the New World drawn and published between 1542 and 1600, reproductions of several of which accompany this memoir, give a better idea of the real value of the geographical discoveries made by Coronado than any bare statement could give. In 1540, European cartographers knew nothing about the country north of New Spain. Cortes had given them the name—Nneva España or Hispania Nova-and this, with the name of the continent, served to designate the inland region stretching toward the north and west. Such was the device which Mercator adopted when he drew his double cordiform map in 1538 (plates XLV, XLVI). Six years later, 1544, Sebastian Cabot published his elaborate map of the New World (see plate XL). He had heard of the explorations made by and for Cortes toward the head of the Gulf of California, very likely from the lips of the conqueror himself. He confined New Spain to its proper limits, and in the interior he pictured Indians and wild beasts. In 1548 the maps of America in Ptolemy's Geography for the first time show the results of Coronado's discoveries (see plate XLI). During the remainder of the century Granads, Cibola, Quivirs, and the other places whose names occur in the various reports of the expedition, appear on the maps. Their location, relative to each other and to the different parts of the country, constantly changes. Quivira moves along the fortieth parallel from Espiritu Santo river to the Pacific coast. Tiguex and Totonteac are on any one of half a dozen rivers flowing into the Gulf of Mexico, the Espiritu Santo, or the South sea. Acuco and Cicuye are sometimes placed west of Cibola, and so a contemporary map maker may be the cause of the mistaken title to the report of Alvarado's expedition to the Rio Grande. But many as were the mistakes, they are insignificant in comparison with the great fact that the people of Europe had learned that there was an inhabited country north of Mexico, and that the world was, by so much, larger than before.

had sent out under the command of Ulloa the previous summer, turned back from these shoals, and Alarcon's sailors begged him not to venture among them. But the question of a passage by water through to the South, or Pacific, sea, which would make an island of the California peninsula, was still debated, and Alarcon refused to return until he had definitely determined the possibility of finding such a passage. His pilots ran the ships aground, but after a careful examination of the channel, the fleet was floated across the bar in safety, with the aid of the rising tide. Alarcon found that he was at the mouth of a large river, with so swift and strong a current that it was impossible for the large vessels to make any headway against it. He determined to explore the river, and, taking twenty men in two boats, started upstream on Thursday, August 26, 1540, when white men for the first time floated on the waters of the Colorado. Indians appeared on the river banks during the following day. The silence with which the strangers answered the threatening shouts of the natives, and the presence of the Indian interpreters in the boats, soon overcame the hostile attitude of the savages. The European trifles which had been brought for gifts and for trading completed the work of establishing friendly relations, and the Indians soon became so well disposed that they entirely relieved the Spaniards of the labor of dragging the boats up the stream. A crowd of Indians seized the ropes by which the boats were hauled against the current, and from this time on some of them were always ready to render this service to their visitors. In this fashion the Spaniards continued northward, receiving abundant supplies of corn from the natives, whose habits and customs they had many excellent opportunities for observing. Alarcon instructed these people dutifully in the worship of the cross, and continually questioned them about the places whose names Friar Marcos had heard. He met with no success until he had traveled a considerable distance up the river, when for the first time he found a man with whom his interpreter was able to converse.

This man said that he had visited Cibola, which was a month's journey distant. There was a good trail by which one might easily reach that country in forty days. The man said he had gone there merely to see the place, since it was quite a curiosity, with its houses three and four stories high, filled with people. Around the houses there was a wall half as high again as a man, having windows on each side. The inhabitants used the usual Indian weapons-bows and arrows, clubs, They were mantles and ox hides, which were maces, and shields. painted. They had a single ruler, who wore a long shirt with a girdle. and various mantles over this. The women wore long white cloaks which completely covered them. There were always many Indians waiting about the door of their ruler, ready in case he should wish for anything. They also wore many blue stones which they dug out of a rock—the turquoises of the other narratives. They had but one wife, and when they died all their effects were buried with them.

190

195

185

200



their rulers ate, many men waited about the tables. They ate with napkins, and had baths—a natural inference from any attempt to describe the stuffy underground rooms, the estufas or kivas of the Pueblos.

Alarcon continued to question the Indian, and learned that the lord of Cibola had a dog like one which accompanied the Spaniards, and that when dinner was served, the lord of Cibola had four plates like those used by the Spaniards, except that they were green. He obtained these at the same time that he got the dog, with some other things, from a black man who were a beard, whom the people of Cibola killed. A few days later, Alarcon obtained more details concerning the death of the negro "who wore certain things on his legs and arms which rattled." When asked about gold and silver, the Indians said that they had some metal of the same color as the bells which the Spaniards showed them. This was not made nor found in their country, but came "from a certain mountain where an old woman dwelt." The old woman was called Guatuzaca. One of Alarcon's informants told him about people who lived farther away than Cibola, in houses made of painted mantles or skins during the summer, and who passed the winter in houses made of wood two or three stories high. The Indian was asked about the leather shields, and in reply described a very great beast like an ox, but more than a hand longer, with broad feet, legs as big as a man's thigh, a head 7 hands long, and the forehead 3 spans across. The eyes of the beast were larger than one's fist, and the horns as long as a man's leg, "out of which grew sharp points an handful long, and the forefeet and hindfeet about seven handfuls big." The tail was large and bushy. To show how tall the animal was, the Indian stretched his arms above his head. In a note to his translation of this description, Hakluyt suggests, "This might be the crooke backed oxe of Quivira." Although the height and the horns are clearly those of a buck deer, the rest of the description is a very good account of the bison.

The man who told him all this was called ashore, and Alarcon noticed an excited discussion going on among the Indians, which ended in the return of his informant with the news that other white men like himself were at Cibola. Alarcon pretended to wonder at this, and was told that two men had just come from that country, where they had seen white men having "things which shot fire, and swords." These latest reports seemed to make the Indians doubt Alarcon's honesty, and especially his statements that he was a child of the Sun. He succeeded in quieting their suspicions, and learned more about Cibola, with which these people appeared to have quite frequent intercourse. He was told that the strangers at Cibola called themselves Christians, and that they brought with them many oxen like those at Cibola "and other little blacke beastes with wooll and hornes." Some of them also had animals upon which they rode, which ran very swiftly. Two of the party that had recently returned from Cibola, had fallen in with two of the Chris-

tians. The white men asked them where they lived and whether they possessed any fields sown with corn, and gave each of them little caps for themselves and for their companions. Alarcon did his best to induce some of his men to go to Cibola with a message to Coronado, but all refused except one negro slave, who did not at all want to go. The plan had to be given up, and the party returned to the ships. It had taken fifteen days and a half to ascend the river, but they descended with the swift current in two and a half. The men who had remained in the ships were asked to undertake the mission of opening communication with Coronado, but proved as unwilling as the others.

Much against the will of his subordinates, Alarcon determined to make a second trip up the river, hoping to obtain further information which might enable him to fulfill the purposes of his voyage. He took "three boats filled with wares of exchange, with corne and other seedes, hennes and cockes of Castille." Starting September 14, be found the Indians as friendly as before, and ascended the river, as he judged, about 85 leagues, which may have taken him to the point where the canyons begin. A cross was erected to inform Coronado, in case an expedition from Cibola should reach this part of the river, 1 that he had tried to fulfill his duty, but nothing more was accomplished.

While Alarcon was exploring the river, one of the ships was careened and repaired, and everything made ready for the return voyage. A chapel was built on the shore in honor of Nnestra Señora de Buenaguia, and the river was named the Buenaguia, out of regard for the viceroy, who carried this as his device.

The voyage back to Colima in New Spain was uneventful.

THE JOURNEY OF MELCHIOR DIAZ

In September, 1540, seventy or eighty of the weakest and least reliable men in Coronado's army remained at the town of San Hieronimo, in the valley of Corazones or Hearts. Melchior Diaz was placed in command of the settlement, with orders to maintain this post and protect the road between Cibola and New Spain, and also to attempt to find some means of communicating with the fleet under Alarcon. After he had established everything in the town as satisfactorily as possible, Diaz selected twenty-five of these men to accompany him on an exploring expedition to the seacoast. He started before the end of September, going into the rough country west of Corazones valley, and finding only a few naked, weak-spirited Indians, who had come, as he understood, from the land on the farther side of the water, i. e., Lower

¹See Castañeda's account of the finding of sireilar message by the party under Diaz.

²The account of this trip in Herrera (dec. vi, lib. ix, cap. xv, ed. 1728) is as fellows: "Haviondo llegado à ciertas Mentañas, adende el Rio es estrechaba muche, supo, que vn Encantador andaba preguntando per dende havia de pasar, y haviendo entendido, que per el Rio, pueo desde vna Ribera à la otra algunas Cañas, que debian de ser hechiçadas; pero las Barcas pasaron sin daño; y haviendo llegado mui arriba, preguntando per cosas de la Tierra, para entender, si descubriria alguna noticia de Francisce Vazquez de Cernado. . . Viendo Alarcon, que no hallaha lo que deseaba, i que havia subido per aquel Rio 85 Leguas, determino de bolver." . . .

California. He hurried across this region and descended the mountains on the west, where he encountered the Indian giants, some of whom the army had already seen. Turning toward the north, or northwest, he proceeded to the seacoast, and spent several days among Indians who fed him with the corn which they raised and with fish. He traveled slowly up the coast until he reached the mouth of a river which was large enough for vessels to enter. The country was cold, and the Spaniards observed that when the natives hereabouts wished to keep warm, they took a burning stick and held it to their abdomens and shoulders. This curious habit led the Spaniards to name the river Firebrand—Rio del Tizon. Near the mouth of the river was a tree on which was written, "A letter is at the foot of this." Diaz dug down and found a jar wrapped so carefully that it was not even moist. The inclosed papers stated that "Francisco de Alarcon reached this place in the year '40 with three ships, having been seut in search of Francisco Vazquez Coronado by the viceroy, D. Antonio de Mendoza: and after crossing the bar at the mouth of the river and waiting many days without obaining any news, he was obliged to depart, because the ships were being eaten by worms," the terrible Teredo navalis.1

Diaz determined to cross the river, hoping that the country might become more attractive. The passage was accomplished, with considerable danger, by means of certain large wicker baskets, which the natives coated with a sort of bitumen, so that the water could not leak through. Five or six Indians caught hold of each of these and swam across, guiding it and transporting the Spaniards with their baggage, and being supported in turn by the raft. Diaz marched inland for four days, but not finding any people in the country, which became steadily more barren, he decided to return to Corazones valley. The party made its way back to the country of the giants without accident, and then one night while Diaz was watching the camp, a small dog began to bark and chase the flock of sheep which the men had taken with them for food. Unable to call the dog off, Diaz started after him on horseback and threw his lance while on the gallop. The weapon stuck up in the ground, and before Diaz could stop or turn his horse, which was running loose, the socket pierced his groin. The soldiers could do little to relieve his sufferings, and he died before they reached the settlement, where they arrived January 18, 1541. A few months later, Alcaraz, who had been placed in charge of the town when Diaz went away, abandoued Corazones valley for a more attractive situation on Suya river, some distance nearer Cibola. The post was maintained here

I Mota Padilla (p. 158, § 1). "Los Iudios, para resistir el frio, llevan en las manos un troncon ardiendo que les calienta el pecho, y del mismo modo la espalda; sieudo esto tan comun en todos los indios, que por eso los nuestros pusieron á este rio el nombre del rio del Tison, cerca de él vieron un árbol en el cual estaban escritas unas letras, que decian: al pie está una carta: y con efecto; la hallaron en una olla, bien envuelta, porque no es humedeciese, y su contenido era: que el año de 40 llegó alli Francisco de Alarcon con tros navios, y entrando por la barra de aquel rio, enviado por el virey D. Antonio de Mendoza, en busca de Francisco Vazquez Coronado, y que habiendo estado alli mucbos dias em noticia alguna le fué preciso ealir porque los navios se comian de broma."

until late in the summer, when it became so much weakened by dissensions and desertions that the Indians had little difficulty in destroying it. The defenders, with the exception of a few who were able to make their way back to Culiacan, were massacred.

THE INDIAN UPRISING IN NEW SPAIN, 1540-1542

Of the arguments advanced by those who wished to hinder the expedition which Mendoza sent off under Coronado, none was urged more persistently than the claim that this undertaking would require all the men available for the protection of New Spain. It was suggested by all the parties to the litigation in Spain, was repeated by Cortes again and again, reappeared more than once during the visita of 1547, and was the cause of the depositions taken at Compostela on February 26, 1540. These last show the real state of affairs. The men who were withdrawn constituted a great resource in case of danger, but they were worse than useless to the community when things were peaceful. The Indians of New Spain had been quiet since the death of De la Torre, a few years before, but signs of danger, an increasing restlessness, unwilling obedience to the masters and encomenderos, and frequent gatherings, had been noticed by many besides Cortes. There were reasons enough to justify an Indian outbreak, some of them abuses which dated from the time of Nuño de Guzman, but there is every reason to suppose that the withdrawal of Coronado's force. following the irritation which was inevitably caused by the necessity of collecting a large food supply and many servants, probably brought matters to a crisis. Oñate, to whom the administration of New Galicia had again been intrusted during the absence of his superior, began to prepare for the trouble which he foresaw almost as soon as Coronado was gone from the province. In April he learned that two tribes had rebelled and murdered one of their encomenderos. A force was sent to put down the revolt. The rebels requested a conference, and then, early next morning, surprised the camp, which was wholly unprepared for defense. Ten Spaniards, including the unwary commander, and nearly two hundred native allies were killed. Thus began the last and the fiercest struggle of the Indians of New Spain against their European conquerors—the Mixton war.

Onate prepared to march against the victorious rebels, as soon as the news of the disaster reached him, but when this was followed by additional information from the agents among the Indians, showing how widespread were the alliances of those who had begun the revolt, and that the Indians throughout the province of New Galicia were already in arms, he retired to Guadalajara. The defenses of this town were strengthened as much as possible, and messengers were dispatched to Mexico for reenforcements. The viceroy sent some soldiers and supplies, but this force was not sufficient to prevent the Indians—who were animated by their recent successes, by their numbers, by the knowledge of the weak points as well as of the strong ones in their oppressors, and





who were guided by able leaders possessing all the prestige of religious authority—from attacking the frontier settlements and forcing the Spaniards to congregate in the larger towns.

There was much fighting during the early summer of 1540, in which the settlers barely held their own. In August, the adelantado Pedro de Alvarado sailed into the harbor of La Natividad. As the news of his arrival spread, requests were sent to him from many directions, asking for help against the natives. One of the most urgent came from those who were defending the town of Purificacion, and Alvarado was about to start to their assistance, when a message from Mendoza changed his plans. The two men arranged for a personal interview at Tiripitio in Michoacan, where the estate of a relative afforded Alvarado a quasi neutral territory. After some difficulties had been overcome, the terms of an alliance were signed by both parties November 29, 1540. Each was to receive a small share in whatever had already been accomplished by the other, thus providing for any discoveries which might have rewarded Coronado's search before this date. In the future, all conquests and gains were to be divided equally. It was agreed that the expenses of equipping the fleet and the army should offset each other, and that all future expenses should be shared alike. Each partner was allowed to spend a thousand castellanos de minas yearly, and all expenditure in excess of this sum required the consent of the other party. All accounts were to be balanced yearly, and any surplus due from one to the other was to be paid at once, under penalty of a fine, which was, assured by the fact that half of it was to go into the royal treasury.

Mendoza secured a half interest in the fleet of between nine and twelve vessels, which were then in the ports of Acapulco and of Santiago de Colima. Cortes accused the viceroy of driving a very sharp bargain in this item, declaring that Alvarado was forced to accept it because Mendoza made it the condition on which he would allow the ships to obtain provisions.¹ Mendoza, as matters turned out, certainly had the best of the bargain, although in the end it amounted to nothing. Whether this would have been true if Alvarado had lived to prosecute his schemes is another possibility. Alvarado took his chances on the results of Coronado's conquests, and it is very likely that, by the end of November, the discouraging news contained in Coronado's letter of August 3 was not generally known, if it had even reached the viceroy.

The contract signed, Alvarado and Mendoza went to Mexico, where they passed the winter in perfecting arrangements for carrying out their plans. The cold weather moderated the fury of the Indian war somewhat, without lessening the danger or the troubles of the settlers in New Galicia, all of whom were now shut up in the few large towns. Alvarado returned to the Pacific coast in the spring of 1541, and as soon as

¹ The accusation was made by others at the time. H. H. Bancroft repeats the charge in his Mexico, but it should always be remembered that Mr Bancroft, or his compilers, in everything connected with the conqueror, repeat whatever it may have pleased Cortes to write, without criticism or question.

Oñate learned of this, he sent an urgent request for help, telling of the serious straits in which he had been placed. The security of the province was essential to the successful prosecution of the plans of the new alliance. Alvarado immediately sent reinforcements to the different garrisons, and at the head of his main force hastened to Guadalajara, where he arrived June 12, 1541. Oũate had received reports from the native allies and the Spanish outposts, who were best acquainted with the situation and plans of the hostile Indiaus, which led him to urge Alvarado to delay the attack until he could be certain of success. An additional force had been promised from Mexico, but Alvarado felt that the glory and the booty would both be greater if secured unaided. Scorning the advice of those who had been beaten by savages, he hastened to chastise the rebels. The campaign was a short one. On June 24 Alvarado reached the fortified height of Nochistlan, where he encountered such a deluge of men and of missiles that he was not able to maintain his ground, nor even to prevent the precipitate retreat of his soldiers. It was a terrible disaster, but one which reflected no discredit on Alvarado after the fighting began. The flight of the Spaniards continued after the Indians had grown tired of the chase. It was then that the adelantado tried to overtake his secretary, who had been one of those most eager to get away from the enemy. Alvarado was afoot, having dismounted in order to handle his men and control the retreat more easily, but he had almost caught up with his secretary, when the latter spurred his jaded horse up a rocky hill. The animal tried to respond, fell, and rolled backward down the hill, crushing the adelantado under him. Alvarado survived long enough to be carried to Guadalajara and to make his will, dying on the 4th of July.

This disaster did not fully convince the vicerov of the seriousness of the situation. Fifty men had already started from Mexico, arriving in Guadalajara in July, where they increased the garrison to eighty five. Nothing more was done by Mendoza after he heard of the death of Alvarado. The Iudians, emboldened by the complete failure of their enemies, renewed their efforts to drive the white men out of the land. They attacked Guadalajara on September 28, and easily destroyed all except the chief buildings in the center of the city, in which the garrison had fortified themselves as soon as they learned that an attack was about to be made. A fierce assault against these defenses was repulsed only after a hard struggle. The miraculous appearance of Saint Iago on his white steed and leading his army of allies, who blinded the idolatrous heathen, alone prevented the destruction of his faithful believers, according to the record of one contemporary chronicler. At last Mendoza realized that the situation was critical. A force of 450 Spaniards was raised, in addition to an auxiliary body of between 10,000 and 50,000 Aztec warriors. The native chieftains were rendered loyal by ample promises of wealth and honors, and the warriors were granted, for the first time, permission to use horses and Spanish

weapons. With the help of these Indians, Mendoza eventually succeeded in destroying or reducing the revolted tribes. The campaign was a series of fiercely contested struggles, which culminated at the Mixton peñol, a strongly fortified height where the most bitter enemies of the Spanish conquerors had their headquarters. This place was surrendered during the Christmas holidays, and when Coronado returned in the autumn of 1542, the whole of New Spain was once more quiet.

FURTHER ATTEMPTS AT DISCOVERY

THE VOYAGE OF CABRILLO

Mendoza took possession of the vessels belonging to Alvarado after the death of the latter. In accordance with the plans which the two partners had agreed on, apparently, the viceroy commissioned Juan Rodriguez Cabrillo to take command of two ships in the port of La Natividad and make an exploration of the coast on the western side of the peninsula of Lower California. Cabrillo started June 27, 1542, and sailed north, touching the land frequently. Much bad weather interfered with his plans, but he kept on till the end of December, when he landed on one of the San Lucas islands. Here Cabrillo died, January 3, 1543, leaving his chief pilot, Bartolome Ferrel or Ferrelo, "a native of the Levant," in command. Ferrel left the island of San Miguel, which he named Isla de Juan Rodriguez, on January 29, to continue the voyage. In a little more than a month the fleet had reached the southern part of Oregon or thereabouts, allowing for an error of a degree and a half in the observations, which said that they were 44° A severe storm forced the ships to turn back from this point.

The report of the expedition is little more than an outline of distances sailed and places named, although there are occasional statements which give us valuable information regarding the coast Indians.1 Among the most interesting of these notes are those showing that the news of the expeditions to Colorado river, and perhaps of the occupancy of the Pueblo country by white men, had reached the Pacific coast. About September 1, 1542, a party from the fleet went ashore near the sontheru boundary of California. Five Indians met the Spanish sailors at a spring, where they were filling the water casks. "They appeared like intelligent Indians," and went on board the ships without hesitation. "They took note of the Spaniards and counted them, and made signs that they had seen other men like these, who had beards and who brought dogs and cross-bows and swords . . . and showed by their signs that the other Spaniards were five days' journey distant. . . . The captain gave them a letter, which he told them to carry to the Spaniards who they said were in the interior." September 28, at San

¹The report or memorandum was written by Juan Paez, or more probably by the pilot Ferrel. It has been translated in the reports of the United States Geological Survey West of the One Hundredth Meridian. (Appendix to part i, vol. vii, Archeeology, pp. 293-314.) The translation is accompanied by notes identifying the places named, on which it is safe enough to rely, and by other notes of somewhat doubtful value.

Pedro bay, Ferrel again found Indians who told him by signs that "they had passed people like the Spaniards in the interior." Two days later, on Saturday morning, "three large Indians came to the ship, who told by signs that men like us were traveling in the interior, wearing beards, and armed and clothed like the people on the ships, and carrying cross-bows and swords. They made gestures with the right arm as if they were throwing lances, and went running in a posture as if riding on horseback. They showed that many of the native Indians had been killed, and that this was the reason they were afraid." A week later, October 7, the ships anchored off the islands of Santa Cruz and Anacapa. The Indians of the islands and also of the mainland opposite, near Santa Barbara or the Santa Clara valley, gave the Spaniards additional descriptions of men like themselves in the interior.

The rest of the year 1542 was spent in this locality, off the coast of southern California, and then the voyage northward was resumed. Many points on the land were touched, although San Francisco bay quite escaped observation. Just before a severe storm, in which one of the vessels was lost, forcing him to turn back, Ferrel observed floating drift and recognized that it meant the neighborhood of a large river, but he was driven out to sea before reaching the mouth of the Columbia. The return voyage was uneventful, and the surviving vessel reached the harbor of Natividad in safety by April 14, 1543.

VILLALOBOS SAILS ACROSS THE PACIFIC

Cortes and Alvarado had both conceived plans more than once to equip a great expedition in New Spain and cross the South sea to the isles of the Western ocean. After the death of Alvarado, Mendoza adopted this scheme, and commissioned Ruy Lopez de Villalobos to take command of some of the ships of Alvarado and sail westward. He started on All Saints day, the 1st of November, 1542, with 370 Spanish soldiers and sailors aboard his fleet. January 22, 1547. Friar Jeronimo de Santisteban wrote to Mendoza "from Cochin in the Indies of the King of Portugal." He stated that 117 of the men were still with the fleet, and that these intended to keep together and make their way as best they could home to Spain. Thirty members of the expedition had remained at Maluco, and twelve had been captured by the natives of various islands at which the party had landed. The rest, including Ruy Lopez, had succumbed to hunger and thirst, interminable labors and suffering, and unrelieved discouragement—the record of the pre-This letter of Friar Jeronimo is the only published vious months. account of the fate of this expedition.

The brief and gloomy record of the voyage of Villalobos is a fit ending for this story of the Coronado expedition to Cibola and Quivira, of how it came about, of what it accomplished, and of what resulted from it. Nothing is the epitome of the whole story. The lessons which it teaches are always warnings, but if one will read history rightly, every warning will be found to be an inspiration.

THE NARRATIVE OF CASTAÑEDA

BIBLIOGRAPHIC NOTE

A perusal of the narratives of the expeditions of Coronado and of Friar Marcos of Nice, which were translated by Henri Ternaux-Compans for the ninth volume of his Collection de Voyages, convinced me that the style and the language of these narratives were much more characteristic of the French translator than of the Spanish conquistadores. A comparison of Ternaux's translations with some of the Spanish texts which he had rendered into French, which were available in the printed collections of Spanish documents in the Harvard University library, showed me that Ternaux had not only rendered the language of the original accounts with great freedom, but that in several cases he had entirely failed to understand what the original writer endeavored to relate. On consulting Justin Winsor's Narrative and Critical History of America, in the second edition, I found that the Spanish manuscript of the Castañeda narrative, from which most of our knowledge of Coronado's expedition is derived, was in the Lenox Library in New York City. The trustees of this library readily granted my request, made through Dr Winsor, for permission to copy the manuscript. The Lenox manuscript is not the original one written by Castañeda, but a copy made toward the end of the sixteenth century. It contains a number of apparent mistakes, and the meaning of many passages is obscure, probably due to the fact that the Spanish copyist knew nothing about the North American Indians and their mode of living. These places I have pointed out in the notes to my translation of the narrative, and I have called attention also to the important errors and misconceptions in Ternaux's version. Diligent inquiry among the custodians of the large Spanish libraries at Simancas, Madrid, and at Seville where the Lenox manuscript was copied in 1596, has failed to bring me any information in regard to the original manuscript. The Lenox copy is the one used by Ternaux.

The Spanish text of the Relación Postrera de Sívola is printed now for the first time, through the kindness of the late Señor Joaquin García Icazbalceta, who copied it for me from a collection of papers in his possession, which formerly belonged to the Father Motolinia, the author of a very valuable description of the Indians of New Spain. In the preface to this work, dated 1541, Motolinia says that he was in communication with the brethren who had gone with Coronado. The Relación Postrera appears to be a copy made from a letter written to some of the Franciscans in New Spain by one of the friars who accompanied Coronado.

In the bibliography are the references to the exact location of the Spanish texts from which I have translated the other narratives. I am not aware that any of these have been translated entire, although Mr Bandelier has quoted from them extensively in his Documentary History of Zuñi.

There is one other account of the Coronado expedition which might have been included in the present volume. Mota Padilla wrote his Historia de la Nueva Galicia two centuries after the return of Coronado. but he had access to large stores of contemporary documents concerning the early history of New Spain, most of which have since been destroyed. Among these documents were those belonging to Don Pedro de Tovar, one of the captains in Coronado's army. Mota Padilla's account of this expedition is nearly if not quite as valuable as that of Castañeda, and supplements the latter in very many details. The length of the narrative and the limitations inevitable to any work of this nature forced me to abandon the idea of translating it for the present memoir. Much of the text of Mota Padilla will be found, however, in the notes to the translation of Castaueda, while the second half of the historical introduction is based primarily on Mota Padilla's narrative, and a large portion of it is little more than a free rendering of this admirable work.

THE SPANISH TEXT1 .

Relacion de la Jornada de Cibola conpuesta por Pedro de Castañeda de Naçera. Donde se trata de todos aquellos poblados y ritos, y costumbres, la qual fue el Año de 1540.

Historia del Conde Fernando Gonzales impressa.

PROEMIO.

Cosa por sierto me parece muy magnifico señor liçeta y que es exerçiçio de hombres uirtuosos el desear saber y querer adquirir para su memoria la noticia berdadera de las cosas acasos aconteçidos en partes remotas de que se tiene poca noticia lo qual yo no culpo algunas personas especulatiuas que por uentura con buen çelo por muchas ueces me an sido inportunos no poco rogadome les dixese y aclarase algunas dudas que tenian de cosas particulares q al bulgo auian oydo en cosas y casos acontecidos en la jornada de cibola o tierra nueba que el buen uisorey que dios aya en su gloria don Antonio de Mendoca ordeno y hiço haçer donde embio por general capitan a francisco uasques de coronado y a la berdad ellos tienen raçon de querer saber la uerdad porque como el bulgo muy muchas ueces y cosas que an oydo y por uentura a quien de ellas no tubo noticia ansi las hacen mayores o menores que ellas son y las que son algo las hacen nada y las no tales las hacen tā admirables que pareçen cosas no creederas podría tan bien

¹ This text is, as far as possible, a copy of the Relacion in the Lenox Library. No attempt has been made to add marks of punctuation, to accent, or to alter what may have been slips of the copyist's pen.

causarlo que como aquello tierra no permanecio no ubo quien quisiese gastar tienpo en escrebir sus particularidades porque se perdiese la noticia de aquello que no fue dios seruido que gosasen el sabe por que eu berdad quien quisiera exercitarse en escrebir asi las cosas acaeçidas en la jornada como las cosas se bieron en aquellas tierras los ritos y tratos delos naturales tubiera harta materia por donde pareçiera su juiçio y creo que no le faltara de quedar relaçion que tratar de berdad fuera tam admirable que pareciera increyble.

y tambien creo que algunas nobelas que se quentan el aber como a ueinte años y mas que aquella jornada se hico lo causa digo esto porque algunas la haçen tierra inabitable otros confinante a la florida otros a la india mayor que no parece pequeño desbario pueden tomar alguna ocacion y causa sobre que poner su fundamento tambien ay quien da noticia de algunos animales bien remotos que otros con aber se hallado en aquella jornada lo niegan y afirman no aber tal ni aberlos bisto otros uariã en el rumbo de las prouincias y aun en los tractos y trajes atribuyendo lo que es de los unos a los otros todo lo qual a sido gran parte muy magnifico señor a me mober aunque tarde a querer dar una brebe noticia general para todos los que se arrean de esta uirtud especulatiua y por ahorrar el tiempo que con inportunidades soy a quexado donde se hallaran cosas por sierto harto graues de crer todas o las mas bistas por mis ojos y otras por noticia berdadera inquiridas de los propios naturales crevendo que feniendo entendido como lo tengo que esta mi pequeña obra seria en si ninguna o sin autoridad sino fuese faborecida v anparada de tal persona que su autoridad quitase el atrebimiento a los que sin acatamiento dar libertad a sus murmuradores lenguas y conociendo yo en quanta obligacion siempre e sido y soy a vra md humilmente suplico de baxo de su anparo como de berdadero seruidor y criado sea recebida esta pequeña obra la qual ba en tres partes repartida para que mejor se de a entender la primera sera dar noticia del descubrimiento y el armada o campo que hiço con toda la jornada con los capitanes que alla fueron la segunda los pueblos y prouinçias que se hallaron y en que rumbos y que ritos y costumbres los animales fructas y yerbas y en que partes de la tierra. la terçera la buelta que el campo hiço y las ocaciones que ubo para se despoblar aun que no licitas por ser el mejor paraje que ay para se descubrir el meollo de la tierra que ay en estas partes de poniente como se uera y despues aca se tiene entendido y en lo ultimo se tratara de algunas cosas admirables que se bieron y por donde con mas facilidad se podra tornar a descubrir lo que no bimos que suelo mejor y que no poco haria al caso para por tierra entrar en la tierra de que yba en demanda el marques del ualle don ferdo cortes de baxo de la estrella del poniente que no pocas armadas le costo de mar plega a não señor me de tal graçia que con mi rudo entendimiento y poca abilidad pueda tratando berdad agradar con esta me pequeña obra al sabio y prudente lector siendo por vra md aceptada pues mi intincion no es ganar gracias de buen componedor ni retorico salbo querer dar berdadera noticia y hacer a vra md este pequeño seruicio el qual reciba como de berdadero seruidor y soldado que se hallo presente y aunque no por estilo pulido escrebo lo que paso lo que a oydo palpo y bido y tratrato.

siempre beo y es ansi que por la mayor parte quando tenemos entre las manos alguna cosa preciosa y la tratamos sin inpedimento no la tenemos ni la preciamos en quanto uale si entendemos la falta que nos haria si la perdiesemos y por tanto de continuo la bamos teniendo en menos pero despues que la abemos perdido y carecemos del benefficio de ella abemos gran dolor en el coracon y siempre andamos ymaginatibos buscando modos y maneras como la tornemos a cobrar y asi me parece acaecio a todos aquellos o a los mas que fueron a la jornada quel año de nro saluador jesu christo de mill y quinientos y quarenta hico francisco uasques coronado en demanda de las siete ciudades que puesto que no hallaron aquellas riquecas de que les auian dado noticia hallaron aparejo para las buscar y principio de buena tierra que poblar para de alli pasar adelante y como despues aca por la tierra que conquistaron y despoblaron el tiempo les a dado a entender el rumbo y aparejo donde estaban y el principio de buena tierra que tienan entre manos lloran sus coracones por aber perdido tal oportunidad de tiempo y como sea sierto que ben mas lo honbres quando se suben a la talanquera que quando andan en el coso agora que estan fuera cognoçen y entienden los rumbos y el aparejo donde se hallauan y ya que ben que no lo pueden goçar ni cobrar y el tiempo perdido deleytanse en contar lo que bieron y aun lo que entienden que perdieron especial aquellos que se hallan pobres oy tanto como quando alla fueron y no an dexado de trabajar y gastado el tienpo sin probecho digo esto porque tengo entendido algunos de los que de alla binieron holgarian oy como fuese para pasar adelante boluer a cobrar lo perdido y otros holgarian oy y saber la causa porque se descubrio y pues yo me ofrecido a contarlo tomarlo e del principio que pasa asi.

PRIMERA PARTE.1

Capitulo primero donde se trata como se supo la primera poblacion de las siete ciudades y como Nuño de guzman hiço armada para descubrirlla.

en el año y quinientos y treinta siendo presidente de la nueba españa Nuño de guzman ubo en su poder un indio natural del ualle o ualles de oxitipar a quien los españoles nombran tejo este indio dixo que el era hijo de un mercader y su padre era muerto pero que siendo el chiquito su padre entraua la tierra adentro a mercadear con plumas ricas de aues para plumages y que en retorno traya un mucha cantidad de oro y plata que en aquella tierra lo ay mucho y que el fue con el una o dos ueçes y que bido muy grandes pueblos tanto que los quiso comparar con mexico y su comarca y que auia uisto siete pueblos muy grandes donde auia calles de plateria y que para ir a ellos tardauan desde su tierra quarenta dias y todo despoblado y que la tierra por do yban no

tenia yerba sino muy chiquita de un xeme y que el rumbo que lleuaban era al largo de la tierra entre las dos mares siguiendo la lauia del norte debaxo de esta notiçia Nuño de guzman junto casi quatrosientos hombres españoles y ueinte mill amigos de la nueua españa y como se hallo a el presente en mexico atrabesando la tarasca que es tierra de mechuacan para hallandose el aparejo quel indio decia boluer atrabesando la tierra hacia la mar del norte y darian en la tierra que yban a buscar a la qual ya nombrauan las siete ciudades pues conforme a los quarenta dias quel texo decia hallaria que abiendo andado docientas leguas podrian bien atrabesar la tierra quitado a parte algunas fortunas que pasaron en esta jornada desque fueron llegados en la prouincia de culiacan que fue lo ultimo de su gouernaçion que es agora el nueuo reyno de galicia quisieron atrabesar la tierra y ubo muy gran dificultad porque la cordillera de la sierra que cae sobre aquella mar estan agra que por mucho que trabajo fue inposible hallar camino en aquella parte y a esta causa se detubo todo su campo en aquella tierra de culiacan hasta tanto que como yban con el hombres poderosos que tenian repartimientos en tierra de mexico mudaron las boluntades y de cada dia se querian boluer fuera de esto Nuño de guzman tubo nueva como auia benido de españa el marques del ualle don fernando cortes con el nueuo titulo y grandes fabores y prouinciones y como nuño de guzman en el tiempo que fue presidente le ubiese sido emulo muy grande v hecho muchos daños en sus haciendas y en las de sus amigos temiose que don ferdo cortes se quisiese pagar en otras semejantes obras o peores y determino de poblar aquella uilla de culiacan y dar la buelta con la demas gente sin que ubiese mas efecto su jornada y de buelta poblo a xalisco que es la ciudad de conpostela y atonala que llaman guadalaxara y esto es agora el nuebo reyno de galicia la guia que lleuaban que se decia texo murio en estos comedios y ansi se quedo el nombre de estas siete ciudades y la demanda de ellas hasta oy dia que no sean descubierto.

Capitulo segundo como bino a ser gouernador françisco uasques coronado y la segunda relacion que dio cabeca de uaca.

pasados que fueron ocho años que esta jornada se auia hecho por Nuño de guzman abiendo sido preso por un juez de residençia que uino de españa para el efecto con prouiçiones bastantes llamado el licdo diego de la torre que despues muriendo este juez que ya tenia en si la gouernaçion de aquella tierra el buen don Antonio de mendoça uisorey de la nueua españa puso por gouernador de aquela gouernaçion a francisco uasques de coronado un cauallero de salamanca que a la sacon era casado en la çiudad de mexico cõ una señora hija de Alonso de estrada thesorero y gouernador que auia sido de mexico uno por quien el bulgo dice ser hijo del rey catholico don fernando y muchos lo afirman por osa sierta digo que a la sacon que francisco uasques fue probeydo por gouernador andaba por uisitador general de la nueua españa por donde

14 етн—27

tubo amistad y conuersaçiones de muchas personas nobles que despues le siguieron en la jornada que hico acontecio a la sacon que llegaron a mexico tres españoles y un negro que auian por nombre cabeça de uaca y dorantes y castillo maldonado los quales se auian perdido en la armada que metio pamfilo de narbaes en la florida y estos salieron por la uia de culiacan abiendo atrabesado la tierra de mar a mar como lo beran los que lo quisieren saber por un tratado que el mismo cabeça de uaca hiço dirigido a el principe don phelipe que agora es rey de españa y señor não y estos dieron noticia a el buen don Antonio de mendoca en como por las tierras que atrabesaron tomaron lengua y notiçia grande de unos poderosos pueblos de altos de quatro y cinco doblados y otras cosas bien diferentes de lo que pareçio por berdad esto comunico el buen uisorey con el nuebo gouernador que fue causa que se apresurase dexando la bisita que tenia entre manos y se partiese para su gouernacion lleuando consigo el negro que auia bendido con los tres frayles de la orden do san franco el uno auia por nombre fray marcos de nica theologo y saserdote y el otro fray daniel lego y otro fray Antonio de santa maria y como llego a la prouincia de culiacan luego despidio a los frayles ya nonbrados y a el negro que auia por nombre esteuan para que fuesen en demanda de aquella tierra porque el fray marcos de nica se prefirio de llegar a berla por que este frayle se auia hallado en el peru a el tienpo que don pedro de albarado passo por tierra ydos los dichos frayles y el negro esteuan parece que el negro no yba a fabor de los frayles porque lleuaba las mugeres que le daban y adquiria turquesas y haçia balumen de todo y aun los indios de aquellos poblados por do yban entendiasen mejor con el negro como ya otra uez lo auian uisto que fue causa que lo ubieron hechar delante que fuese descubriendo y pacificando para que quando ellos llegasen no tubiesen mas que entender de en tomar la relacion de lo que buscauan.

Capitulo terçero como mataron los de cibola a el negro esteuan y fray marcos bolbio huyendo.

apartado que se ubo el esteuan de los dichos frayles presumio ganar en todo reputacion y honra y que se le atribuyese la osadia y atrebimiento de auer el solo descubierto¹ aquellos poblados de altos tan nombrados por aquella tierra y lleuando consigo de aquellas gentes que le seguian procuro de atrabesar los despoblados que ay entre cibola y lo poblado que auia andado y auiase les adelantado tanto a los frayles que quando ellos llegaron a chichieticale ques principio del despoblado ya el estaua a cibola que son ochenta leguas de despoblado que ay desde culiacan a el principio del despoblado docientas y ueinte leguas y en el despoblado ochenta que son trecientas diez mas o menos digo ansi que llegado que fue el negro esteuan a cibola llego cargado de grande numero de turquesas que le auian dado y algunas mugeres hermosas que le auian dado y lleuauan los indios que le acompañauan y le seguian

¹This is a marginal correction of what is clearly a slip of the pen in the text.

de todo lo poblado que auía pasado los quales en yr debajo de su amparo creyan poder atrabesar toda la tierra sin riesgo ninguno pero como aquellas gentes de aquella tierra fuesen de mas racon que no los que seguian a el esteuan aposentaronlo en una sierta hermita que tenian fuera del pueblo y los mas uiejos y los que gouernauan oyeron sus raçones y procuraron saber la causa de su benida en aquella tierra y bien informados por espacio de tres dias entraron en su consulta y por la noticia quel negro les dio como atras uenian dos hombres blancos embiados por un gran señor que eran entendidos en las cosas del cielo y que aquellos los uenian a industriar en las cosas diuinas consideraron que debia ser espia o guia de algunas naciones que los querian vr a conquistar porque les parecio desbario decir que la tierra de donde uenia era la gente blanca siendo el negro y enbiado por ellos y fueron a el y como despues de otras racones le pidiese turquesas y mugeres parecioles cosa dura y determiaronse a le matar y ansi lo hicieron sin que matasen a nadie de los que con el yban y tomaron algunos muchachos y a los de mas que serian obra de sesenta personas dexaron bolber libres a sus tierras pues como estos que boluian ya huvendo atemorisados llegasen a se topar y ber con los frayles en el despoblado sesenta leguas de cibola y les diesen la triste nueba pusieron los en tanto temor que aun no se fiando de esta gente con aber ydo en compañia del negro abrieron las petacas que lleuaban y les repartieron quanto travan que no les quedo salbo los hornamentos de decir misa y de alli dieron la buelta sin ber la tierra mas de lo que los indios les decian antes caminaban dobladas jornadas haldas en sinta.

Capitulo quarto como el buen don Antonio de mendoça hiço jornada para el descubrimiento de Cibola.

despues que francisco uasques coronado ubo embiado a fray marcos de niça y su conpaña en la demanda ya dicha quedando el en culiacan entendio en negocios que conbenian a su gouernació tubo sierta relacion de una prouincia que corria en la trabesia de la tierra de culiacan a el norte que se decia topira y luego salio para la ir a descubrir con algunos conquistadores y gente de amigos y su yda hico poco efecto por que auian de atrabesar las cordilleras y fue les muy dificultoso y la noticia no la hallaron tal ni muestra de buena tierra y ansi dio la buelta y llegado que fue hallo a los frayles que auian acabado de llegar y fueron tantas las grandeças que les dixeron de lo que el esteuan el negro auia descubierto y lo que ellos oyeron a los indios y otras noticias de la mar del sur y de ylas que oyeron deçir y de otras riquesas quel gouernador sin mas se detener se partio luego para la ciudad de mexico lleuando a el fray marcos consigo para dar noticia de ello a el bisorey en grandesiendo las cosas con no las guerer comunicar con nadie, sino de baxo de puridad y grande secreto a personas particula res y llegados a mexico y bisto con don Antonio de mendoça luego se comenco a publicar como ya se abian descubierto las siete ciudades

que Nuño de guzman buscaba y haçer armada y portar gente para las yr a conquistar el buen birrey tubo tal orden con los frayles de la orden de san francisco que hicieron a fray marcos prouincial que fue causa que andubiesen los pulpitos de aquella orden llenos de tantas marabillas y tan grades que en pocos dias se juntaron mas de tresientos hombres españoles y obra de ochocientos indios naturales de la nue (ua) españa y entre los españoles honbres de gran calidad tantos y tales que dudo en indias aber se juntado tan noble gente y tanta en tam pequeño numero como fueron trecientos hombres y de todos ellos capitan general francisco uasques coronado gouernador de la nueba galiçia por aber sido el autor de todo hico todo esto el buen uirey don Antonio porque a la sacon era franco uasques la persona mas allegada a el por pribança porque tenia entendido era hombre sagaz abil y de buen consejo allende de ser cauallero como lo era tenido tubiera mas atençion y respecto a el estado en que lo ponia y cargo que llebaua que no a la renta que dexaba en la nueba españa o a lo menos a la honra que ganaba y auia de ganar lleuando tales caualleros de baxo de su bando pero no le salio ansi como a delante se bera en el fin de este tratado ni el supo conserbar aquel estado ni la gouernacion que tenia.

Capitulo quinto que trata quienes fueron por capitanes a cibola.

ya quel bisorey don Antonio de mendoca bido la muy noble gente que tenia junta y con los animos y uoluntad q todos se le auian ofrecido cognociendo el ualor de sus personas a cada uno de ellos quisiera haçer capitan de un exercito pero como el numero de todos era poco no pudo lo que quisiera y ansi ordeno las conductas y capitanias que le pareçio porque yendo por su mano ordenado era tam obedecido y amado que nadie saliera de su mandado despues que todos entedieron quien era su general hico alferez general a don pedro de touar cauallero mancebo hijo de don fernando de tobar guarda y mayordomo mayor de la reyna doña Juana nãa natural señora que sea en gloria y maestre de campo a lope de samaniego alcayde de las ataraçanas de mexico cauallero para el cargo bien suficiente capitanes fueron don tristan de arellano don pedro de gueuara hijo de don juan de gueuara y sobrino del conde de oñate don garci lopes de cardenas don rodrigo maldonado cuñado del duque del infantado diego lopes ueinte y quatro de seuilla diego gutierres de la caualleria todos los demas caualleros yban debajo del guion del general por ser peronas señaladas y algunos de ellos fueron despues capitanes y permanecieron en ello por ordenaçion del birey y otros por el general francisco uasques nombrare algunos de aquellos de que tengo memoria que fueron françisco de barrio nuebo un cauallero de granada juan de saldibar françisco de auando juan gallego y melchior dias capitan y alcalde mayor que auia sido de culiacan, q aunque no era cauallero mereçia de su persona el cargo que tubo los demas caualleros que fueron sobresalientes fueron don Alonso manrique de lara don lope de urrea cauallero aragones gomes suares de figueroa luis ramires de uargas juan de sotomayor francisco gorbalan el factor riberos y otros caualleros de que agora no me acuerdo y hombres de mucho calidad capitan de infanteria fue pablo de melgosa burgales y de la artilleria hernando de albarado cauallero montañes digo que con el tiempo e perdido la memoria de muchos buenos hijos dalgo que fuera bueno que los nombrara por que se biera y cognoçiera la racon que tengo de decir que auia para esta jornada la mas lucida gente que sca juntado en indias para yr en demandas de tierras nuebras sino fueran desdichados en lleuar capitan que dexaba rentas en la nueba españa y muger moça noble y generosa que no fueron pocas espuelas para lo que bino a haçer.

Capitulo sexto como se juntaron en conpostela todas las capitanias y salieron en orden para la jornada.

hecho y ordenado por el birey don Antonio de mendoca lo que abemos dicho y hechas las capitanias o capitanes dio luego a la gente de guerra socorros de la caxa de su magestad a las personas mas menesterosas y por parecerle que si salia el campo formado desde mexico haria algunos agrauios por las tierras de los amigos ordeno que se fuesen a juntar a la ciudad de conpostela cabeca del nuebo reyno de galicia ciento, y diez leguas de mexico para que desde alli ordenadamente comencasen su jornada lo que paso en este uiaje no ay para que dar de ello relacion pues al fin todos se juntaron en conpostela el dia de carnes tollendas del año de quarenta y uno y como ubo hechado toda la gente de Mexico dio orden en como pedro de alarcon saliese con dos naujos que estaban en el puerto de la nabidad en la costa del sur y fuese a el puerto de xalisco a tomar la ropa de los soldados que no la pudiesen lleuar para que costa a costa fuese tras del campo porque se tubo entendido que segun la noticia auian de ir por la tierra cerca de la costa de el mar y que por los rios sacariamos los puertos y los nauios siempre tendrian noticia del campo lo qual despues pareçio ser falso y ansi se perdio toda la ropa o por mejor decir la perdio cuya era como adelante se dira asi que despachado y concluido todo el uisorey se partio para conpostela acompañado de muchos caualleros y ricos honbres y tubo el año nuebo de quarenta y uno en pasquaro que es cabeça del obispado de mechuacan y de alli con mucha alegria y placer y grandes recebimientos atrabeso toda la tierra de la nueba españa hasta Conpostela que son como tengo dicho ciento y diez leguas adonde hallo toda la gente junta y bien tratada y hospedada por christobal de oñate que era a la saçon la persona que tenia enpeso aquella gouernación y la auia sostenido y era capitan de toda aquella tierra puesto que francisco uasques era gouernador y llegado con mucha alegria de todos hiço alarde de la gete que embiaba y hallo toda la que abemos señalado y repartio las capitanias y esto hecho otro dia despues de misa a todos juntos ansi capitanes como a soldados el uisorev les hico una muy eloquente y breue oracion encargandoles la fidelidad q debian a su general dandoles bien a entender el probecho que de haçer aquella jornada podia redundar a

si a la conuerçion de aquellas gentes como en pro de los que conquistasen aquella tierra y el seruicio de su magestad y la obligaçion en que le auian puesto para en todo tiempo los faborecer y socorrer y acabada tomo juramento sobre los euagelios en un libro misala todos generalmente asi a capitanes como a soldados aunque por orden que siguirian a su general y harian en aquella jornada y obedecerian todo aquello que por el les fuese mandado lo qual despues cumplieron fielmente como se bera y esto hecho otro dia salio el campo con sus banderas tendidas y el uirey don Antonio le acompaño dos jornados y de alli se despidio dando la buelta para la nueua españa aconpañado de sus amigos.

Capitulo septimo como el campo llego a chiametla y mataron a el maestre de canpo y lo que mas acaeçio hasta llegar a culiacan.

partido que fue el uirey don António el campo camino por sus jornadas y como era forçado lleuar cada uno sus aberes en cauallos y no todos los sabian aparejar y los cauallos salian gordos y holgados en las primeras jornadas ubo grande dificultad y trabajo y muchos dexaron muchas preseas y las daban de gracia a quien las queria por no las cargar y a el fin la necesidad que es maestra con el tiempo los hiço maestros donde se pudiera ber muchos caualleros tornados harrieros y que el que se despreciaba del officio no era tenido por hombre y con estos trabajos que entonces tubieron por grandes llego el canpo en chiametla donde por fastar bastimentos fue forcado de tenerse alli algunos dias en los quales el maestre de campo lope de samaniego con sierta compañia fue a buscar bastimentos y en un pueblo por entrar indiscretamente por un arcabuco en pos de los enemigos lo flecharon por un ojo y le pasaron el celebro de que luego murio alli y flecharon otros cinco o seis compañeros y luego como fue muerto diego lopes ueinte y quatro de seuilla recogio la gente y lo embio a haçer saber a el general y puso guarda en el pueblo y en los bastimentos sabido dio gran turbacion en el campo y fue enterrado y hicieron algunas entradas de dode truxeron bastimentos y algunos presos de los naturales y se ahorcaron a lo menos los que parecieron ser de a quella parte a do murio el maestre de campo.

parece que a el tiempo que el general françisco uasques partio de culiacan con fraymarcos a dar la noticia ya dicha a el bisorey don Antonio de mendoça auia dexado ordenado que saliese el capitan melchior dias y juan de saldibar con una doçena de buenos hombres de culiacan en demada de lo que fray marcos auia bisto y oydo los quales salieron y fueron hasta chichilticale que es principio del despoblado doçientas y ueinte leguas de Culiacan y no hallaron cosa de tomo bolbieron y a el tiempo que el campo queria salir de chiametla llegaron y hablaron a el general y por secreto que se trato la mala nueua luego suena ubo algunos dichos que aunque se doraban no dexaban de dar lustre de lo que eran fray marcos de niça cognociendo la turbaçion de algunos deshaçia aquellos nublados prometiendo ser lo que bieron lo bueno y que el yba alli y poruia el campo en tierra donde hinchesen las manos y cou


frondria?

esto se aplaco y mostraron buen semblante y de alli camino el campo hasta llegar a culiacan haçiendo algunas entradas en tierra de guerra por tomar bastimentos llegaron a dos leguas de la uilla de culiacan uispera de pasqua de resureçion a donde salieron los uecinos a reçebir a su gouernador y le rogaron no entrase en la uilla hasta el segundo dia de pasqua.

Capitulo otauo como el campo entro en la uilla de culiacan y el recebimiento que se hiço y lo que mas acaeçio hasta la partida.

como fuese segundò dia de pasqua de resurecion el campo salio de mañana para entrar en la uilla y en la entrada en un campo esconbrado los de la uilla ordenados anso de guerra a pie y a canallo por sus exquadrones teniendo asetada su artilleria que eran siete piecas de bronce salieron en muestra de querer defender la uilla estaban con ellos alguna parte de n\(\tilde{r}\)os soldados n\(\tilde{r}\)o campo por la misma orden comencaron con ellos una escaramuça y ansi fueron romprendo despues de aber jugado el artilleria de ambas partes de suerte que les fue tomada la uilla por fuerça de armas que fue una alegre demostraçion y reçebimiento aun que no para el artillero que se llebo una mano por aber mandado poner fuego antes que acabase de sacar el atacador de un tiro tomada la uilla fueron luego bieu aposentados y hospedados por los ueçinos que como eran todos hombres, muy honrados en sus propias posadas metieron a todos los caualleros y personas le calidad que yban en el campo aunque auia aposento hecho para todos fuera de la uilla y no les fue algunos uecinos mal gratificado este hospedaje por que como todos benian aderesados de ricos atabios y de alli auian de sacar bastimentos en sus bestias y de fuerça auian de dejar sus preseas muchos quisieron antes dar las a sus huespedes que no ponerlas a la bentura de la mar ni que se las llebase los nabios que auiau benido por la costa siguiendo el campo para tomar el fardaje como ya se dixo ansi que llegados y bien aposentados en la uilla el general por orden del bisorey don Antonio puso alli por capitan y tiniente a fernandarias de saabedra tio de hernandarias de saabedra conde del castellar que fue alguaçil mayor de seuilla y alli reposo el canpo algunos dias porque los uecinos auian cogido aquel año muchos bastimentos y partieron con la gente de nro campo con mucho amor especial cada uno con sus huespedes de manera que no solamente ubo abudançia para gastar alli mas aun ubo para sacar que a el tiempo de la partida salieron mas de seicientas bestias cargadas y los amigos y seruiçio que fueron mas de mill personas, pasados quinse dias el general ordeno de se partir delante con hasta sinquenta de acauallo y pocos peones y la mayor parte de los amigos y dexar el campo que le siguiese desde a quinse dias y dexo por su teniente a don tristan de arellano.

en este comedio antes que se partiese el general aconteçio un caso donoso y yo por tal lo quento y fue que un soldado mançebo que se decia trugillo fingio aber bisto una biçion estando bañandose en el rio y façiendo del disfigurado fue traydo ante el general adonde dio a enten-



der que le auia dicho el demonio que matase a el general y lo casaria con doña beatris su muger y le daria grandes thesoros y otras cosas bien donosas por donde fray marcos de niça hiço algunos sermones atribuyendolo a que el demonio con embidia del bien que de aquella jornada auia de resultar lo queria desbaratar por aquella uia y no solamente paro en esto sino que tambien los frayles que yban en la jornada lo escribieron a sus conbentos y fue causa que por los pulpitos de mexico se dixesen hartas fabulas sobre ello.

El general mando quedar a el truxillo en aquella uilla y que no hiciese la jornada que fue lo que el pretendio quando hiço aquel embuste segun despues pareçio por berdad el general salio con la geute ya dicha siguiendo su jornada y despues el campo como se dira.

Capitulo nueue como el canpo salio de culiacan y llego el general a cibola y el campo a señora y lo que mas acaeçio.

el general como esta dicho salio del ualle de culiacan en seguimiento de su uiaje algo a la ligera lleuando consigo los frayles que ninguno quiso quedar con el campo y a tres jornados un frayle llamado fray Antonio nictoria se quebro un pierna y este frayle era de misa y para que se curase lo bolbieron del camino y despues fue con el campo que no fue poca consolaçion para todos el general y su gente atrabesaron la tierra sin contraste que todo lo que hallaron de pax porque los indios cognoçian a fray marcos y algunos de los que auian ydo con el capitan melchior dias quando auia ydo el y juan de saldibar a descubrir como el general ubo atrabesado lo poblado y llegado a chichilticale principio del despoblado y no bio cosa buena no dexo de sentir alguna tristesa porque aunque la notiçia de lo de adelante era grande no auia quien lo ubiese uisto sino los indios que fueron con el negro que ya los auian tomado en algunas mentiras por todos se sintio mucho ber que la fama de chichilticale se resumia en una casa sin cubierta aruynada puesto que pareçia en otro tiempo aber sido casa fuerte en tiempo que fue poblada y bien se cognocia ser hecha por gentes estrangeras puliticas y guerras benidas de lejos era esta casa de tierra bermeja desde alli prosiguieron el despoblado y llegaron en quinse dias a ocho leguas de cibola a un rio que por yr el agua turbia y bermeja le llamaron el rio bermejo en este rio se hallaron barbos como en españa a qui fue adonde se bieron los primeros indios de aquella tierra que fueron dos que huyeron y fueron a dar mandado y otro dia a dos leguas del pueblo siendo de noche algunos indios en parte segura dieron una grita que aunque la gente estaba apercebida se alteraron algunos en tanta manera que ubo quien hecho la silla a el rebes y estos fueron gente nueba que los diestros luego caualgaron y corrieron el campo los indios huyeron como quien sabia la tierra que ninguno pudo ser abido.

otro dia bien en orden entraron por la tierra poblada y como bieron el primer pueblo que fue cibola fueron tantas las maldiciones que algunos hecharon a fray marcos quales dios no permita le comprehendan.

el es un pueblo pequeño ariscado y apeñuscado que de lejos ay estaneias en la nueva españa que tienen mejor apareucia es pueblo de hasta docientos hombres de guerra de tres y de quatro altos y las casas chicas y poco espaciosas no tienen patios un patio sirue a un barrio auia se juutado alli la geute de la comarca porque es una prouinçia de siete pueblos donde ay otros harto mayores y mas fuertes pueblos que no cibola estas gentes esperaro en el campo hordenados con sus exquadrones a uista del pueblo y como a los requerimientos que le hicieron con las lenguas no quisieron dar la pax antes se mostraban brauos diese santiago en ellos y fueron desbaratados luego y despues fueron a tomar el pueblo que no fue poco dificultoso que como tenian la entrada angosta y torneada a el entrar deribaron a el general con una grau piedra tendido y ansi le mataran sino fuera por don garci lopes de cardenas y hernando de albarado que se deribaron sobre el y le sacaron recibiendo ellos los golpes de piedras que no fueron pocos pero como a la primera furia de los españoles no ay resistençia en menos de una ora se entro y gano el pueblo y se descubrieron los bastimentos que era de lo que mas necesidad auia y de ay adelante toda la prouincia bino de pax.

el campo quo auia quedado a don tristan de arellano partio en seguimiento del general cargados todos de bastimentos las lanças en los onbros todos a pie por sacar cargados los cauallos y no con pequeño trabajo de jornadas en jornadas llegaron a una prouinçia que cabeça de uaca puso por nombre coraçones a causa que alli les ofrecieron muchos coracones de animales y luego la començo a poblar una uilla y poner le nombre sant hieronimo de los coraçones y luego la començo a poblar y bisto que no se podia sustentar la paso despues a un ualle que llamã. persona digo señora y los españoles le llamaron señora y ansi le llemare de aqui adelante desde alli se fue a buscar el puerto el rio abajo a la costa de la mar por saber de los nabios y no los hallaron don rodrigo maldonado que yba por caudillo en busca de los nabios de buelta truxo consigo un indio tam grande y tam alto que el mayor honbre y tan alto quel mayor hombre del campo no le llegaua a el pecho deciase que en a quella costa auia otros indios mas altos alli reposaron las aguas y despues paso el campo y la uilla señora por que auia en aquella comarca bastimentos para poder aguardar mandado del general.

mediado el mes de otubre melchior dias y juan gallego capitanes binieron de çibola el juan gallego para nueba españa y melchior dias para quedar por capitan en la nueba uilla de los coraçones con la gente que alli quedase y para que fuese a descubrir los nabios por aquella costa.

Capitulo decimo como el campo salio de la uilla de senora quedando la uilla poblada y como llego a cibola y lo que le a uino en el camino a el capitan melchior dias yendo en demanda de los nabios y como descubrio el rio del tison.

luego como fue llegado en la uilla de señora melchior dias y juan gallego se publico la partida del campo para cibola y como auia de que-

dar en aquella uilla melchior dias por capitan con ochenta honbres y como juan gallego yba con mensaje para la nueba españa a el bisorey y llebaba en su compañia a fray marcos que no se tubo por seguro quedar en cibola biendo que auia salido su relación falsa en todo porque ni se hallaron los reynos q decia ni ciudades populosas ni riquesas de oro ni pedreria rica que se público ni brocados ni otras cosas que se dixeron por los pulpitos pues luego que esto se publico se repartio la gente que auia de quedar y los demas cargaron de bastimentos y por su orden mediado setiembre se partieron la uia de cibola siguiendo su general don tristan de arellano quedo en esta nueba uilla con la gente de menos estofa y asi nunca dexo de aber de alli adelante motines y contrastes porque como fue partido el canpo el capitan melchoir dias tomo uiente y cinco hombres de los mas escogidos dexando en su lugar a un diego de alcaraz hombre no bien acondicionado para tener gente debaxo de su mando y el salio en demanda de la costa de la mar entre norte y ponieute con guias y abiendo caminado obra de cieto y sinquenta leguas dieron en una prouinçia de getes demasiadamente de altos y membrudos ansi como gigantes aunque gente desnuda y que hacia su abitacion en choças de paja largas a manera de sa hurdas metidas debaxo de tierra que no salia sobre la tierra mas de la paja entraban por la una parte de largo y salian por la otra dormian en una chosa mas de cien personas chicos y grandes lleuaban de peso sobre las cabeças quando se cargauan mas de tres y de quatro quintales biose querer los nãos traer un madero para el fuego y no lo poder traer seis hombres y llegar uno de aquellos y leuantarlo en los braços y ponerselo el solo en la cabeca y lleuallo muy liuianamente.

comen pan de mais cosidoso el rescoldo de la senisa tam grandes como hogasas de castilla grandes. para caminar de unas partes a otras por el gran frio sacan un tison en una mano con que se ban calentãdo la otra y el cuerpo y ansi lo ban trocando a trechos y por esto a un gran rio que ba por aquella tierra lo nobran el rio del tison es poderoso rio y tiene de boca mas de dos leguas por alli tenia media legua de trabesia alli tomo lengua el capitã como los nabios auian estado tres jornadas de alli por bajo hacia la mar y llegados adonde los nabios estubieron que era mas de quinçe leguas el rio arriba de la boca del puerto y hallaron en un arbol escripto aqui llego alarcon a el pie de este arbol ay cartas sacaronse las cartas y por ellas bieron el tiempo que estubieron aguardando nuebas de el campo y como alarcon auía dado la buelta desde alli para la nueba españa con los nabios porque no podia correr adelante porque aquella mar era anco que tornaba a bolber sobre la isla del marques que diçen California y dieron relaçion como la california no era isla sino punto de tierra firme de la buelta de aquel ancon.

uisto esto por el capitan torno a bolber el rio arriba sin ber la mar por buscar bado para pasar a la otra banda para seguir la otra costa y como andubieron cinco o seis jornadas parecioles podrian pasar con balsas y para esto llamaron mucha gente de los de la tierra los quales querian ordenar de hacer salto en los nros y andaban buscando ocaçion oportuna y como bieron que querian pasar acudieron a hacer las balsas con toda prestesa y diligencia por tomar los ansi en el agua y ahogarlos o dibidos de suerte que no se pudiesen faborecer ni ayudar y en este comedio que las balsas se hacian un soldado que auia ydo a campear bido en un mote atrabesar gran numero de gente armada que aguardaban a que pasase la gente dio de ello noticia y secretamente se encerro un indio para saber de el la berdad y como le apretasen dixo toda la orden que tenian ordenada para quando pasasen q era que como ubiesen pasado parte de los nros y parte fuesen por el rio y parte quedasen por pasar que los de las balsas procurasen a hogar los que lleuaban y las demas gente saliese a dar en ambas partes de la tierra y si como tenian cuerpos y fuerças tubieran discriçion y esfuerço ellos saliera con su empresa, bisto su intento el capitan hiço matar secretamente el indio que confeso el hecho y aquella noche se hecho en el rio con una pesga porque los indios no sintiesen que eran sentidos y como otra dia sintieron el reçelo de los nros mostraronse de guerra hechado roçiadas de flechas pero como los cauallos los començaron a alcançar y las lanças los lastimaban sin piadad y los arcabuçeros tambien hacian buenos tiros ubieron de dexar el campo y tomar el monte hasta que no parecio honbre de ellos bino por alli y ansi paso la gente a buen recaudo siendo los amigos balseadores y españoles a las bueltas pasando los cauallos a la par de las balsas donde los dexaremos caminando.

por contar como fue el campo que caminaba para gibola que como yba caminando por su orden y el general lo auia dexado todo de pax por do quiera hallaban la gente de la tierra alegre sin temer y que se dexaban bien mandar y en una prouinçia que se diçe uacapan auia gran cantidad de tunas que los naturales haçen conserua de ellas en cantidad y de esta conserua presentaron mucha y como la gente del campo comio de ella todos cayeron como amodoridos con dolor de cabeça y fiebre de suerte que si los naturales quisieran hicieran gran daño en la gente duro esto ueinti y quatro oras naturales despues que salieron de alli caminando llegaron a chichilticale despues que saliero de alli un dia los de la guardia bieron pasar una manada de carneros y yo los bi y los segui eran de grande cuerpo en demasia el pelo largo los cuernos muy gruesos y grandes para correr enhiestran el rostro y hechã los cuernos sobre el lomo corren mucho por tierra agra que no los pudimos alcançar y los ubimos de dexar.

entrando tres jornadas por el despoblado en la riuera de un rio que esta en unas grandes honduras de barrancas se hallo un cuerno quel general despues de aber lo uisto lo dexo alli para que los de su caupo le biesen que tenia de largo una braça y tam gordo por el naçimiento como el muslo de un hombre en la faieron pareçia mas ser de cabron que de otro animal fue cosa de ber pasando adelante y a quel canpo yba una jornada de çibola començo sobre tarde un gran torbellino de ayre frigidissimo y luego se signio gran lubia de niebe que fue harta

con friçion para la gente de seruiçio el campo camino hasta llegar a unos peñascos de socareñas donde se llego bien noche y cou harto riesgo de los amigos que como eran de la nueba españa y la mayor parte de tierras calientes sintieron mucho la frialdad de aquel dia tanto que ubo harto que haçer otro dia en los reparar y llebar a cauallo yendo los soldados a pie y con este trabajo llego el campo a cibola donde los aguardaba su general hecho el aposento y alli se torno a jütar aunque algunos capitanes y gente faltaua que auian salido a descubrir otras prouinçias.

Capitulo onçe como don pedro de touar descubrio a tusayan o tutahaco y don garci lopes de cardenas bio el rio del tison y lo que mas acaecion.

en el entre tanto que las cosas ya dichas pasaron el general franco uasques como estaba en cibola de pax procuro saber de los de la tierra que prouincias le cayan en comarca y que ellos diesen noticia a sus amigos y uecinos como eran benidos a su tierra cristianos y que no querian otra cosa salbo ser sus amigos y aber noticia de buenas tierras que poblar y que los biniesen aber y comunicar y ansi lo hicieron luego saber en aquellas partes que se comunicaban y trataban con ellos y dieron noticia de una prouncia de siete pueblos de su misma calidad aunque estaban algo discordes que no se trataban con ellos esta prouincia se diçe tusayan esta de cibola ueinte y cinco leguas son pueblos de altos y gente belicosa entre ellos.

el general auia embiado a ellos a don pedro de touar con desisiete hombres de a cauallo y tres o quatro peones fue con ellos un fray juan de padilla frayle françisco que en su mosedad auía sido hombre belicoso llegados que fueron entraron por la tierra tam secretamente que no fueron sentidos de ningun honbre la causa fue que entre prouincia y prouinçia no ay poblados ni caserias ni las gentes salen de sus pueblos mas de hasta sus heredades en especial en aquel tienpo que tenian noticia de que cibola era ganada por gentes ferosissimas que andaban en unos animales que comian gentes y entre los que no auian bisto cauallos era esta notiçia tam grande que les ponia admiraçion y tanto que la gente de los uros llego sobre noche y pudieron llegar a encubrirse se debajo de la barranca del pueblo y estar alli oyendo hablar los naturales en sus casas pero como fue de mañana fueron descubiertos y se pusieron en orden los de la tierra salieron a ellos bien ordenados de arcos y rodelas y porras de madera en ala sin se desconsertar y ubo lugar que las lenguas hablasen con ellos y se les hiçiese requerimientos por ser gente bien entendida pero con todo esto hacian rayas requiriendo que no pasasen los nuestros aquellas rayas hacia sus pueblos que fuesen porte pasaronse algunas rayas andando hablando con ellos bino a tanto que uno se ellos de desmesuro y con una porra dio un golpe a un cauallo en las camas del freno. el fray juan enojado del tiempo que se mal gastaba con ellos dixo a el capitan en berdad yo no se a que benimos aca bisto esto dieron santiago y fue tam supito que derribaron muchos indios y luego fueron desbaratados y huyeron a el pueblo y a

otros no les dieron ese lugar fue tanta la prestesa con que del pueblo salieron de pax con presentes que luego se mando recoger la gente y que no se hiciese mas dano el capitan y los que con el se hallaron buscaron sitio para asentar su real cerca del pueblo y alli se hallaron digo se apearon döde llego la gente de pax diciendo que ellos benian a dar la obidençia por toda la prouinçia y que los queria tener por amigos que recibiesen aquel presente que les daban que era alguna ropa de algodon aunque poca por no lo aber por aquella tierra dieron algunos cueros adobados y mucha harina y piñol y mais y abes de la tierra despues dieron algunas turquesas aunque pocas aquel dia se recogio la gente de la tierra y binieron a dar la obidençia y dieron abiertamente sus pueblos y que entrasen en ellos a tratar comprar y bender y cambiar.

rigese como çibola por ayuntamiento de los mas ançianos tenien sus gouernadores y capitanes seria lados aqui se tubo notiçia de un gran rio y que rio abajo a algunas jornadas auia gêtes muy grandes de cuerpo grande.

como don pedro de touar no llebo mas comicion bolbio de alli y dio esta noticia al general que luego despacho alla a don garci lopes de cardenas con hasta doce conpañeros para ber este rio que como llego a tusayan siendo bien recebido y hospedado de los naturales le dieron guias para proseguir sus jornadas y salieron de alli cargados de bastimentos por que auian de yr por tierra despoblada hasta el poblado que los indios decian que eran mas de ueinte jornadas pues como ubieron andado ueinte jornadas llegaron a las barrancas del rio que puestos a el bado de ellas pareçia al otro bordo que auia mas de tres o quatro leguas por el ayre esta tierra era alta y llena de pinales bajos y encorbados frigidissima debajo del norte que con ser en tiempo caliente no se podia biuir de frio en esta barranca estubieron tres dias buscando la bajada para el rio que parecia de lo alto tendria una braçada de trabesia el agua y por la noticia de los indios tendria media legua de ancho fue la baxada cosa inposible porque acabo de estos tres dias pareciendo les una parte la menos dificultosa se pusieron a abajar por mas ligeros el capitan melgosa y un juan galeras y otro conpañero y tadaron baxando a bista de ellos de los de arriba hasta que los perdieron de uista los bultos quel biso no los alcansaba aber y bolbieron a ora de las quatro de la tarde que no pudieron acabar de bajar por grandes dificultades que hallaron porque lo que arriba parecia façil no lo era antes muy aspero y agro dixeron que auian baxado la tercia parte y que desde donde llegaron parecia el rio muy grande y que conforme a lo que bieron era berdad tener la anchura que los indios decian de lo alto determinaban unos peñol sillas desgarados de la baranca a el parecer de un estado de hombre juran los que baxaron que llegaron a ellos que eran mayores que la torre mayor de seuilla no caminaron mas arrimados a la barranca de el rio porque no auia agua y hasta alli cada dia se desbiaban sobre tarde una legua o dos la tierra adentro en busca de las aguas y como andubiesen otras quatro jornadas las guias dixeron

que no era posible pasar adelante porque no auia agua en tres ni quatro jornadas porque ellos quando caminauan por alli sacaban mugeres cargadas de agua en calabaços y que en aquellas jornadas enterraban los calabaços del agua para la buelta y que lo que caminaban los nuestros en dos dias lo caminaban ellos en uno.

este rio era el del tison mucho mas hacia los nacimientos del que no por donde lo auian pasado melchior dias y su gente estos indios eran de la misma calidad segun despues pareçio desde alli dieron la buelta que no tubo mas efecto aquella jornado y de camino bieron un descolgadero de aguas que baxaban de una peña y supieron de las guias que unos rasimos que colgauan como sinos de christal era sal y fueron alla y cogieron cantidad de ella que trugeron y repartieron quando llegaron en cibola donde por escripto dieron quenta a su general de lo que bieron por que auia ydo con don garçi lopes un pedro de sotomayor que yba por coronista de el campo aquellos pueblos de aquella prouinçia quedaron de paz que nunca mas se bicitaron ni se supo ni procuro buscar otros poblados por aquella uia.

Capitulo doçe como binieron a cibola gentes de cicuye a ber los christianos y como fue her^{do} de aluarado a ber las uacas.

en el comedio que andaban en estos descubrimientos binieron a cibola siertos indios de un pueblo que esta de alli setenta leguas la tierra adentro al oriente de aquella prouincia a quien nombran cicuye benia entre ellos un capitan a quien los nros pusieron por nombre bigotès por que traya los mostachos largos era mançebo alto y bien dispuesto y robusto de rostro este dixo al general como ellos benian a le seruir por la noticia que les auian dado para que se les ofreciese por amigos y que si auian de yr por su tierra los tubiesen por tales amigos hicieron sierto presente de cueros adobados y rodelas v capacetes fue recebido con mucho amor y dio les el general basos de bidrio y quetas margaritas y caxcabeles que los tubieron en mucho como cosa nunca por ellos uista dieron notiçia de uacas que por una que uno de ellos traya pintada en las carnes se saco ser uaca que por los cueros no se podia entender a causa quel pelo era merino y burelado tanto que no se podia saber de que eran aquellos cueros ordeno el general que fuese con ellos hernando de aluarado con ueinte compañeros y ochenta dias de comicion y quien bolbiese a dar relaçion de lo que hallauan este capitan aluarado prosiguio su jornada y a cinco jornadas llegaron a un pueblo que estaba sobre un peñol deciase acuco era de obra de doçientos hombres de guerra salteadores temidos por toda la tierra y comarca el pueblo era fortissimo porque estaba sobre la entrada del peñol que por todas partes era de peña tajada en tan grande altura que tubiera un arcabuz bien que haçer en hechar una pelota en lo alto del tenia una sola subida de escalera hècha a mano que comencaba sobre un repecho que hacia aquella parte haçia la tierra esta escalera era ancha de obra de docientos escalones hasta llegar a la peña auia otra luego angosta arrimada a la peña de obra de cien escalones y en el remate de ella auian de subir por la peña obra de tres estados por agugeros dode hincaban las puntas de los pies y se asian con las manos en lo alto auia una albarrada de piedra seca y grade que sin se descubrir podian derribar tanta que no fuese poderoso ningun exercito a les entrar en lo alto auia espacio pa sembrar y coger gran cantidad de maix y cisternas para recoger nieue y agua esta gente salio de guerra abajo en lo llano y no aprobechaba con ellos ninguna buena racon haciendo ravas y queriendo defender que no las pasasen los nuestros y como bieron que se les dio un apreton luego dieron la placa digo la pax antes que se les hiciese daño hicieron sus serimonias de pax que llegar a los cauallos v tomar del sudor y untarse con el y hacer cruces con los dedos de las manos y aun que la pax mas figa es trabarse las manos una con otra y esta guardan estos inbiolablemente dieron gran cantidad de gallos de papada muy grandes mucho pan y cueros de benado adobados y piñoles y harina y mais.

de alli en tres jornadas llegaron a una prouinçia que se dice triguex salio toda de pax biendo que yban con bigotes hombres temido por todas aquellas prouinçias de alli embio aluarado a dar auiso a el general para que se biniese a inbernar aquella tierra que no poco se holgo el general con la nueba que la tierra yba mejorando de alli a cinco jornadas llego a cicuye un pueblo muy fuerte de quatro altos los del pueblo salieron a recebir a herdo de aluarado y a su capitan con muestras de alegria y lo metieron en el pueblo con atambores y gaitas que alli ay muchos a manera de pifanos y le hiçieron grade presente de ropa y turquesas que las ay en aquella tierra en cantidad alli holgaron algunos dias y tomaron lengua de un indio esclabo natural de la tierra de aquella parte que ba hacia la florida ques la parte que don ferdo de soto descubrio en lo ultimo la tierra adentro este dio notiçia que no debiera de grandes poblados llebolo hernando de aluarado por guia para las uacas y fueron tantas y tales cosas las que dixo de las riqueças de oro y plata que auia en su tierra que no curaron de buscar las uacas mas de quanto bieron algunas pocas luego bolbieron por dar a el general la rica noticia a el indio llamaron turco porque lo parecia en el aspecto y a esta sacon el general auia embiado a don garcia lopes de lopes de cardenas a tiguex con gente a haçer el aposeto para lleuar alli a inbernar el campo que a la sason auia llegado de señora y quando hernando de albarado llego a tiguex de buelta de cicuye hallo a don garcia lopes de cardenas y fue necesario que no pasase adelante y como los naturales les inportase que biesen digo diesen a donde se aposentasen los españoles fue les forçado desamparar un pueblo y recogerse ellos a los otros de sus amigos y no llebaron mas que sus personas y ropas y alli se descubrio noticia de muchos pueblos debajo del norte que creo fuera harto mejor seguir aquella uia que no a el turco que fue causa de todo el mal suseso que ubo.

Capitulo trece como el general llego con poca gente la uia de tutahaco y dexo el campo a don tristan que lo llebo a tiguex.

todas estas cosas ya dichas auian pasado quando don tristan de arellano llego de señora en cibola y como llego luego el general por noticia que tenia de una prouincia de ocho pueblos tomo treinta hombres de los mas descansados y fue por la uer y de alli tomar la buelta de tiguex con buenas guias que lleuaba y dexo ordenado que como descansase la gente ueinte dias don tristan de arellano saliese con el campo la uia derecha de tiguex y asi siguio su camino donde le acontecio que desde un dia q salieron de un aposento hasta tercero dia a medio dia que bieron una sierra nebada donde fueron a buscar agua no la bebieron ellos ni sus cauallos ni el seruicio pudo soportala por el gran frio aun que con gran trabajo en ocho jornadas llegaron a tutahaco y alli se supo que aquel rio abaxo auia otros pueblos estos salieron de pax son pueblos de terrados como los de tiguex y del mismo traje salio el general de alli bisitando toda la probincia el rio arriba hasta llegar a tíguex donde hallo a hernando de aluarado y a el turco que no pocas fueron las alegrias que hico con tam buena nueba porque decia que auja en su tierra un rio en tierra llana que tenia dos leguas de ancho a donde auia peces tan grandes como cauallos y gran numero de canoas grandissimas de mas de a ueinte remeros por banda y que lleuaban nelas y que los señores yban a popa sentados debajo de toldos y en la proa una grande aguila de oro decia mas quel señor de aquella tierra dormia la siesta debajo de un grande arbol donde estaban colgados gran cantidad de caxcabeles de oro que con el ayre le dabã solas decia mas quel comun seruicio de todos en general era plata labrada y los jarros platos y escudillas eran de oro llamaba a el oro Acochis diose le a el presente credito por la eficaçia con que lo deçia y porque le enseñaron joyas de alaton y oliolo y decia que no era oro y el oro y la plata cognoçia muy bien y de los otros metales no hacia caso de ellos. embio el general a hernando de albarado otra bez a cicuyc a pedir unos brasaletes de oro que decia este turco que le tomaron a el tiempo que lo prendieron albarado fue y los del pueblo recibieron como amigo y como pidio los bracaletes negaron los por todas uias diciendo quel turco los engañaba y que mentia el capitan aluarado biendo que no auía remedio procuro que biniese a su tienda el capitan bigotes y el gouernador y benidos prendio les en cadenalos del pueblo lo salieron de guerra hechando flechas y denostando a hernando de albarado diçiendole de honbre que quebrantaba la fee y amistad herdo de albarado partio con ellos a tiguex al general donde los tubieron presos mas de seis meseis despues que fue el principio de desacreditar la palabra que de alli adelante se les daba de paz como se ucra por lo que despues suçedio.

Capitulo catorce como el campo salio de sibola para tiguex y lo que les acaeçio en el camino con niebe.

ya abemos dicho como quando el general salio de çibola dexo mandado a don tristan de arellano saliese desde a ueinte dias lo qual se hiço que como bido que la gente estaba ya descansada y probeydos de bastimentos y gauosos de salir en busca de su general salio con su gente la buelta de tigues y el primero dia fuerou a haçer aposento a un pueblo de aquella probinçia el mejor mayor y mas hermoso solo este pueblo tiene casas de siete altos que son casas particulares que siruen en el pueblo como de fortaleças que son superiores a las otras y salen por encima como torres y en ellas ay troneras y saeteras para defender los altos por que como los pueblos no tienen calles y los terrados son parejos y comunes anse de ganar primero los altos y estas casas mayores es la defença de ellos alli nos començo a nebar y faboreçiose la gente solas las aues digo alaues del pueblo que salen a fuera unos como balcones con pilares de madera por baxo por que comunmête se mandan por escaleras que suben a aquellos balcones que por baxo no tienen puertas.

como dexo de nebar salío de alli el campo su camino y como ya el tiempo lo lleuaba que era entrada de diçiembre en diez dias que tardo el canpo no dexo de nebar sobre tarde y casi todas las noches de suerte que para haçer los aposentos donde llegaban anian de apalancar un coldo de niebe y mas no se bio camino empero las guias atino guiaban cognociendo la tierra ay por toda la tierra sauinas y pinos haciase de ello grandes hogueras quel humo y calor haçia a la niebe que caya que se desbiase una braça y dos a la redonda del fuego era nieue seca que aunque cay medio estado sobre el fardaje no mojaba y con sacudilla caya y quedaba el hato linpio como caya toda la noche cubria de tal manera el fardaje y los soldados en sus lechos que si de supito alguien diera en el campo no biera otra cosa que montones de niebe y los cauallos annque fuese medio estado se soportaba y antes daba calor a los que estaban debajo.

paso el campo por Acuco el gran peñol y como estaban de paz hiçieron buen hospedaje dando bastimentos y abes aŭque ella es poca gente como tengo dicho a lo alto subieron muchos compañeros por lo ber y los pasos de la peña con gran dificultad por no lo aber usado porque los naturales lo suben y bajan tam liberalmente que ban cargados de bastimentos y las mugeres con agua y parece que no tocan las manos y los nros para subir auian de dar las armas los unos a los otros por el paso arriba.

desde alli pasaron a tiguex donde fueron bien recebidos y aposentados y la tam buena nueba del turco que no dio poca alegria segun alibiaba los trabajos aunque quando el campo llego hallamos aleada aquella tierra o probincia por ocaçion que para ello ubo que no fue pequeña como se dira y auian ya los nros quemado un pueblo un dia antes que el campo llegase y bolbian a el aposento.

Capitulo quinçe como se alço tiguex y el castigo que en ellos ubo sin que lo ubiese en el causador.

dicho sea como el general llego a tiguex donde hallo a don garci lopes de cardenas y a hernando de albarado y como lo torno a embiar a cicuye y truxo preso a el capitan bigotes y a el gouernador del pueblo que

14 ETH-28

era uu hombre anciano de esta pricion los tiguex no sintieron bien juntose con esto q el general quiso recoger alguna ropa para repartir a la gente de guerra v para esto hico llamar a un indio principal de tiguex que va se tenia con el mucho conosimiento y conbersacion a quien los nuestros llamauan juan aleman por un juan aleman que estaba en mexico a quien decian parecer a queste hablo el general diciendo que le probeyese de tresientas pieças de ropa o mas que auia menester para dar a su gente el dixo que aquello no era a el hacer lo sino a los gouernadores y que sobre ello era menester entrar en consulta y repartirse por los pueblos y que era menester pedir lo particularmente a cada pueblo por si ordenolo ausi el general y que lo fuesen a pedir siertos hombres señalados de los que con el estaban y como eran doce pueblos que fuesen unos por la una parte del rio y otros por la otra y como fuese de manos aboca no les dierou lugar de se consultar ni tratar sobre ello y como llegaria a el pueblo luego se les pedia y lo abian de dar porque ubiese lugar de pasar adelante y con esto no tenian mas lugar de quitarse los pellones de encima y darlos hasta que llegase el numero que se les pedia y algunos soldados de los que alli yban que los cogedores les daban algunas mantas o pellones sino eran tales y bian algun indio con otra mejor trocabanse la sin tener mas respecto ni saber la calidad del que despojaban que no poco sintieron esto allende de lo dicho del pueblo del aposento salio un sobre saliente que por su honra no le nombrare y fue a otro pueblo una legua de alli y biendo una muger hermosa llamo a su marido que le tubiese el cauallo de rienda en lo bajo y el subio a lo alto y como el pueblo se mandaba por lo alto creyo el indio que yba a otra parte y detenido alli ubo sierto rumor y el bajo y tomo su cauallo y fuese el indio subio y supo que auia forçado o querido forçar a su muger y juntamente con las personas de calidad del pueblo se uino a quexar diciendo que un hombre le auia forçado a su muger y conto como auia pasado y como el general hiço pareçer todos los soldados y personas que con el estabau y el indio no lo conocio o por aberse mudado la ropa o por alguna otra ocacion que para ello ubo pero dixo que conoceria el cauallo porq lo tubo de rienda fue lleuado por las canallerisas y hallo un cauallo enmantado hobero y dixo que su dueño de aquel cauallo era el dueño nego biendo quel no abia conoçido y pudo ser que se herro en el cauallo finalmente el se fue sin aber en mienda de lo que pedia otra dia uino un indio del canpo que guardaba los cauallos herido y huyendo diciendo que le aujan muerto un compañero y que los indios de la tierra se llebarian los cauallos ante cogidos hacia sus pueblos fueron a recoger los cauallos y faltaron muchos v siete mulas del general.

otro dia fue don garci lopes de cardenas a ber los pueblos y tomar de ellos lengua y hallo los pueblos serrados con palenques y gran grita detro corriendo los cauallos como en coso de toros y flechandolos y todos de guerra no pudo haçer cosa por que no salieron a el campo que como son pueblos fuertes no les pudieron enojar luego ordeno el general que don garçi lopes de cardenas fuese a çercar un pueblo con toda la

demas gente y este pueblo era donde se hiço el mayor daño y es donde acaeçio lo de la india fueron muchos capitanes que auian ydo delante con el general como fue juan de saldiuar y barrio nuebo y diego lopes y melgosa tomaron a los indios tam de sobresalto que luego les ganaron los altos con mucho riesgo porque les hirieron muchos de los nuestros por saeteras que hacian por de dentro de las casas estubieron los nuestros en lo alto a mucho riesgo el dia y la noche y parte de otro dia haciendo buenos tiros de ballestas y arcabuces la gente de a cauallo en el campo con muchos amigos de la nueba españa y daban por los sotanos que aujan aportillado grandes humasos de suerte que pidieron la paz hallaronse aquella parte pablos de melgosa y diego lopes ueinti quatro de seuilla y respondieronles co las mismas señales que ellos hacian de paz que es hacer la cruz y ellos luego soltaron las armas y se dieron a md llebabanlos a la tienda de don garçia el qual segun se dixo no supo de la paz v crevo que de su boluntad se daban como hombres benzidos y como tenia mandado del general que no los tomase a uida porque se hiciese castigo y los demas temiesen mando que luego hincasen docientos palos para los quemar biuos no ubo quien le dixese de la paz que les auian dado que los soldados tan poco lo sabian y los que la dieron se lo callaron que no hiçieron caso de ello pues como los enemigos bieron que los yban atando y los començaban a quemar obra de çien hombres que estaban en la tienda se començaron a haçer fuertes y defenderse con lo que estaba dentro y con palos que salian a tomar la gente nuestra de a pie dan en la tieda por todas partes estocadas que los hacian desmanparar la tienda y dio luego la gente de a cauallo en ellos y como la tierra era llana no les quedo hombre a uida sino fueron algunos que se auian quedado escondidos en el pueblo que huyeron a quella noche y dieron mandado por toda la tierra como no les guardaron la paz que les dieron que fue despues harto mal y como esto fue hecho y luego les nebase desampararon el pueblo y bolbieronse a el aposento a el tiepo que llegaba el campo de cibola.

Capitulo desiseis- como se puso cerco a tiguex y se gano y lo que mas acontencio mediante el cerco.

como ya e contado quando acabaron de gañar aquel pueblo començo a nebar en aquella tierra y nebo de suerte que en aquellos dos meses no se pudo haçer nada salbo yr por los caminos a les abisar que biniesen de pax y que serian perdonados dandoles todo seguro a lo qual ellos respondieron que no se fiarian de quien no sabia guardar la fe que daban que se acordasen que tenian preso a bigotes y que en el pueblo quemado no les guardaron la paz fue uno de los que fueron a les haçer estos requerimientos don garcia lopes de cardenas que salio con obra de treinta compañeros un dia y fue a el pueblo de tiguex y a hablar con juan aleman y aunque estaban de guerra binieron a hablalle y le dixeron que si queria hablar con ellos q se apease y se llegauan a el a hablar de paz y que se desbiase la gente de a cauallo y harian apartar su gente

y llegaron a el el juan aleman y otro capitan del pueblo y fue hecho ansi como lo pedian y a que estaba cerca de ellos dixeron que ellos no travan armas que se las quitase don garcia lopes lo hico por mas los asegurar co gana que tenia de los traer de paz y como llego a ellos el juan aleman lo bino a abracar en tanto los dos que con el benian sacaron dos macetas que secretamente trayan a las espaldas y dieronle sobre la celada dos tales golpes que casi lo aturdieron hallaron dos soldados de a cauallo cerca que no se auian querido apartar aunque les fue mandado y arremetieron con tanta presteça que lo sacaron de entre sus manos aunque no puedieron enojar a los enemigos por tener la acogida cerca y grandes rosiadas de flechas que luego binieron sobre ellos y a el uno le atrabesaron el cauallo por las narises la gente de acauallo llego toda de tropel y sacaron a su capitan de la priesa sin poder dañar a los enemigos antes salieron muchos de los nros mal heridos y asi se retiraron quedando algunos haciendo rostro don garçia lopes de cardenas con parte de la gente paso a otro pueblo que estaba media legua adelante porque en estos dos lugares se auia recogido toda la mas gente de aquellos pueblos y como de los requerimientos que les hiçieron no hiçieron caso ni de dar la paz antes con grandes gritos tiraban flechas de lo alto y se bolbio a la compañía que auia quedado haciendo rostro a el pueblo de tiguex entonces salieron los del pueblo en gran cantidad los nros a media rienda dieron muestra que huyan de suerte que sacaron los enemigos a lo llano y rebulbierou sobre ellos de manera que se tendieron algunos de los mas señalados los demas se recogieron al pueblo y a lo alto y ansi se bolbio este capitan a el aposento.

el general luego como esto paso ordeno delos yr acercar y salio un dia con su gente bien ordenada y con algunas escalas llegado asento su real junto a el pueblo y luego dieron el combate pero como los enemigos auia muchos dias que se pertrechaban hecharon tanta piedra sobre los nros que a muchos tendieron en tierra y hirieron de flechas cerca de cien hombres de que despues murieron algunos por mala cura de un mal surugano que yba en el campo el cerco duro sinquenta dias en los quales algunas ueces se les dieron sobresaltos y lo que mas les aquexo fue que no tenian agua y hicierou dentro del pueblo un poso de grandissima hondura y no pudieron sacar agua antes se les derrumbo a el tiempo que lo hacian y les mato treinta personas murieron de los cercados docientos hombres de dentro en los combates y un dia que se les dio un combate recio mataron de los nros a francisco de obando capitan y maestre de campo que auia sido todo el tiempo que don garcia lopes de cardenas andubo en los descubrimientos ya dichos y a un francisco de pobares buen hidalgo a francisco de obando metieron en el pueblo que los nros no lo pudieron defender q no poco se sintio por ser como era persona seũalada y por si tam honrado afable y bien quisto que era marauilla antes que se acabase de ganar un dia llamaron a habla y sabida su demanda fue decir que tenian cognocido que las mugeres ni a los niños no haciamos mal que querian dar sus mugeres y hijos por que les gastaban el agua no se pudo acabar con ellos que se diesen de paz diciendo que no les guardaria la palabra y asi dieron obra de cien personas de niños y mugeres que no quisieron salir mas y mientras las dieron estubieron los nros a cauallo en ala delante del pueblo don lope de urrea a cauallo y sin celada andaba recibiendo en los braços los niũos y niñas y como ya no quisieron dar mas el don lope les inportunaba que se diesen de pax haçiendo les grandes promeças de seguridad ellos le dixeron que se desbiase que no era su noluntad de se fiar de gente que no guardaba la amistad ni palabra que daban y como no se quisiese desbiar salio uno con un arço a flechar y con una flecha y amenasolo con ella que se la tiraria sino se vba de alli v por boces que le dieron que se pusiese la celada no quiso diciendo que mientras alli estubiese no le harian mal y como el indio bido que no se queria yr tiro y hincole la flecha par de las manos de el cauallo y en arco luego otra y torno le a decir que se fuese sino que le tirarian de beras el don lope se puso su celada y paso ante paso se uino a meter entre los de a cauallo sin que recibiese enojo de ellos y como le bieron que va estaba en salbo con gran grita y alarido comencaron arrociar flecheria el general no quiso que por a quel dia se les diese bateria por ber si los podiau traer por alguna uia de paz lo qual ellos jamas quisieron.

desde a quinçe dias determinaron de salir una noche y ausi lo hicieron y tomando en medio las mugeres salieron a el quarto de la modorra uelauañ aquel quarto quarenta de a cauallo y dando aclarma los del quartel de don rodrigo maldonado dieron en ellos los enemigos derribaron un español muerto y un cauallo y hirieron a otros pero ubieron los de romper y haçer matança en ellos hasta que retirandose dieron consigo en el rio que yba corriente y frigidissimo y como la gente del real acudio presto fueron pocos los que escaparon de muertos o heridos otro dia pasaron el rio la gente del real y hallaron muchos heridos que la gran frialdad los auia deribado en el campo y trayan los para curar y siruirse de ellos y ansi se acabo aquel çerco y se gano el pueblo aun que algunos que quedaron en el pueblo se rrecibieron en un barrio y fueron tomados en pocos dias.

el otro pueblo grande mediāte de çerco le auian ganado dos capitanes que fueron don diego de gueuara y juº de saldibar que yendo les una madrugada a echar una çelada para coger en ella sierta gente de guerra que acostumbraba a salir cada mañana a haçer muestra por poner algun temor en nño real las espias que teniã puestas para quando los biesen benir bieron como saliã gentes y caminaban haçia la tierra salieron de la çelada y fueron para el pueblo y bieron huir la gente y siguieron la haciendo en ellos matança como de esto se dio mandado salio gente del real que fueron sobre el pueblo y lo saquearon prediendo toda la gente que en el hallaron en que ubo obra de çien mugeres y niños acabose este çerco en fin de marco del año de quarenta y dos en el qual tiempo acaecieron otras cosas de que podria dar notiçia que por no cortar el hilo las he dexado pero deçir sean agora porque conbienese sepan para entender lo de adelante.

Capitulo desisiete como binieron a el campo mensajeros del ualle de señora y como murio el capitan melchior dias en la jornada de tizon.

ya diximos como melchior dias el capitan auia pasado en balsas el rio del tiçon para proseguir adelante el descubrimiento de aquella costa pues a el tiempo que se acabo de ercollegaron mensajeros a el canpo de la uilla de san hieronimo con cartas de diego de alarcon que auia quedado alli en lugar del melchior dias trayan nuebas como melchior dias auia muerto en la demanda que lleuaba y la gente se auia buelto sin ber cosa de lo que deseaban y paso el caso desta manera.

como ubieron pasado el rio caminaron en demanda de la costa que por alli ya daba la buelta sobre el sur o entre sur y oriente porque aquel ancon de mar entra derecho al norte y este rio entre en el remate del ancon trayendo sus corrientes debaxo del norte y corre a el sur yedo como yban caminando dieron en unos medaños de cenisa ferbiente que no podia nadie entrar a ellos porque fuera entrarse a hogar en la mar la tierra que hollaban temblaba como tenpano que pareçia que estaban debaxo algunos lagos parecio cosa admirable que asi herbia la cenisa en algunas partes que parecia cosa infernal y desbiando se de aqui por el peligro que parecia que llebauan y por la falta del agua uu dia un lebrel que lleuaba un soldado antojo se le dar tras de unos carneros que llebauan para bastimento y como el capitan lo bido arronjole la lança de enquentro vendo corriendo y hincola en tierra y no pudiendo detener el cauallo fue sobre la lança y enclabose la por el muslo que le salio el hierro a la ingle y le rompio la begiga bisto esto los soldados dieron la buelta con su capitan siendo teniendo cada dia refriegas con los indios que auian quedado rebelados bibio obra de ueinte dias que por le traer pasaron gran trabajo y asi bolbieron hasta que murio con buena orden sin perder un honbre ya yban saliendo de lo mas trabajoso llegados a señora hiço alcaraz los mensajeros ya dichos haciendolo saber y como algunos soldados estaban mal asentados y procuraban algunos motines y como auía sentenciado a la horca a dos que despues se le auían huydo de la pricion.

el general bisto esto enbio a quella uilla a don pedro de touar para que entresacase alguna gente y para que llebase consigo mensajeros que embiaba a el uisorey don Antonio de mendoça con recaudos de lo acontecido y la buena nueba del turco.

don pedro de touar fue y llegado alla hallo que auian los naturales de aquella probinçia muerto con una flecha de yerba a un soldado de una muy pequeña herida en una mano sobre esto auian ydo alla algunos soldados y no fueron bien recebidos don pedro de tobar embio a diego de alcaraz con gente aprender a los prinçipales y señores de un pueblo que llaman el ualle de los uellacos que esta en alto llegado alla los prendieron y presos parecio le a diego de alcaraz de los soltar a trueque de que diesen algun hilo y ropa y otras cosas de que los soldados tenian necesidad biendose sueltos alsarose de guerra y subieron a ellos y como estaban fuertes y tenian yerba mataron algunos españoles y hirieron otros que despues murieron en el camino bolbiendose retirandose para

su uilla y sino lleuaran consigo amigos de los coraçones lo pasaron peor bolbieron a la uilla dexando muertos desisiete soldados de la yerba que con pequeña herida morian rabiando rompiendose las carnes con un pesteleucial hedor inconportable bisto por don pedro de touar el daño pareçiendoles que no quedaban seguros en aquella uilla la paso quarenta leguas mas haçia çibola al ualle del suya donde los dexaremos por contar lo que a bino a el general cou el campo despues del cerco de tiguex.

Capitulo desiocho como el general procuro dexar asentada la tierra para ir en demanda de quisuira donde deçia el turco auia el principio de la riqueça.

mediante el cerco de tiguex el general quiso yr a cicuye llebando consigo a el gouernador para lo poner en libertad con promesas que quando saliese para quiuira daria libertad a bigotes y lo dexaria en su pueblo y como llego a cicuye fue recibido de paz y entro en el pueblo con algunos soldados ellos recibieron a su gouernador con mucho amor y fiesta bisto que ubo el pueblo y hablado a los naturales dio la buelta para su canpo quedando cicuye de paz cou esperança de cobrar su capitan bigotes.

acabado que fue el çerco como ya abemos dicho embio un capitan a chia un buen pueblo y de mucha gente que auia embiado a dar la obidençia que estaba desbiado del rio al poniente quatro leguas y hallaronle de paz a qui se dieron aguardar quatro tiros de bronçe questaban mal acondiçionados tambien fueron a quirix probincia de siete pueblos seis compañeros y en el primer pueblo que seria de çien ueçinos huyeron que no osaron a esperar a los nros y los fueron atajar arrienda suelta y los bolbieron a el pueblo a sus casas con toda seguridad y de alli abisaron a los demas pueblos y los aseguraron y asi poco a poco se fue asegurando toda la comarca en tanto quel rio se deshelaba y se dexaba badear para dar lugar a la jornada aunque los doçe pueblos de tiguex nunca en todo el tiempo que por alli estubo el campo se poblo ninguno por seguridad ninguna que se les diese.

y como el rio fue deshelado que lo auia estado casi quatro meses que se pasaba por ençima del yelo a cauallo ordenose la partida para quibira donde decia el turco que auia algun oro y plata aunque no tanto como en Arche [Arche?] y los guaes ya auia algunos del campo sospechosos del turco porque mediante el cerco tenia cargo del un español que se llamaua seruantes y este español juro con solenidad que auia bisto a el turco hablar en una olla de agua con el demonio y que teniendolo el debaxo de llaue que nadie podia hablar con el le auia preguntado el turco a el que a quien auian muerto de los cristianos los de tiguex y el le dixo que a no nadie y el turco le respondio mientes que çinco christianos an muerto y a un capitan y que el geruantes biendo que decia berdad se lo conçedio por saber del quien se lo auia dicho y el turco le dixo quel lo sabia por si y que para aquello no auia necesidad que nadie se lo dixese y por esto lo espio y bio hablar con el demonio en la olla como e dicho.

con todo esto se hiço alarde para salir de tiguex a este tiempo llegaron gentes de cibola a ber a el general y el general les encargo el buen tratamiento de los españoles que biniesen de señora con don pedro de touar y les dio cartas que le diesen a don pedro en que le daba abiso de lo que debia de haçer y como abia de yr en busca del campo y que hallaria cartas debajo de las cruçes en las jornadas que el campo abia de haçer salio el campo de tiguex a çinco de mayo la buelta de cicuyc que como tengo dicho son ueinte y cinco jornadas digo leguas de alli lleuando de alli a bigotes llegado alla les dio a su capitan que ya andaba suelto con guardia el pueblo se holgo mucho con el y estubieron de paz y dieron bastimentos y bigotes y el gouernador dieron a el general un mancebete que se deçia xabe natural de quiuira para que del se informasen de la tierra este deçia que abia oro y plata pero no tanto como deçia el turco toda uia el turco se afirmaua y fue por guia y asi salio el campo de alli.

Capitulo desinueue como salieron en demanda de quiuira y lo que acontecio en el camino.

salio el campo de cicuye dexando el pueblo de paz y a lo que parecio contento y obligado a mautener la amistad por les aber restituydo su gouernador y capitan y caminando para salir a lo llano que esta pasada toda la cordillera a quatro dias andados de camino dieron en un rio de gran corriente hondo que baxaba de hacia cicuye y a queste se puso nombre el rio de cicuye detubieron se aqui por haçer puente para le pasar acabose en quatro dias con toda diligençia y prestesa hecha paso todo. el campo y ganados por ella y a otras diez jornadas dieron en unas racherias de gente alarabe que por alli son llamados querechos y auia dos dias que se auian uisto uacas esta gente biuen en tiendas de cueros de uacas adobados andan tras las uaças haçiendo carne estos aun que bieron não campo no hiçieron mudamiento ni se alteraron antes salieron de sus tiendas a ber esentamente y luego binieron a hablar con la auanguardia y dixeron que se a el campo y el general hablo con ellos y como ya ellos auian hablado con el turco que yba en la auanguardia coformaron con el en quanto deçia era gente muy entendida por señas que pareçiã que lo decian y lo daban tan bien a entender que no auia mas necesidad de interprete estos dixeron que baxando haçia do sale el sol auia un rio muy grande y que yria por la riuera del por poblados nouenta dias sin quebrar de poblado en poblado deçian quese decia lo primero del poblado haxa y que el rio era de mas de una legua de ancho y que auia muchas canoas estos salieron de alli otro dia con harrias de perros en que llebabã sus aberes desde a dos dias que todauia caminaba el campo a el rumbo que auian salido de lo poblado que era entre norte y oriente mas haçia el norte se bieron otros querechos rancheados y grande numero de uacas que ya parecia cosa increibble estos dieron gradissima notiçia de poblados todo a el oriente de donde nos hallamos a qui se quebro don garçia un braço y se perdio un español que salio a casa y no aserto a boluer al real por ser la tierra muy llana decia el turco que auia a haya una o dos jornadas el general embio adelante a

el capitan diego lopes a la ligera con diez compañeros dandole rumbo por una guia de mar haçia adonde salia el sol que caminase dos dias a toda priesa y descubriese a haxa y bolbiese a se topar con el canpo otro dia salio por el mesmo rumbo y fue tanto el ganado que se topo que los que yban eu la auanguardia cogiero por delante un gran numero de toros y como huyan y unos a otros serrenpugaban dieron en una barranca y cayo tanto ganado dentro que la emparejaron y el demas ganado paso por ençima la gete de a cauallo que yba en pos de ellos cayeron sobre el ganado sin saber lo que haçian tres cauallos de los que cayeron ensillados y enfrenados se fueron entre las bacas que no pudieron mas ser abidos.

Como a el general le parecio que seria ya de buelta diego lopes hiço que seis compañeros siguisen una ribera arriba de un pequeño rio y otros tantos la riuera abajo y que se mirase por el rastro de los cauallos en las entradas o las salidas del rio porque por la tierra no es posible hallarse rastro porque la yerua en pisañdola se torna a leuantar hallose por donde auian ydo y fue bentura que a las bueltas auian ydo indios del campo en busca de fruta una gran legua de donde se hallo rastro y toparon con ellos y ansi bajaron el rio abajo a el real y dieron por nueua a el general que en ueinte leguas que auian andado no auian uisto otra cosa sino uacas y çielo yba en el campo otro indio pintado natural de quiuira que se deçia sopete este indio siempre dixo que el turco mentia y por esto no haçian caso del y aunque en esta saçon tambien lo deçia como los querechos auian informado con el y el y sopete no era creydo.

desde aqui embio el general delante a don rodrigo maldonado con su compañia el qual camino quatro dias y llego a una barranca grande como las de colima y hallo en lo bajo de ella gran rancheria de gente por aqui auia atrabesado cabeça de uaca y dorantes aqui presetaron a don rodrigo un monton de cueros adobados y otras cosas y una tienda tau grande como una casa en alto lo qual mando que asi la guardasen hasta quel campo llegase y embio copañeros que guiasen el campo haçia aquella parte porque no se perdiesen aunque auian ydo haçiendo mojones de guesos y boñigas para que el campo se siguiese y desta manera se guiaba ya el campo tras la abanguardia.

llego el general con su campo y como bio tan gran multitud de cueros penso los repartir cō la gente y hiço poner guardas para que mirasen por ellos pero como la gente llego y bieron los companeros que el general embiaba algunos hombres particulares con señas para que les diesen las guardas algunos cueros y los andaban a escoger enojados de que no se repartia cō orden dan saco mano y en menos de quarto de ora no dexaron sino el suelo limpio.

los naturales que bieron aquello tambien pusieron las manos en la obra las mugeres y algunos otros quedaron llorando porque creyeron que no les auian de tomar nada sino bendeçirse lo como auian hecho cabeça de uaca y dorantes quando por alli pasaron aqui se hallo una india tam blanca como muger de castilla saluo que tenia labrada la barua como morisca de berberia que todas se labran en general de aquella manera por alli se ahogolan los ojos.

Capitulo ueinte como cayeron grandes piedras en el campo y como se descubrio otra barranca donde se dibidio el campo en dos partes.

estando descansando el campo en esta barranca que abemos dicho una tarde començo un torbellino con grandissimo ayre y graniço y en pequeño espaçio bino tam grande multitud de piedra tam grandes como escudillas y mayores y tam espesas como lubia que en parte cubrieron dos y tres palmos y mas de tierra y uno dexo el cauallo digo que ningun cauallo ubo que no se solto sino fueron dos o tres que acudieron a los tener negros enpabesados y conseladas y rrodelas que todos los demas llebo por delante hasta pegallos con la barranca y algunos subio donde con grã trabajo se tornaron abajar y si como los tomo alli dentro fuera en lo llano de arriba quedara el campo a gran rriesgo sin cauallos que muchos no se pudieran cobrar rrompio la piedra muchas tiendas y abollo muchas çeladas y lastimo muchos cauallos y quebro toda la losa del canpo y calabaços que no puso poca neçesidad porque por alli no ay losa ni se haçe ni calabaços ni se siembra maiz ni comen pan salbo carne cruda o mal asada y fructas.

desde alli embio el general a descubrir y dieron en otras rancherias a quatro jornadas a manera de alixares era tierra muy poblada adonde auia muchos frisoles y siruelas como las de castilla y parrales duraban estos pueblos de rancherías tres jornadas desiase cona desde aqui salieron con el campo algunos teyas porque asi se decian aquellas gentes y caminaron con sus harrias de perros y mugeres y hijos hasta la prostera jornada de las otras donde dieron guias para pasar adelante a donde fue el canpo a una barranca grande estas guias no las dexaban hablar con el turco y no hallauan las noticias que de antes decian que quiuira era hacia el norte y que no hallauamos buena derrota con esto se començo a dar credito a ysopete y ansi llego el campo a la prostera barraca que era una legua de borbo a bordo y un pequeño rio en lo bajo y un llano lleno de arboleda con mucha uba morales y rosales que es fruta que la ay en françia y sirue de agraz en esta barranca la auiã madura abia nueses y galinas de la calidad de las de la nueba españa y siruelas como las de castilla y en cantidad en este camino se bio a un teva de un tiro pasar un toro por ambas espaldas que un arcubuz tiene bien que haçer es gete bien entendida y las mugeres bien tratadas y de berguença cubren todas sus carnes traen capatos y borseguiez de cuero adobado traen mantas las mugeres sobre sus faldellines y mangas cogidas por las espaldas todo de cuero y unos como sanbenitillos con rapasejos que llegan a medio muslo sobre los faldellines.

en esta barranca holgo el campo muchos dias por buscar comarca hicieronse hasta aqui treinta y siete jornadas de camino de a seis y de a siete leguas porque se daba cargo a quien fuese tasanda y un con

aid fine lam orande me to de fiera the grande fano is andi las y may bree y lame se for como lubis me en barte entire in dis when for must y my dehena y vno dezo etca nallo digo que min que cana flo its que note sitte sinstra wndof they que acudierbnaly Jenernegrof en ba befadop confela day in delap quet hostop demap leto for delar te high pegalipion la barren ca y algunof Subir donde conque Gaba Se hona wash ficolins lof tomo alli dento raentollaro deam on huedo racliante agran mierge smi heranco Bran rom pio la fredu

bonte

05

mu hap hendag ya Orto mu hag telà dag y laphi mo mu hot and lof y que on to da lalsta delan to yealaba wf que no bufo for cancefidad porque sor all. no or lofa in Je have mi calalnop me hembra mais mi comenfor fallo conne conda o malafada desde allembir olgeneral a defenbing die won en sup nonhering agraho for manage amanera delivertreperate pluxore no my forthe de abonde asia mu hot fiftle y fine lagame lag decaphila y paraleg dura Baneflof briefly de monstresing her formadas de fia secoma des dea sprifa hesones nel

tando por pasos deçian que auian a el poblado do doçientas y sinquenta leguas bisto ya y cognoçido por el general franco uasques como hasta alli auian andado engañados por el turco y que faltauan los bastimentos a el campo y que por alli no auia tierra dode se pudiesen probeer llamo a los capitanes y alferes a junta para acordar lo que les paresiese se debiese haçer y de acuerdo de todos fue quel general contreinta de a cauallo y media doçena de peones y fuese en demanda de quiuira y que do tristan de arellano bolbiese con todo el campo la buelta de tiguex sabido esto por la gente del canpo y como ya se sabia lo acordado suplicaron de ello a su general y que no los dexase de lleuar adelante que todos querian morir con el y no bolber atras esto no aprobecho aunque el general les conçedio que les embiaria mensajeros dentro de ocho dias si cobiniese seguirle o no y con esto se partio con las guias que lleuaba y con ysopete el turco yba arrecando en cadena.

Capitulo ueinte y uno como el campo bolbio a tiguex y el general llego a quivira.

partio el general de la barranca con las guias que los teyas le auian dado hico su maestre de campo a el ueinte y quatro diego lopes y llebo de la gete que le pareçio mas escogida y de mejores cauallos el canpo quedo con alguna esperança que embiaria por el general y tornaron se lo a embiar a suplicar a el general con dos hombres de a cauallo a la ligera y por la posta. el general llego digo que se le huyeron las guias en las primeras jornadas y ubo de bolber diego lopes por guias a el campo y con mandado quel capo bolbiese a tiguex a buscar bastimentos y a aguardar a el general dieronle otras guias que les dieron los teyas de boluntad aguardo el campo sus mensajeros y estubo alli quinçe dias haçiendo carnaje de bacas para lleuar tubose por quenta que se mataron en estos quinse dias quinientos toros era cosa increyble el numero de los que auia sin bacas perdiose en este comedio mucha gente de los que salian a caça y en dos ni tres dias no tornaban a bolber a el campo andando desatinados a una parte y a otra sin saber bolber por donde auian ydo y con aber aquella barranca que arriba o abaxo aujan de atinar y como cada noche se tenia quenta con quien faltaua tirauan artilleria y tocauan trompetas y a tambores y hacian grandes hogaredas y algunos se hallaron tam desbiados y abian desatinado tanto que todo esto no les aprobechaua nada aunque a otros les balio el remedio era tornar adonde mataban el ganado y haçer una uia a una parte y a otra hasta que daban con la barranca o topaban con quien los encaminaua es cosa de notar que como la tierra es tam llana en siendo medio dia como an andado desatinados en pos de la caça a una parte y a otra sean de estar cabe la caça quedos hasta que decline el sol para ber a que rumbo an de bolber a donde salieron y aun estos auian de ser hombres entendidos y los que no lo eran se aujan de encomendar a otros.

el general siguio sus guias basta llegar a quiuira en que gasto quarenta y ocho dias de camino por la grande cayda que auian hecho sobre

la florida y fue recebido de paz por las guias que lleuaba preguntaron a el turco que porque auia metido y los auia guiado tam abieso dixo que su tierra era hacia aquella parte y que allende de aquello los de cicuye le auian rogado que los truxese perdidos por los llanos por que faltando les el bastimento se muriesen los cauallos y ellos flacos quando bolbiesen los podrian matar sin trabajo y bengarse de lo que auian hecho y que por esto los abia desrumbado creyendo que no supieran caçar ni mantenerse sin maiz y que lo del oro que no sabia adonde lo auia esto dixo ya como desesperado y que se hallaba corrido que auain dado credito a el ysopete y los auia guiado mejor que no el y temiendose los que alli yban que no diese algun abiso por donde les biniese algun daño le dieron garrote de que el ysopete se holgo porque siepre solia deçir que el ysopete era un bellaco y que no sabia lo que se decia y siempre le estorban ban que no hablase con nadie no se bio entre aquellag ente oro ni plata ni noticia de ello el señor traya al cuello una patena de cobre v no la tenia en poca.

los mensajeros quel campo embio en pos del general bolbieron como dixe y luego como no truxeron otro recaudo que el que el ueinti quatro auia dicho el campo salio de la barranca la buelta de los teyas a donde tomaron guias que los bolbieseu por mas derecho camino ellos las dieron de boluntad porque como es gente que no para por aquellas tierras en pos del ganado todo lo saben guiaban desta manera luego por la mañana mirabã a donde salia el sol y tomaban el rumbo que auian de tomar y tiraban una flecha y antes de llegar a ella tirauan otra por encima y desta manera yban todo el dia hasta las aguas adonde se auia de hacer jornada y por este orden lo que se auia andado a la yda en treinta y siete jornadas se bolbio en ueinte y cinco caçãdo en el camino uacas hallaronse en este camino muchas lagunas de sal que la auia en gran cantidad auia sobre el agua tablones della mayores que mesas de quatro y de cinco dedos de grueso debajo del agua a dos y tres palmos sal en grano mas sabrosa que la de los tablones por que esta amargaba un poco era cristalina auia por aquellos llanos unos animales como hardillas en gran numero y mucha suma de cueuas de ellas uino en esta buelta a tomar el campo el rio de cicuyc mas de treinta leguas por bajo de ella digo de la puente que se auia hecho a la yada y subiose por el arriba que en general casi todas sus riueras tenian rosales que son como ubas moscateles en el comer naçen en unas uaras delgadas de un estado tiene la oja como peregil auia ubas eu agraz y mucho uino y oregano decian las guias que se juntaba este rio con el de tiguex mas de ueinte jornadas de alli v que boluian sus corrientes a el oriente creese que ban a el poderoso rio del espiritu santo que los de don hernando de soto descubrieron en la florida en esta jornada a la yda se hundio una india labrada a el capitan juan de saldibar y fue las barrancas abajo huyendo que reconocio la tierra por que en tiguex donde se ubo era esclaua esta india ubieron a las manos siertos españoles de los de la florida que auian entrado descubriendo hacia aquella parte yo les oy deçir quado bolbieron a la nueba

españa que les auia dicho la india que auia nuebe dias que se auia huydo de otros y que nombro capitanes por donde se debe creer que no llegamos lejos de lo que ellos descubrieron aunque dicen que estaban entonçes mas de dosientas leguas la tierra adentro creese que tiene la tierra de trabesia por aquella parte mas de seicientas leguas de mar a mar.

pues como digo el rio arriba fue el campo hasta llegar a el pueblo de cicuye el qual se hallo de guerra que no quisieron mostrarse de paz ni dar ningun socorro de bastimento de alli fueron a tiguex que ya algunos pueblos se auian tornado a poblar que luego se tornaban a despoblar de temor.

Capitulo ueinte y dos como el general bolbio de quiuira y se hiçieron otras entradas debajo del norte.

luego que don tristan de arellano llego en tiguex mediado el mes de jullio del año de quarenta y dos hiço recoger bastimentos para el inbierno benidero y enbio a el capitan francisco de barrio nuebo con alguna gete el rio arriba debajo del norte en que bio dos prouinçias que la una se decia hemes de siete pueblos y la otra yuqueyunque los pueblos de hemes salieron de paz y dieron bastimentos los de yuqueyunque en tanto que el real se asentaba despoblaron dos muy hermosos pueblos que tenian el rio en medio y se fueron a la sierra a donde tenian quatro pueblos muy fuertes en tierra aspera que no se podia yr a ellos a cauallo en estos dos pueblos se ubo mucho bastimento y loça muy hermoça y bedriada y de muchas labores y hechuras tambien se hallaron muchas ollas llenas de metal escogido reluciente con que bedriaban la losa era señal que por aquella tierra auia minas de plata si se buscaran.

ueinte leguas adelante el rio arriba auia un poderoso y grande rio digo pueblo que se decia braba a quien los n\(\text{ros}\) pusieron ualladolid tomaba el rio por medio pasabase por puentes de madera de muy largos y grandes pinos quadrados y en este pueblo se bieron las mas grandes y brabas estufas que en toda aquella tierra porque eran de doçe pilares que cada uno tenia dos braças de ruedo de altura de dos estados este pueblo auia uisitado hernaudo de aluarado quando descubrio a cicuye es tierra muy alta y figridissima el rio yba hondo y de gran corriente sin ningun uado dio la buelta el capitan barrio nuebo dexando de pax aquellas prouincias.

otro capitan fue el rio abajo en busca de los poblados que deçian los de tutahaco auía algunas jornadas de alli este capitan bajo ochenta leguas Rio que se y hallo quatro pueblos grandes que dexo de paz y andubo hasta que hallo quel rio se sumia debaxo de tierra como guadiana en extremadura no paso adelāte donde los indios decian q salia muy poderoso por no llebar mas comiçion de ochēta leguas de camino y como bolbio este capitan y se llegaba el plaço en que el capitan abia de bolber de quiuira y no bolbia don tristan señalo quarenta conpañeros y dexando el campo a franco de barrio nuebo salio con ellos a buscar el

* los Trostros 2 See Band 71 Rept plan p. gg. See also p. 5000.

general y como llego a cicuye los del pueblo salieron de guerra que fue causa que se detubiesen alli quatro dias por les haçer algun daño como se les hiço que con tiros quese asentaron a el pueblo les mataron alguna gete por que no salian a el caupo a causa quel primer dia les mataron dos hombres señalados.

en este comedio llegaron nuebas [niebas?] como el general benia y por esto tambien ubo de aguardar alli don tristan para asegurar aquel paso llegado el general fue bien recebido de todos con grande alegria el indio xabe que era el mancebo que auian dado los de cicuye a el general quando yba en demanda de quiuira estaba con don tristan de arellano y como supo que el general benia dando muestras que se holgaba dixo agora que biene el general bereis como ay oro y plata en quinira aunque no tanta como decia el turco y como el general llego y bio como no auian hallado nada quedo triste y pasmado y afirmado que la auja hico creer a muchos que era asi porque el general no eutro la tierra adentro que no oso por ser muy poblado y no se hallar poderoso y dio la buelta por lleuar sus gentes pasadas las aguas porque va por alla llobia que era entrada de agosto quando salio tardo en la buelta quarenta dias con buenas gnias con benir a la ligera como bolbieron decia el turco quando salio de tiguex el canpo que para que cargauan los cauallos tanto de bastimetos que se cansarian y no podrian despues traer el oro y la plata donde parese bien andaba con engaño.

llegado el general con su gête a cicuye luego se partio para tiguex dexando mas asentado el pueblo por que a el luego salieron de paz y le hablaron llegado a tiguex procuro de inbernar alli para dar la buelta con todo el campo porque decia traya noticia de grandes poblaciones y rios poderossissimos y que la tierra era muy pareciente a la de españa en las frutas y yerbas y temporales y que no benian satisfechos de creer que no auia oro antes trayan sospecha que lo auia la tierra adentro porque puesto que lo negauan eutendian que cosa era y tenia nombre entre ellos que se decia acochis con lo qual daremos fin a esta primera parte y trataremos en dar relaçion de las prouincias.

SEGUNDA PARTE EN QUE SE TRATA DE LOS PUEBLOS Y PROUIN-CIAS DE ALTOS Y DE SUS RITOS Y COSTUMBRES RECOPILADA POR PEDRO DE CASTAÑEDA UEÇINO DE LA ÇIUDAD DE NAXARA.¹

laus deo.

no me parece que quedara satisfecho el lector em aber bisto y entendido lo que e contado de la jornada aunque en ello ay bien que notar en la discordançia de las notiçias porque aber fama tan grande de grandes thesoros y en el mismo lugar no hallar memoria ni aparençia de aberlo cosa es muy de notar en lugar de poblados hallar grandes despoblados y en lugar de ciudades populosas hallar pueblos de doçien-

¹ The Segunda Parte begins a new page in the manuscript.

tos uecinos y el mayor de ocho cientos o mill no se si esto les dara materia para considerar y pesar en la bariedad de esta uida y para poderlos agradar les quiero dar relacion particular de todo lo poblado que se bio y descubrio en esta jornada y algunas costunbres que tienen y ritos conforme a lo que de ellos alcançamos a saber y en que rumbo cae cada prouincia para que despues se pueda entender a que parte esta la florida y a que parte cae la india mayor y como esta tierra de la nueba españa es tierra firme con el peru ansi lo es con la india mayor o de la china sin que por esta parte aya entrecho que la dibida ante es estan grande la anchura de la tierra que da lugar a que aya tan grandes despoblados como av entre las dos mares por que la costa del norte sobre la florida buelbe sobre los bacallaos y despues torna sobre la nuruega y la del sur a el poniente haciendo la otra punta debaxo del sur casi como en arco la buelta de la india dando lugar a que las tierras que siguen las cordilleras de anbas costas se desbien en tanta manera unas de otras que dexen en medio de si grandes llanuras y tales que por ser inabitables so pobladas de ganados y otros muchos animales de dibersas maneras aunque no de serpientes por ser como son esentos y sin montes antes de todo genero de caca y aues como adelante se dira dexando de contar la buelta quel campo dio para la nueba españa hasta que se beã la poca ocaçion que para ello ubo començaremos a tratar de la uilla de culiacan y bersea la diferencia que ay de la una tierra a la otra para que meresca lo uno estar poblado de españoles y lo otro no abiendo de ser a el contrario quanto a cristianos porque en los unos ay racon de hombres y en los otros barbaridad de animales y mas que de bestias.

Capitulo primero de la provincia de Culiacan y de sus ritos y costumbres.

Culiacan es lo ultimo del nuebo reyno de galicia y fue lo primero que poblo Nuño de guzman quando conquisto este reyno esta a el poniente de mexico docientas y diez leguas en esta provincia ay tres leguas principales sin otras bariables que de ella responden la primera es de tahus que era la mejor gente y mas entendida y los que en esta saçon estan mas domesticos y tienen mas lumbre de la fe estos ydolatraban y hacian presentes a el demonio de sus aberes y requeças que era ropa y turquesas no comian carne humana ni la sacrificauan aconstumbraban a criar muy grandes culebras y tenian las en beneraçion auia entre ellos hombres en abito de mugeres que se casaban con otros honbres y les seruian de mugeres canonicaban con gran fiesta a las mugeres que querian bibir solteras con un grande areyto o bayle en quese juntaban todos los señores de la comarca y sacaban la a baylar en cueros y desque todos abian baylado con ella metian la en un rancho que para aquel efecto estaba bien adornado y las señoras la adereçaban de ropa y braçaletes de finas turquesas y luego entrabran a usar con ella los señores uno a uno y tras de ellos todos los demas que querian y desde alli adelante no abian de negar a nadie pagandoles sierta paga que estaba constituyda para ello y aunque despues tomaban maridos no por eso eran reseruadas de cüplir con quien se lo pagaba sus mayores fiestas sou mercados auia una costumbre que las mugeres que se casaban los maridos las compraban a los padres y parientes por gran preçio y luego la llebaban a un señor que lo tenian como por saserdote para que las desbirgase y biese si estaba donçella y si no lo estaba le abian de bolber todo el preçio y estaba en su escoger si la queria por muger o no o dexalla para que fuese canoniçada haçian grandes borracheras a sus tiempos.

la segunda lengua es de pacaxes que es la gente que abitan en la tierra que esta entre lo llano y las serranias estos son mas barbara gente algunos comen carne humana que son los que confinan con las serranias son grandes someticos toman muchas mugeres aunque sean hermanas adoran en piedras pintados de entalladura son grandes abucioneros y hechiçeros.

la tercera lengua son acaxes aquestos pose en gran parte de la tierra por la serrania y toda la cordillera y asi andan a caça de hombres como a caça de benados comen todos carne humana y el que tiene mas guesos de hombre y calaberas colgadas a el rededor de su caça es mas temido y en mas tenido biben a barrios y en tierra muy aspera huyen de lo llano para pasar de un barrio a otro a de aber quebrada en medio que aunque se hable no puedau pasar tam ligeramete a una grita se juntan quinientos hombres y por pequeña ocaçion se matan y se comen estos an sido malos de sojuzgar por la aspereça de la tierra que es muy grande.

an se hallado en esta tierra muchas minas de plata ricas no ban a lo hondo acabãse en breue desde la costa de esta prouinçia comiença el ancon que mete la mar debajo del norte que entra la tierra adentro doçientas y sinquentas leguas y fenese en la boca del rio del tiçon esta tierra es la una punta a el oriente la punta del poniente es la California ay de punta a punta segun he oydo a hombres que lo an nabegado treinta leguas porque perdiendo de bista a esta tierra ben la otra el ancon diçen es ancho dentro a tener de tierra a tierra çiento y sinquenta leguas y mas desde el rio del tiçon da la buelta la costa a el sur haçiendo arco hasta la california que buelue a el poniente haçiendo aquella punta que otro tiempo se tubo por isla por ser tierra baxa y arenosa poblada de gente bruta y bestial desnuda y que comen su mismo estiercol y se juntaban hombre y muger como animales poniendose la hembra en quatro pies publicamente.

Capitulo segundo de la provincia de petlatlan y todo lo poblado hasta chichilticale.

petlatlan es una poblaçion de casas cubiertas con una manera de esteras hechas de causo congregadas en pueblos que ban a el luego de un rio desde la sierras hasta la mar son gente de la calidad y ritos de los tahues culhacaneses ay entre ellos muchos someticos tienen grande poblaçion y comarca de otros pueblos a la serrania difieren en la lengua

de los tahues algun tanto puesto que se entienden los unos a los otros dixose petlatlan por ser las casas de petates dura esta manera de casas por aquella parte docientas y quarenta leguas y mas que ay hasta el principio del despoblado de cibola desde petlatlan hace raya aquella tierra cognoçidamente la causa porque desde alli para adelante no ay arbol sin espina ni ay frutas sino son tunas y mesquites y pitahayas ay desde culiacan alla ueinte leguas y desde petlatlan a el ualle de señora ciento y treinta ay entre medias muchos rios poblados de gente de la misma suerte como son sinoloa, boyomo, teocomo, y aquimi yotros mas pequeños estan tambien los coraçones ques nuestro caudal abajo del ualle de señora.

senora es un rio y ualle muy poblado de gente muy dispuesta las mugeres bisten naguas de cuero adobado de benados y sanbenitillos hasta medio cuerpo los que son señores de los pueblos se ponen a las mañanas en unos altillos que para aquello tienen hechos y a manera de pregones o pregoneros estan pregonando por espaçio de una ora como administrando les en lo que an de haçer tiene unas casillas pequeñas de adoratorios en que hincan muchas flechas que las ponen por de fuera como un eriso y esto haçen quando asperan tener guerra a el rededor de esta prouincia hacia las sierras ay grandes poblaçiones en probincillas apartadas y congregadas de diez y doçe pueblos y ocho o siete de ellos que se los nombres so com u patrico, mochilagua y arispa, y el uallecillo ay otros que no se bieron.

desde señora a el ualle de suya ay quarenta leguas en este ualle se nino a poblar la uilla de san hieronimo que despues se alcaron y mataron parte de la gente que estaba poblada como se bera adelante en lo terçera parte en este ualle ay muchos pueblos que tienen en su torno son las gentes de la calidad de los de señora y de un traje y lengua ritos y costumbres con todo los demas que ay hasta el despoblado de chichilticale las mugeres se labran en la barba y los ojos como moriscas de berberia ellos son grandes someticos beben bino de pitahayas que es fruta de cardones que se abre como granadas hacen se con el bino tontos haçen conserua de tunas en gran cantidad conseruanse en su sumo en gran cantidad sin otra miel haçen pan de mesquites como quesos conseruase todo el año ay en esta tierra melones de ella tam grandes que tiene una persona que lleuar en uno haçen de ellos tasajos y curan los a el sol son de comer del sabor de higos pasado guisados son muy buenos y dulces guardanse todo el año asi pasado.

y por esta tierra se bieron aguilas candoles tienen las los señores por grandeça en todos estos pueblos no se bieron gallinas de ninguna suerte salbo en este ualle de suya que se hallaron gallinas como las de castilla que no se supo por donde entraron tanta tierra de guerra teniendo como todos tienen guerra unos con otros entre suya y chichilticale ay muchos carneros y cabras montesas grandissimas de cuerpos y de cuernos españoles ubo que afirman aber bisto manada de mas de çiento juntos corren tanto que en brebe se desparesen.

14 ETH-29

en chichilticale torna la tierra a hacer raya y pierde la arboleda espinosa y la causa es que como el Ancon llega hasta aquel paraje y da buelta la costa asi da buelta la cordillera de las sierras y alli se biene a trabesar la serrania y se rompe para pasar a lo llano de la tierra

Capitulo tereero de lo ques chichilticale y el despoblado de cibola sus costumbres y ritos y de otras cosas.

chichilticale dixose asi porque hallaron los frayles en esta comarca una casa que fue otros tiempos poblada de gentes que rresquebraban de çibola era de tierra colorado o bermeja la casa era grande y bien pareçia en ella aber sido fortaleça y debio ser despoblada por los de la tierra que es la gente mas barbara de las que se bieron hasta alli biuen en rancherias sin poblados biben de casar y todo lo mas es despoblado y de grandes pinales ay piñones en gran cantidad son los pinos donde se dan parrados de hasta de dos a tres estados de alto ay ençinales de bellota dulce y fanonas que dan una fruta como confites de culantro seco es muy dulce como asucar ay berros en algunas fuètes y rosales y poleo y oregano.

en los rios deste despoblado ay barbos y picones como en españa ay leones pardos que se bieron desde el principio del despoblado siempre se ba subiendo la tierra hasta llegar a cibola que son ochenta leguas la uia del norte y hasta llegar alli desde culiacan se ania caminado lleuando el norte sobre el ojo isquierdo.

çibola sou siete pueblos el mayor se dice maçaque comunmente son de tres y quatro altos las casas en maçaque ay casas de quatro altos y de siete estas gentes son bien entendidas andan cubiertas sus berguenças y todas las partes deshonestas con paños a manera de serbilletas de mesa con rapasejos y una borla en cada esquina atan los sobre el quadril bisten pelloues de plumas y de pelo de liebres mãtas de algodon las mugeres se bisten de mantas que las atan o añudan sobre el honbro isquierdo y sacan el braço derecho por ençima siriense las a el cuerpo traen capotes de cuero pulidos de buena fayçion cogen el cabello sobre las dos orejas hechos dos ruedas que paresen papos de cosia.

esta tierra es un ualle entre sierras a manera de peñones siembran a hoyos no crese el maiz alto de las maçorcas desdel pie tres y quatro cada caña gruesas y grandes de a ocho çietos granos cosa no bista en estas partes ay en esta prouincia osos en gran cautidad leones gatos çeruales y nutrias ay muy finas tratan turquesas aunque no en la cantidad que deçian recogen y entrogan piñones para su año no tiene un hombre mas de una muger ay en los pueblos estufas que estan en los patios o placas donde se juntan a consulta no ay señores como por la nueba españa rigense por consejo de los mas biejos tienen sus saserdotes a quien llaman papas que les predican estos son uiejos subense en el terrado mas alto del pueblo y desde alli a manera de pregoneros predican a el pueblo por las mañanas quando sale el sol estando todo el pueblo en silençio asentados por los corredores escuchando dicen les

como au de bibir y creo que les diçen algunos mandamientos que an de guardar porque entre ellos no ay borrachera ni sodomia ni sacrificios ni comen carne humana ni hurtan de comun trabajan en el pueblo la estufas son comunes es sacrilegio que las mugeres entren a dormir en las estufas por señal de paz dar cruz queman los muertos hechan con ellos en el fuego los instrumentos que tienen para usar sus officios.

tienen a tusayan entre norte y poniente a ueinte leguas es prouinçia de siete pueblos de la misma suerte trajes ritos y costumbres que los de çibola abra en estas dos prouinçias que son catorçe pueblos hasta tres o quatro mill hombres y ay hasta tiguex quarenta leguas o mas la buelta del norte ay entre medias el peñon de acuco que contamos en la primera parte.

Capitulo quarto como se tratan los de tiguex y de la provincia de tiguex y sus comarcas.

tiguex es prouincia de doçe pueblos riberas de un rio grande y caudaloso unos pueblos de una parte y otros de otra es ualle espaçioso de dos leguas en ancho tiene a el oriente una sierra nebada muy alta y aspera a el pie de ella por las espaldas ay siete pueblos quatro en llano y los tres metidos en la halda de la sierra.

tiene a el norte a quirix siete pueblos a siete leguas tiene a el nordeste la prouincia de hemes siete pueblos a quarenta leguas tiene a el norte o leste a Acha a quatro leguas a el sueste a tutahaco provincia de ocho pueblos todos estos pueblos en general tienen unos ritos y costumbres aunque tienen algunas cosas en particulares que no las tienen los otros gobiernanse por acuerdo de los mas ujejos labran los edificios del pueblo de comun las mugeres entienden en hacer la mescla y las paredes los hombres traen la madera y la asientan no ay cal pero haçen una mescla de cenisa de carbon y tierra ques poco menos que de cal porque con aber de tener quatro altos la casa no hacen la pared de mas gordor que de media bara juntau gran cantidad de rama de tomillos y corriso y ponen le fuego y como esta entre carbon y cenisa hechan mucha tierra y agua y hacen lo mescla y de ella hacen pellas redondas que ponen en lugar de piedra despues de seco y traban con la misma mescla de suerte que despues es como argamasa los mançebos por casar siruen a el pueblo en general y traen la leña que se a de gastar y la ponen en rima en los patios de los pueblos de donde la toman las mugeres para lleuar a sus casas su abitaçion de los mançebos es en las estufas que son en los patios de el pueblo debajo de tierra quadrados o redondos con pilares de pino algunas se bieron de doçe pilares y de quatro por nabe de gordor de dos braças los comunes eran de tres o quatro pilares los suelos de losas grandes y lisas como los baños que se usan e europa tienen dentro un fogon a manera de una bitacora de nabio donde ensienden un puño de tomillo con que sustentan la calor y pueden estar dentro como en baño lo alto en pareja con la tierra alguna se bio tan espaciosa que tendra juego de bola quando alguno se a de casar a de ser por orden de

los que gobiernan a de hilar y texer una manta el baron y ponerle la muger delante y ella cubre con ella y queda por su muger las casas son de las mugeres las estufas de los hombres si el uaron repudia la muger a de ir a ello a la estufa es biolable cosa domir las mugeres en la estufa ni entrar a ningun negoçio mas de meter de comer a el marido o a los hijos los hombres hilan y texen las mugeres crian los hijos y guisan de comer la tierra es tan fertil que no desyerban en todo el año mas de para sembrar porque luego cae la niebe y cubre lo senbrado y debajo de la niebe cria la maçorca cogen en un año para siete ay grādissimo numero de guillas y de ansares y cuerbos y tordos que se mantienen por los sembrados y con todo esto quando bueluen a sembrar para otro año estan los campos enbiertos de maiz que no lo an podido acabar de encerrar.

auia en estas prouincias grã cantidad de gallinas de la tierra y gallos de papada sustentabanse muertos sin pelar ni abrir sesenta dias sin mal olor y los hombres muertos lo mismo y mas tiempo siendo inbierno los pueblos son limpios de inmundicias porque salen fuera a estercolar y desaguan en basijas de barro y las sacan a basiar fuera del pueblo tienen bien repartidas las casas en grande limpieça donde guisan de comer y donde muelen la harina que es un apartado o retrete donde tienen un farnal con tres piedras asentado con argamasa donde entran tres mugeres cada una en su piedra que la una frangolla y la otra muele y la otra remuele antes q entren dentro a la puerta se descalçan los sapatos y cogen el cabello y sacuden la ropa y cubre la cabeça mientras que muele esta un hombre sentado a la puerta tañedo con una gayta al tono traen las piedras y cantã a tres boçes muelen de una bez mucha cantidad porque todo el pan hacen de harina desleyda con agua caliente a manera de obleas cogen gran cantidad de yeruas y secan las para guisar todo el año para comer no ay en la tierra frutas saluo piñones tienen sus predicadores no se hallo en ellos sodomia ni comer carne humana ni sacrificarlla no es gente cruel porque en tiguex estubieron obra de quarenta dias muerto a francisco de ouando y quando se acabo de ganar el pueblo lo hallaron entero entre sus muertos sin otra licion mas de la herida de que murio blanco como niebe sin mal olor de un indio de los nuestros que auia estado un año catibo entre ellos alcanse a saber algunas cosas de sus costumbres en especial preguntadole yo que porque causa en aquella prouinçia andaban las mugeres mocas en cueros haciendo tam gran frio dixome que las doncellas auian de andar ansi hasta que tomasen maridos y que en cognociendo uaron se cubrian trayan los hombres por alli camisetas de cuero de benado adobado y encima sus pellones ay por todas estas prouincias loca bedriada de alcohol y jarros de extremadas labores y de hechuras que era cosa de ber.

Capitulo quinto de cicuye y los pueblos de su contorno y de como unas gentes binieron a conquistar aquella tierra.

ya abemos dicho de tiguex y de todas las prouinçias que estan en la costa de aquel rio por ser como son todos de una calidad de gente y una

condiçion y costumbres no sera menester en ellos particulariçar ninguna cosa solo quiero deçir del aciento de cicuye y unos pueblos despoblados que le caen en comarca en el camino derecho quel campo llebo para alla y otros que estan tras la sierra nebada de tiguex que tambien caen en aquella comarca fuéra del rio.

cicuye es un pueblo de hasta quinientos hombres de guerra es temido por toda aquella tierra en su sitio es quadrado asentado sobre peña en medio un gran patio o plaça con sus estufas las casas son todas parejas de quatro altos por lo alto se anda todo el pueblo sin que aya calle que lo estorbe a los dos primeros doblados es todo cercado de corredores que se anda por ellos todo el pueblo son como balcones que salen a fuera y debajo de ellos se pueden amparar no tienen las casas puertas por lo bajo con escaleras leuadisas se siruen y suben a los corredores que son por de dentro del pueblo y por alli se mandan que las puertas de las casas salen a aquel alto al corredor sirue el corredor por calle las casas que salen a el campo hacen espaldas con las de dentro del patio y en tiempo de guerra se mandan por las de dentro es cercado de una cerca baja de piedra tiene dentro una fuente de agua que se la pueden quitar la gente deste pueblo se preciã de que nadie los a podido sojuzgar y los sojuzgan los pueblos que quieren son de la misma condiçiou y costumbres que los otros pueblos tambien andan las doncellas desnudas hasta que toma maridos por que dicen que si hacen maldad que luego se bera y ansi no lo haran ni tiene de que tener berguenca pues andan qual nacieron.

ay entre cicuye y la prouinçia de quirix un pueblo chico y fuerte a quien los españoles pusieron nonbre ximena y otro pueblo casi despoblado que no tiene poblado sino un barrio este pueblo era grande segun su sitio y fresco parecia aber sido destruydo aqueste se llamo el pueblo de los cilos porque se hallaron en el grandes silos de maiz.

adelante auia otro pueblo grande todo destruido y asolado en los patios del muchas pelotas de piedras tan grandes como botijas de arroba que pareçia aber sido hechadas con ingenios o trabucos con que destruyeron aquel pueblo lo que de ello se alcanso a saber fue que abria desiseis años que unas gentes llamados teyas en gran numero auian benido en aquella tierra y auian destruydo aquellos pueblos y auian tenido cercado a cicuye y no lo auian podido tomar por ser fuerte y que quando salieron de aquella tierra autan hecho amistades con toda la tierra pareçio debio de ser gente poderosa y que debiã de tener ingenios para derriba los pueblos no saben decir de que parte binieron mas de señalar debajo del norte generalmente llaman estas gentes teyas por gentes ualiëtes como diçen los mexicanos chichimecas o teules porque los teyas que el campo topo puesto que eran ualientes eran cognocidos de la gente de los poblados y sus amigos y que se ban a inberuar por alla los inbiernos debaxo de los alaues de lo poblado porque detro no se atreben a los recebir porque no se debeu fiar de ellos y puesto que los reciben de amistad y tractan con ellos de noche no quedan en los pueblos sino fuera solas alaues y los pueblos se belanabo çina y grito grito como las fortaleças de españa.

otros siete pueblos ay a la orilla deste camino hacia la sierra nebada que el uno quedo medio destruydo de estas gentes ya dichas que estan debaxo de la obidiençia de cicuye esta cicuye en un pequeño ualle entre sierras y montañas de grandes pinales tiene una pequeña riuera que lleba muy buenas truchas y nutrias crianse por aqui muy grandes osos y buenos halcones.

Capitulo sexto en que se declara quantos fueron los pueblos que se uieron en los poblados de terrados y lo poblado de ello.

pareçiome antes que salga deçir de los llanos de las bacas y lo poblado y rancheado de ellos que sera bien que se sepa que tanto fue lo poblado que se bio de casas de altos en pueblos congregados y en que tanto espaçio de tierra digo que çibola es lo primero.

cibola siete pueblos
tucayan siete pueblos
el peñon de acuco uno
tiguex doce pueblos
tutahaco ocho pueblos
por abajo del rio estauan estos pueblos.
quirix siete pueblos
a la sierra nebeda siete pueblos
ximena tres pueblos.
eicuye uno pueblo.
hemes siete pueblos
aguas calientes tres pueblos.
yuqueyunque de la sierra seis pueblos.
ualladolid dicho braba un pueblo.
chia un pueblo.

por todos son sesenta y seis pueblos como parece tiguex es el riñon de los pueblos ualladolid lo mas alto el rio arriba a el nordeste los quatro pueblos a el rio abaxo al sueste porque el rio boltea haçia leuante que desde la una punta de lo que se bio el rio abaxo a la otra que se bio el rio arriba en que esta todo lo poblado ay ciento y treinta leguas diez mas o menos que por todos los pueblos con los de las trabesias son sesenta y seis como tengo dicho eu todos ellos puede auer como ueinte mill hombres lo qual se puede bien considerar y entender por la poblacion de los pueblos y entre medias de unos y otros no ay caserias ni otra abitacion sino todo despoblado por donde se be que segun son poca gente y tan diferençiados en trato gouierno y poliçia de todas las naçiones que se an bisto y descubierto en estas partes de poniente son benediços de aquella parte de la india mayor que cae su costa debaxo del poniente de esta tierra que por aquella parte pueden aber baxado atrabesando aquellas cordilleras baxando por aquel rio abajo poblando en lo mejor que les pareçia y como an ydo multiplicando an ydo poblando hasta que

it was a second

no hallaron rio porque se sume debaxo de tierra haciendo sus corrientes haçia la florida baxando del nordeste donde se hallaua notiçia todauia de pueblos quese dexo de seguir al turco que lo deçiã sin aquellas cordilleras do nace aquel rio se atrabesaran yo creo se tomaran ricas noticias y se entrara en las tierras de donde aquellas gentes proçeden que segui el rübo es principio de la india mayor auu que partes innotas y no sabidas ni cognosidas porque seguin la demostraçion de la costa es muy la tierra adentro entre la nuruega y la china en el comedio de la tierra de mar a mar es grande anchura seguin de muestran los rumbos de ambas costas asi lo que descubrio el capitan uillalobos yendo por esta mar de poniente en demanda de la china como lo que sea descubierto por la mar del norte la buelta de los bacallaos que es por la costa de la florida arriba hacia la nuruega.

ansi que tornado a el proposito de lo començado digo q en espaçio de setenta leguas en el ancho de aquella tierra poblada y de ciento y treinta leguas al luego del rio de tiguex no se bieron ni hallaron mas poblados ni gentes de los ya dichas que ay repartimientos en la nueba españa no uno sino muchos de mayor numero de gentes en muchos pueblos de ellos se hallaron metales de plata que los tenian para bedriar y pintar los rrotro. **

Capitulo septimo que trata de los llanos que se atrabesaron de bacas y de las gentes que los habitan.

dicho abemos de lo poblado de altos que segun parese esta en el comedio de la cordillera en lo mas llano y espaçioso de ella porque tiene de atrabesia çieuto y sinquenta leguas hasta entrar en la tierra llana que esta entre las dos cordilleras digo la que esta a la mar del norte y la que esta a la mar del sur que por esta costa se podria mejor deçir a la mar de poniente esta cordillera es la que esta a el mar del sur pues para entender como lo poblado que digo es ba en el comedio de la cordillera digo que desde chichilticale que es el principio de la trabesia a cibola ay ochenta leguas de cibola que es el primer pueblo a cicuye que es el prostero en la trabesia ay setenta leguas de cicuye a los llanos ay treinta leguas hasta el principio de ellos puede ser aberse atrabesado algo por trabesia o a el sesgo por do parece aber mas tierra que si se atrabesara por medio y pudiera ser mas dificultoso y aspero y esto no se puede bie entender por la buelta que la cordillera haçe tras de su costa del Ancon del rio del tizon.

agora diremos de los llanos que es una tierra llana y espaçiosa que tiene en anchura mas de quatro cientas leguas por aquella parte entre las dos cordilleras la una la que atrabeso francisco uasques coronado a la mar del sur y la otra la que atrabeso la gente de don fernando de soto a la mar del norte entrando por la florida lo que de estos llanos se bio todo era despoblado y no se pudo ber la otra cordillera ni çerro ni çierra que tubiese de altura tres estados con andar doçientas y sinquenta leguas por ellos atrechos se hallauan algunas lagunas redondas como

platos de un tiro de piedra de ancho y mayores algunas dulçes y algunas de sal en estas lagunas ay alguna yerba cresida fuera de ellas toda es muy chica de un geme y menos es la tierra de hechura de bola que donde quiera que un hombre se pone lo cerca el cielo a tiro de ballesta no tiene arboleda sino en los rios que ay en algunas barrancas que son tam encubiertas que hasta que estan a el bordo de ellas no son bistas son de tierra muerta tienen entradas que haçen las bacas para entrar a el agua que esta honda por estos llanos andan gentes como tengo dicho en la primera parte en pos de las bacas haciendo caça y adobãdo cueros para lleuar a bender a los poblados los inbiernos porque ban a inbernar a ellos cada compañia a donde mas cerca se halla unos a los poblados de cicuye otros hacia quinira otros hacia la florida a los poblados que estan hacia aquella parte y puerto estan gentes que los llamã querechos y teyas dan relacion de grandes poblados y segun lo que de estas gentes se bio y de otros que ellos daban notiçia que auia por otras partes ella es harto mas gente que no la de los poblados mas dispuesta y mayores hombres de guerra y mas temidos andan como alarabes con sus tiendas y harrias de perros aparejados con lomillos y en xalmas y sincha quando se les tuerce la carga aullan llamando quien los aderese comen esta gente la carne cruda y beben la sagre no comen carne humana es gente amoroso y no cruel tienen fiel amistad son muy entendidos por señas secan la carne a el sol cortandola delgada como una oja y seca la muelen como harina para guardar y hacer macamorras para comer que con un puño que hechan en una olla se hinche por que crece mucho guisan lo con manteca que siempre procuran traer quando matan la baca naçian una gran tripa y hinchen la de sangre y hechan la a el cuello para beber quando tienen sed quando an abierto la pança de la baca aprietan para abajo la yerua mascada y el sumo que queda arriba lo beben que dicen que esto da la sustancia de el bientre abren las bacas por el lomo y deshaçen los por sus coyunturas con un pedernal grande como un dedo atado en un palito co tanta façilidad como si fuese con una muy buena herramienta dando les los filos en sus propios dientes es cosa de ber y de notar la presteça con que lo hacen.

ay por estos llanos muy gran cantidad de lobos que andā tras de las bacas tienen el pelo blanco los sieruos son remendados de blanco el pelo ancho y que muriendo ansi con la mano se pelan en caliente y quedan como puerco pelado las liebres que son en gran numero andan tan abobadas que yendo a cauallo las matan con las lanças esto es de andar hechas entre las bacas de la gente de pie huyen.

Capitulo ocho de quiuira y en que rumbo esta y la noticia que dan.

quiuira es a el poniente de aquellas barrancas por el medio de la tierra algo arrimada a la cordillera de la mar porque hasta quiuira es tierra llana y alli se començan a ber algunas sierras la tierra es muy poblada segun el principio de ella se bio ser esta tierra muy aparente a la de

Segundo

for clume i des haærlaster for con vinte der nas grande como on dedo ata do envir palitos tanta for cilidad comofifice sewhona muy Briena he na miento da norter les si lof anfuf too prop dientaper cosa de ber y de no las lapres Leca wn que lo hacen p on bo reglif la not muy gain Ed who dad delotof and an has delas bacas tienen el le le Harris lof per not fon me me ndadof Sellanwel fels sievala man se pelanen en hente y quedan como faer co be lado las le Crès que son

en

fork

en gran me meza andantan all lag ma tanconlag lan cap of bog de andas he hap enhelop ba can delle gentede bie huyeng witho who de quin en are rum to app law Hair quedant miniraefact formente Sea que la barrancas for mada alaendille la mar for que hapto que mirace he realland all secomieneon aber algu nappierrap la herra afmus Lobla da segunes princi

españa en su manera de yernas y frutas ay siruelas como las de castilla ubas nueces moras uallico y abena poleo oregano lino en gran cantidad no lo benefficia porque no saben el uso de ello la gente es casi de la manera y traje de los teyas tienen los pueblos a la manera como los de la nueba españa las casas son redondas sin cerca tienen unos altos a manera de balbacoas por baxo la techübre adonde duermen y tienen sus aberes las techumbres son de paja ay en su contorno otras prouincias muy pobladas en grande numero de gente y aqui en esta prouinçia quedo un frayle que se decia fray juº de padilla y un español portugues y un negro y un mestiso y siertos indios de la prouincia de capothan de la nueba españa a el frayle mataron porque se queria vr a la prouincia de los guas que eran sus enemigos el español escapo huyendo en una yegua y despues aporto en la nueba españa saliendo por la uia de panuco los indios de la nueba españa que yban con el frayle lo enterraron con consentimiento de los matadores y se binieron en pos del español hasta que lo alcançaron este español era portugues auja por nombre campo.

el gran rio del espiritu santo que descubrio don ferdo de soto en la tierra de la florida lleua sus corrientes de aquesta tierra pasa por una prouinçia que se diçe arache segun alli tubo por noticia berdadera que no se bieron sus naçimientos porque segun deçian bienen de muy lejos tierra de la cordillera del sur de la parte que desagua a los llanos y atrabiesa toda la tierra llana y rompe la cordillera del norte y sale adonde lo nauegaron los de don fernando de soto esto es mas de treçientas leguas de donde el ba a salir a la mar y por esto y por las grandes acogidas que tiene sale tam poderosa a el mar que an perdido la uista de la tierra y no el agua de ser dulçe.

hasta esta tierra de quiuira fue lo ultimo que se bio y de lo que ya puedo dar noticia o relaçion y agora me coubiene dar la buelta a hablar del campo que dexe en tiguex reposando el inbierno para poder pasar o bolber a buscar estos poblados de quiuira lo qual despues no suçedio ansi porque fue dios seruido que estos descubrimientos quedasen para otras gentes y que nos contentasemos los que alla fuimos con deçir que fuimos los primeros que lo descubrimos y tubimos notiçia de ello.

como hercules conoçer el sitio adonde jullio çesar auia de fundar a seuilla o hispales plega a el señor todo poderoso se sirua con todo que sierto es que si su uoluntad fuera ni franco uasques se bolbiera a la nueba españa tan sin causa ni raçon ni los de don fernando de soto dexaran de poblar tan buena tierra como tenian y tambien poblada y larga mayormente abiendo tenido como tubieron notiçia de nuestro campo.

TERCERA PARTE COMO Y EN QUE SE TRATA AQUELLO QUE ACON-TEÇIO A FRANCISCO UASQUES CORONADO ESTANDO INBERNANDO Y COMO DEXO LA JORNADA Y SE BOLBIO A LA NUEBA ESPAÑA.¹

laus deo.

Capitulo primero como bino de Señora don pedro de touar con gente y se partio para la nueba españa don garci lopes de cardenas.

en el fin de la primera parte de este libro diximos como francisco uasques coronado buelto de quiuira auia ordenado de inbernar en tiguex y benido el inbierno dar la buelta con todo su canpo para descubrir todos aquellos poblados en estos comedios don pedro de touar que como diximos auia vdo a sacar gente de la uilla de san hieronimo llego con la gente que traya y a la berdad considerando que pa ir en demanda de su general a la tierra del indio que llemauan turco le conbenia lleuar buena gente no saco de alla los cediciosos ni reboltosos sino los mas exprimentados y mejores soldados hombres de confiança que pudo y llegados a tiguex aunque hallaron alli el campo no les plugo mucho por que benian ya el pico a el biento creyendo hallar a el general en la tierra rica del indio que decian turco consolaronse con la esperança de la buelta que se auia de hacer y biuian en gran placer y alegria con la esperanca de la buelta que se auia de hacer y de que presto yrià el campo a quiuira con don pedro de touar binieron cartas de la nueba españa ansi del uirrey don Antonio de mendoca como de particulares entre los quales dieron una a don garçia lopes de cardenas en que le hiçieron saber la muerte de un su hermano mayorazgo llamandole fuese a heredar a españa por donde ubo licencia y salio de tiguex con algunas otras personas que ubieron licencia para se vr a reposar a sus casas otros muchos se quisieran yr que lo dexaron por no mostrar flaqueça procuraba en estos comedios a pasiguar algunos pueblos de la comarca que estaban no bien asentados y llamar a los de tiguex a paz y buscar alguna ropa de la tierra porque andaban ya los soldados desnudos y mal tratados llenos de piojos y no los podian agotar ni deshechar de si.

el general francisco uasques coronado auia sido entre sus capitanes y soldados el mas bien quisto y obedeçido capitan que podia auer salido en indias y como la necesidad careçe de ley y los capitanes que recogian la ropa la repartiesen mal tomando para si y sus amigos y criados lo mejor y a los soldados se les repartiese el deshecho começo a aber algunas murmuraçiones y desabrimentos unos por lo dicho y otros por ber que algunos sobre salientes eran reservados del trabajo y de las uelas y mejor repartidos en lo que se repartia asi de ropa como de bastimentos par do se cree praticaban y a no aber en la tierra para que bolber a quiuira que no fue pequeña ocaçion para lo de adelante como se uera.

¹ The heading of the third pert is written on the same page with the preceding text of the second part, there being no break between the end of the second part and the heading which follows it. The following page is left blank.

Capitulo segundo como cayo el general y se hordeno la buelta para la nueba españa.

pasado que fue el inuierno se publico la buelta para quiuira y la gente se comecaua a perçebir de las cosas necesarias y como ninguna cosa esta en esta uida a la dispusiçion de los hombres sino a la ordenaçion de dios todo poderoso fue su uoluntad que los nros no se efectuasen y fue el caso quel general un dia de fiesta se salio a holgar a cauallo como solia y corriendo parejas con el capitan don rodrigo maldonado el yba en un poderoso cauallo y sus criados auian le puesto una cincha nueba que del tiempo debia de estar podrida en la carrera rebento y bino a caer de lado a la parte que yba don rodrigo y a el pasar a el cansole el cauallo con el pie en la cabeça de que llego a punto de muerte y su cura fue larga y temida.

en este comedio quel estaba en la cama don garci lopes de cardenas que auia salido para salir a la nueba españa bolbio de suya huyendo que hallo despoblada la uilla y muerta la gente y cauallos y ganados y llego a tiguex y sabida la triste nueba como el general estaba en los terminos va dichos no se lo osaron decir hasta que estubiese sano y al cabo y a que se lebantaua lo supo y sintio lo tanto que ubo de tornar a recaer y por nentura para benir a hacer lo que hico segun despues se creyo y fue que como se bio de aquella suerte bino le a la memoria que en salamanca un mathematico su amigo le auia dicho que se auia de ber en tierras estrañas señor y poderoso y abia de dar un cayda de que no se auia de poder leuantar y con esta inmaginacion de su muerte le dio deseo de boluer a morir a donde tenia muger y hijos y como del mismo ficico y su surujano que lo curaua y seruia tambien de chismoso suprese las mnrmuraciones que andaban entre los soldados trato secreta y ocultamente con algunos caualleros de su opinion pusieron en pratica la buelta de la nueva españa entre los soldados haciendo juntas y corrillos y que se hiciesen consultas y lo pidiesen con sus alferes a el general co carteles firmados de todos sus soldados lo qual ellos trataron muy por entero y no fue menester gastar mucho tienpo segun ya muchos lo tenian en uoluntad el general mostro des que se lo pidieron que no lo queria hacer sino lo confirmauan todos los caualleros y capitanes dando su parecer firmado y como algunos eran en ello dieronlo luego y aun persuadieron a los otros a hacer lo mismo y ansi dieron parecer que se deuian de boluer a la nueba españa pues no se auia hallado cosa rica ni auia poblado en lo descubrierto donde se pudiesen haçer repartimientos a todo el campo y como les cogio las firmas luego se publico la buelta para la nueua españa y como no puede aber cosa encubierta começose a descubrir el trato doble y hallaronse muchos de los caualleros faltos y corridos y procuraron por todas uias tornar a cobrar sus firmas del general el qual las guardo tanto que no salia de una camara haciendo su dolencia muy mayor poniendo guardas en su persona y camara y de noche eu los altos a donde dormia con todo esto le hurtaron el cofre y se dixo no hallaron en el sus firmas que las tenia en el colchon

por otro cabo se dixo que las cobraron ellos pidieron quel general les diese sesenta hombres escogidos y que ellos quedarian y sustentarian la tierra hasta que el uirrey les embiase socorro o a llamar o que el general dexase el campo y escogiese sesenta hombres con que se fuese pero los soldados ni de una ni de otra manera no quisieron quedar lo uno por aber ya puesto la proa a la nueba españa y lo otro por que bieron clara la discordia que se auia de leuantar sobre quien auia de mandar los caualleros no se sabe si porque auian jurado fidelidad o por tener creydo que los soldados no los faboreçerian aunque agrabiados lo ubieron de su fin y pasar por lo determinado aunque desde alli no obedeçian al general como solian y el era dellos mal quisto y haçia caudal de los soldados y honraba los que fue a benir a el efecto de lo quel queria y que se efetuase la buelta de todo el campo.

Capitulo terçero como se alço Suya y las causas que para ello dieron los pobladores.

ya diximos en el capitulo pasado como don garcia lopes de cardenas bolbio huyendo de suya desque hallo alçada la tierra y que de deçir como y porque se despoblo a la aquella uilla lo qual paso como contare y fue el caso que como ya en aquella uilla no auia quedado sino la gente ruyn entereçada honbres reboltosos y sediciosos puesto que quedaron algunos honrados en los cargos de republica y para gouernar a los demas podia mas la maliçia de los ruynes y cada dia hacian munipudios y tratos diciendo que estabau bendidos y no para ser aprobechados pues en aquella tierra se mandaba por otra parte mas aproposito de la nueba españa que no aquella estaua y ellos quedaban casi por derecho y con esto mouidos sierta compañia haciendo caudillo a un pedro de auila se amotinaron y fueron la buelta de culiacan dexando a diego de alcaraz su capitan con poca gente doliente en aquella uilla de sant hieronimo que no ubo quiẽ los pudiese seguir para los apremiar a que bolbiesẽ en el camino en algunos pueblos les mataron alguna gente y al cabo salie-

ron a culiacan adonde hernando arias de saya bendra los detubo entretenidos con palabras porque aguardaba a juan gallego que auia de benir alli con gente de la nueua españa y que los bolberia algunos temiendolo que auia de ser se huyan de noche para la nueba españa diego de alcaraz que auia quedado con poca gente y doliente aunque quisiera no podia alli sustentarse por el peligro de la yerua mortal que por alli usan traer los naturales los quales sintiendo la flaqueça de los españoles ya no se dexaban tratar como solian abian se ya descubierto antes desto mineros de oro y como estabau en tierra de guerra y no tenian posibilidad no se labrauan estando en esta confuçion no se dexaban de belar y recatar mas que solian.

la uilla estaba poblada çerca de un rio pequeño y una noche a desora bierou fuegos no usados ni acostumbrados que fue causa que doblaron las uelas pero como en toda la noche no sintieron nada a la madrugada se descuidarō y los enemigos entraron tan callados por el pueblo que no fueron uistos hasta que andaban matando y robando algunas gentes salieron a lo llano que tubieron lugar y a el salir hirieron de muerte a el capitan y como algunos españoles se rehiçieron en algunos cauallos bolbieron sobre los enemigos y socorrieron alguna gente aunque fue poca y los enemigos se fueron con la presa sin reçebir daño dexando muertos tres españoles y mucha gente de seruicio y mas de ueinto cauallos.

los españoles que quedaron salieron aquel dia a pie sin cauallos la buelta de culiacan por fuera de caminos y sin ningun bastimento hasta llegar a los coraçones adonde aquellos indios los socorrieron de bastimentos como amigos que siempre fueron y de alli cō grandes trabajos que pasaron llegaron a culiacan adonde hernandarias de saabedra alcalde mayor los recibio y hospedo lo mejor que pudo hasta que juan gallego llego con el socorro que traya para pasar adelante en busca del campo que no poco le peso se obiese despoblado aquel paso creyendo quel campo estaba en la tierra rica que ania dicho el indio que llamaron turco porque lo parecia en su aspeto.

Capitulo quarto como se quedo fray juan de padilla y fray luis en la tierra y el campo se aperçibio la buelta de mexico.

ya quel general francisco uasques uido que todo estaba pacifico y que sus negoçios se auian encaminado a su uoluntad mando que para entrado el mes de abril del año de quinientos y quarenta y tres estubiesen todos aperçebidos para salir la buelta de la nueba españa.

biendo esto un fray juan de padilla frayle de misa de la orden de los menores y otro fray luis lego dixeron a el general que ellos querian quedarse en aquella tierra el fray juan de padilla en quiuira porque le parecia haria alli fructo su dotrina y el fray luis en cicuye y para esto como era quaresma a la saçon predico un domingo aquel sermon del padre de las compañas y fundo su proposito con autoridad de la sagrada escritura y como su celo era combertir aquellas gentes y traer los a la fe y como tubieron liçençia que para esto no era menester embio el general con ellos una compañia que los sacasen hasta cicuye donde se quedo el fray luis y el fray juan paso la buelta de quiuira lleuando el portugues que diximos y el negro y el mestiso y indios de la nueba españa con las guias que auia traydo el general donde en llegando alla dentro de muy poco tiempo lo martiriçaron como contamos en la segunda parte cap otauo y ansi se puede ereer murio martir pues su çelo era santo y bueno.

el fray luis se quedo en cicuye no se a sabido del mas hasta oy aun que antes quel campo saliese de tiguex lleuandole sierta cantidad de obejas para que se le quedasen los que las llebauan toparon acompañado de gente que andaba uiçitando otros pueblos que estaban a quinçe y a ueinte leguas de cicuye y no dio poca buena esperanca que estaba en graçia del pueblo y haria fruto su dotrina aŭque se quexaba que los niejos lo desamparaban y creyo al fin lo matarian yo para mi tengo que como era hombre de buena y santa uida nro señor lo guardaria y daria

gracia que conbirtiese algunas gentes de aquellas y dexase despues de sus dias quien los administrase en la fee y no es de creer otro cosa porque la gente de por alli es piadosa y ninguna cosa cruel antes son amigos o enemigos de la crueldad y guardan la fee y lealtad a los amigos.

el general despachados los frayles temiendo no le dañase el traer gente de aquella tierra a la nueba españa mãdo quel seruiçio que los soldados tenian de los naturales lo dexasen yr libres a sus pueblos adonde quisiesen que a mi ber no lo a serto que mas ualiera se dotrinaran entre christianos.

andaba ya el general alegre y contento llegado el plaço y todos probeydos de lo necesario para su jornada el campo salio de tiguex la buelta de cibola aconteçio en este camino una cosa no poco de notar y fue que con salir los cauallos exercitados a el trabajo gordos y hermosos en diez dias que se tardo en llegar a cibola murieron mas de treinta que no ubo dia que no muriesen dos y tres y mas y despues hasta llegar a culiacan murieron gran numero de ellos cosa no acontecida en toda la jornada.

llegado que fue el campo a cibola se rehiço para salir por el despoblado por ser alli lo ultimo de los poblados de aquella tierra quedando toda aquella tierra pacifica y llana y que se quedaron algunos amigos entre ellos de los nuestros.

Capitulo quinto como el canpo salio del poblado y camino a culiacan y lo que aconteçio cn el camino.

dexando ya por popa podemos decir los poblados que se anian descubierto en la tierra nueba que como tengo dicho eran los siete pueblos de cibola lo primero que se bio y lo prostero que se dexo salio el campo caminando por el despoblado y en dos o tres jornadas nunca dexaron los naturales de seguir el campo tras la retaguardia por coger algun fardaje o gente de seruiçio porque aunque que dabã de paz y auian sido buenos y le a les amigos todania como bieron que se les dexaba la tierra libre se holgauan de ber en su poder gente de la nuestra a aunque se cre no para los enojar como se supo de algunos que no quiseron yr con ellos que fueron de ellos inportunados y rogados todauja lleuaron alguna gente y otros que se anian quedado noluntariamete de los quales el dia de oy abra buenas lenguas el despoblado se camino sin contraste y como salieron eu chichilticale en la segunda jornada llego a el campo juan gallego que yba de la nueba españa con socorro de gente y cosas necesarias para el campo pensando de lo hallar en la tierra del indio que llamauan turco y como juan gallego bido que el canpo se bolbia la prime[ra] palabra que dixo no fue deçir norabuena bengais y no lo siutio tan poco que despues de aber hablado al general y llegados a el campo digo a el aposento no ubiese algunos mobimientos en los caualleros con aquel nuebo socorro que no con pôco trabajo auian allegado tras ta alli teniendo cada dia recuentros con los indios de aquellas partes como se a dicho que estaban alcados ubo algunos tratos y platicas de poblar por alli en alguna parte hasta dar relaçion a el

bisorey de lo que pasaba la gente de los soldados que uenian de la tierra nueba a ninguna cosa daban consentimiento sino en bolber a la nueba españa por donde no ubo efecto nada de lo que se proponia en sus consultas y aunque ubo algunos alborotos al cabo se apasiaguarõ yban con juan gallego algunos de los amotinados que despoblaron la uilla de los coracones asegurados por el v debajo de su palabra v puesto que el general quisiera hacer algun castigo era poco su poder porque ya era desobe desobedecido y poco acatado y de alli adelante de nuebo començo a temer y haciase doliente andando con guarda en algunas partes ubo algunas gritas y de indios y de heridos y muertes de cauallos hasta llegar a batuco donde salieron a el campo indios amigos del ualle del coraçon por ber a el general como amigos que sienpre fueron y ansi auiã tratado a todos los españoles que por sus tierras auian pasado probeyendoles en sus necesidades de bastimentos y gente si necesario era y ansi fueron de los nros siempre muy bien tratados y gratificados en esta jornada se aprobo del agua del menbrillo ser buena contra la verba de estas partes porque en un paso algunas jornadas antes de llegar a el ualle de señora los indios enemigos hirieron a un español llamado mesa y con ser la herida mortal de yerba fresca y tardarse mas de dos oras en curar con el agua no murio puesto que quedolo que la yerba auia inficionado podrido y se cayo la carne hasta dexar los guesos y nierbos desnudos con pestilencial hedor que fue la herida en la muñeca y auia llegado la ponsoña hasta la espalda quando se uino a curar y todo esto desamparo la carne.

caminaba el campo sin tomar reposo porque ya en esta saçon auia falta de bastimentos que como aquellas comarcas estaban alçadas las bituallas no auia adonde las tomar hasta que llego a petlatlan haçiendo algunas entradas en las trabesias por buscar bastimentos patlatlan es de la prouinçia de culiacan y a esta causa estaba de paz aunque despues aca a bido algunas nobedades alli descanso el campo algunos dias por se basteçer y salidos de alli con mayor presteça que de antes procuraron pasar aquellas treinta leguas que ay el ualle de culiacan donde de nuebo los acogieron como gente que benia con su gouernador mal tratado.

Capitulo sexto como el general salio de culiacan para dar quenta a el uisorey del campo que le encargo.

ya parece que en aber llegado a el ualle de culiacan se da fin a los trabajos de esta jornada lo uno por ser el general gouernador y lo otro por estar en tierra de christianos y ansi se començaron luego asentar algunos de la superioridad y dominio que sobre ellos tenian sus capitanes y aun algunos capitanes de la obidencia del general y cada uno haçia ya cabeça de su juego de manera que pasando el general a la uilla que estaua de alli diez leguas mucha de la gente o la mas de ella se le quedo en el ualle reposando y algunos con proposito de no le seguir bien sintio el general que por uia de fuerça ya no era poderoso

aunque la autoridad de ser gouernador le daba otra nueba autoridad determino llebar lo por otra mejor uia que fue mandar prober a todos los capitanes de bastimentos y carne de lo que auía en algunos pueblos que como gouernador estaban en su cabeça y mostrose estar doliente haciendo cama porque los que con el ubiesen de negociar pudiesen hablarle o el con ellos mas libremente sin enpacho ni obenpacion y no dexaba de embiar a llamar algunos particulares amigos para les rogar y encargar hablasen a los soldados y los animasen a salir de alli en su compañia la buelta de la nueba españa y les dixesen lleuaba muy a cargo de los faboreceran si con el uisorey don Antonio de mendoca como en su gouernaçion a los que con el quisiesen quedar en ella y desque ubo negociado salio con su campo en tiempo reçio y principio de las aguas que era por san juan en el qual tiempo lluebe brabamete y los rios de aquel despoblado que se pasan hasta conpostela sõ muchos v muy peligrosos v caudalosos de grandes v brauos lagartos en un rio de los quales estando asentado el campo pasando un soldado de la una parte a la otra a bista de todos fue arrebatado de un lagarto y llebado sin poder ser socorrido el general camino dexando por todas partes gentes que no le querian seguir y llego a mexico con menos de cien hombres a dar quenta a el uisorey don Antonio de mendoca no fue del bien recebido aun que dio sus descargos y desde alli perdio reputacion v gouerno poco tiempo la gouernacion que se le auiã encargado de la nueba galicia porque el uisorey la tomo en si hasta que uino a el la audiencia como a el presente lo ay y este fue el fin que ubieron aquellos descubrimientos y jornada que se hico de la tierra nueba.

quedanos agora deçir por que uia se podria entrar y por mas derecho camino en ella aunque digo que no ay atajo sin trabajo y siempre es lo mejor lo que se sabe porque prebienen bien los hombres lo que saben que a de benir y necesidades en que ya otra uez se bieron y decir sea a que parte cae quiuira ques el rumbo que llebo el campo y a qual parte cae la india mayor que era lo que se pretendia buscar quando el campo salio para alla que agora por aber uillalobos descubierto esta costa de la mar del sur que es por esta uia de poniente se cognoçe y be claramente que se auia de bolber estando como estabamos debajo del norte a el poniente y no haçia oriente como fuimos y con esto dexaremos esta materia y daremos fin a este tratado como ay a hecho relaçion de algunas cosas notables que dexe de contar por las tratar particularmente en los dos capitulos siguientes.

Capitulo septimo de las cosas que le acontecieron al capitan Juan gallego por la tierra alçada lleuando el socorro.

bien se sufrira pues en el capitulo pasado pase en silençio las haçañas quel capitan juan gallego hiço con ueinte compañeros que lleuabase diga en el presente capitulo para que en los tiempos benideros los que lo leyeren y de ello dieren notiçia tengan autor sierto con quien aprobar y que no escribe fabulas como algunas cosas que en nros tiempos

leemos en los libros de cauallerias que si no fuese por lleuar aquellas fabulas de encatamientos ay cosas el dia de oy acontesidas en estas partes por nros españoles en conquistas y recuentros abidos con los naturales que sobrepujan en hechos de admiración no solo a los libros ya dichos sino a los que se escriben de los doçe pares de françia porque tanteado y mirado la fatales fuerças que los autores de aquellos tienpos les atribuyen y las lucidas y resplandesientes armas de que los adornan y las pequeñas estaturas de que agora son los hombres de nros tiempos y las pocas y ruynes armas de en estas partes mas es de admirar las cosas estrañas que con tales armas los nros acometen y hacen el dia de oy que las que escribe de los antiguos pues tambien peleaban ellos con gentes barbaras y desnudas como los nros con indios donde no dexa de aber hombres que entre ellos so esforcados y ualientes y muy certeros flecheros pues le abemos uisto derribar las aues que ban bolando y corriendo tras las liebres flecharlas todo esto he dicho a el fin que algunas cosas que tenemos por fabulosas pueden ser berdaderas y pues cada dia bemos en nros tiempos cosas mayores como an sido las de don ferdo cortes en los benideros tienpos que con tresientos hombres osa se entrar en el riñon de la nueba españa donde tan grande numero de gentes como es mexico y con quinientos españoles la acabase de ganar y señorear en dos años cosa de grande admiracion.

los hechos de don pedro de aluarado en la conquista de guatimala y lo de montejo en tabasco las conquistas de terra firme y del peru cosas eran todas estas para que yo ubiera de callar y pasar en silençio lo que agora quiero contar pero por que estoy obligado a dar relacion de las cosas en esta jornada acontecidas e querido se sepan tambien las oue agora dire con las demas que tengo dicho.

y es ansi quel capitan juan gallego llego a la uilla de culiacan con bien poca gente y alli recogio la que pudo de la que se auia escapado de la uilla de los coraçones o por mejor decir de suya que por todos fueron ueinte y dos hombres y con estos camino por toda aquella tierra poblada en que andubo docientas leguas y de tierra de guerra y gente alçada que auian estado ya en el amistad de los españoles teniendo cada dia o poco menos recuentros con los enemigos y siempre caminaua dexando atras el fardaje con las dos partes de las gentes lleuando continuamente la auangardia con seis o siete españoles sin otros amigos que los lleuaban entrando en los pueblos por fuerça matando y destruyendo y poniendo fuego dando en los enemigos tam de supito y con tanta presteca y denuedo que no les daban lugar a que se juntasen ni entendiesen de suerte que eran tan temidos que no auia pueblo que esperar los osase que ansi huyan de ellos como de un poderoso exercito tanto que les acontecio yr diez dias todo por poblado que no tenian ora de descanso y todo lo hacia con siete compañeros que quando llegaua el fardaje con toda la demas gente no tenian en que entender saluo en robar que ya ellas auian muerto y preso la gente que auian podido auer a las manos y la demas auia huydo y como no paraban aunque los pueblos de adelante tenian algun abiso eran con ellos tam presto que no les daban lugar a se recoger en especial en aquella parte donde auia sido la uilla de los coraçones que alli mato y ahorco buena cantidad de gente en castigo de su rebelion y en todo esto no perdio compañero sin se lo hirieron saluo uno que por despojar a un indio que casi estaba muerto le hirio en el parpalo del ojo quando le ronpio el pelejo y por ser con yerba obiera de morir sino fuera socorrido con el agua del membrillo y perdio el ojo fueron tales estos hijos digo hechos que aquella gente tendra en memoria todo quanto la uida les durare en espeçial quatro o cinco indios amigos que salieron con ellos de los coraçones que quedaron desto tam admirados que los tenian mas por cosa diuina que humana y si como nro campo los topo no los topara obieran de llegar a la tierra del indio que llamauan turco do yban encaminados y lo pasaran sin riesgo segũ la buena orden y gouierno lleuaba y bien dotrinada y exercitada en la guerra de los quales algunos quedaron en esta uilla de culiacan donde yo a el presente escribo esta relaçion y notiçia a donde ansi ellos como yo y los demas que en esta prouincia paramos no nos a faltado trabaios apasiguando y sustentando esta tierra tomando rebeldes y biniendo en probeça y necesidad y en esta ora mas por estar la tierra mas probe y alcancada que nunca lo fue.

Capitulo otauo en que se quentan algunas cosas admirables que se bieron en los llanos con la façion de los toros.

no sin misterio calle y dicimule en la segunda parte deste libro en el capitulo septimo que habla de los llanos las cosas de que hare mençion en este capitulo particular adonde se hallase todo junto pues eran cosas señaladas y no uistas en otras partes y atrebome a las escrebir porque escribo en tiempo que son oy biuos muchos hombres que lo bieron y haran berdadera mi escriptura quien podra crer que caminando por aquellos llanos mill cauallos y quinientas uacas de las nuestras y mas de çinco mill carneros y obejas y mas de mill y quinientas personas de los amigos y seruiçio que acabando de pasar no dexaban mas rastro que si nunca por alli ubieran pasado nadie tanto que era menester haçer montones de guesos y boñigas de uacas a trechos para que la retaguardia guiase tras del canpo y no se perdiesen la yerba aunque menuda en pisandola se enhiestaua tam limpia y derecha como de antes lo estaba.

otra cosa que se hallo a la orilla de una laguna de sal a la parte del sur un grande ayuntamiento de guesos de uacas que tenia de largo un tiro de ballesta o muy poquito menos y de esto casi dos estados en partes y en ancho tres braças y mas en parte donde no ay gente que lo pudiese haçer lo que de ello se entendio fue que con la reseca que debe de haçer el lago o laguna en tiempo de nortes los a juntado de el ganado que muere dentro en la laguna que de uiejo y flaco entrando no puede salir lo que se a de notar es que numero de ganado seria menester para tanta osamenta.

Mar

oresta do que ben a que que he nen bar En como also I neg muy grandes quando he yen le dan la ca la bar ba arrap hando bor es fuelo del medio cuerto bosa a has sou be in dif as belomes merino como deo ne Jap min wern que bonk

que se departies for a for aima del pelo ma dan el belo de medio cues to a trap for mayour un belon y que dan bufolop Partile Lequenos bay en algunas barranan le me fre gan hap to me de Raxel be love como la cule Gia de felego henen la cola corta you bequeingsofotoa dea bolle unalamandra nen alla a mane la de alacas of cofa de ber que quando fon Gecernaf fon Germe Jogy de Commerce delif meg hopy wind hem wy he sad ge min lanenesting faicivit f on who wfor que to dop lighting quese ma la un temanala o

pues querer contar la façion de los toros tambien es de admirar que ningun cauallo ubo a los principios que los biese de cara que no huvese de su bista porque ellos tienen el rrostro ancho y corto de ojo a ojo dos palmos de frente los ojos salidos por el lado que vendo huvendo hen a quien los sigue tienen barbas como cabrones muy grandes quando huyen lleuan la cabeca baxa la barba arrastrando por el suelo del medio cuerpo para atras son señidos el pelo muy merino como de ouejas muy finas y de la sinta para adelante el pelo muy largo de faicion de leon raspante y una grã corcoba mayor que de camello los cuernos cortos y gordos que se descubren poco por cima del pelo mudan el pelo de medio cuerpo atras por mayo en un bellon y quedan perfectos leones para mudarse arrimã a algunos arboles pequeños que ay en algunas barranquillas y alli se rrefriegan hasta que dexan el bellon como la culebra el pelejo tienen la cola corta y un pequeño y sopo a el cabo lleuan la quando corren alta a manera de alacrã es cosa de ber que quando son beçerricos son bermejos y de la manera de los nuestros y con el tiempo y la edad se mudan en color y faicion.

ay otra cosa que todos los toros que se mataron tenian a la creja isquierda hendida teniendolas sanas quando chiquitos este fue un secreto que no se pudo alcançar la causa de ello de la lana segun la finesa se harian buenos paños aunque no de colores por ser ella de color de buriel.

otra cosa es de notar que andan los toros sin bacas en tanto numero que no ay quien los pueda numerar y tam apartados de las uacas que desde donde començamos a ber toros jasta adonde començamos a ber nacas auia mas de quarenta leguas y la tierra adonde andaban era tan llana y esconbrada que por do quiera que los mirasen se bia el cielo por entre las piernas de suerte que si estaban algo lejos pareçian escombrados pinos que juntaban las copas por lo alto y si un solo toro estaba pareçia quatro pinos y por serca que estubiese no se podia mirando por encima ber tierra de la otra parte causaba todo esto ser la tierra tam redonda que do quiera que un hombre se ponia pareçia que estaba en la cumbre y uia el çielo a el rededor de si a tiro de ballesta y por poca cosa que se le ponia delante le quitaba la uista de la tierra.

otras cosas se bieron que por no ser de tanta calidad no las escribo ni hago de ellas minçion aunque no parece es de callar el tener como tienen en beneraçion en algunas partes de los poblados de altos la señal de la cruz por que en acuco en una fuente que estaba en lo llano tenian una cruz de dos palmos de alto de gordor de un dedo hecha de palo con su peña de una uara de quadro y muchos palitos adornados de plumas a el rededor y muchas flores secas desmenuçadas.

en tutahaco en un sepulcro fuera del pueblo parecia aber se enterrado en el frescamente alguien estaua otra cruz a la cabeçera de dos palitos atados con hilo de algodon y flores desmenusadas secas yo digo que a mi pareçer por alguna uia tienen alguna lunbre de cruz de christo nuestro redentor y podria ser por la uia de la india de do ellos proceden. Capitulo nono que trata el rumbo que llebo el campo y como se podria yr a buscar otra uia que mas derecha fuese abiendo de boluer aquella tierra.

mucho quisiera yo agora que para dar a entender lo que quiero deçir ubiera en mi alguna parte de cosmografia o jumetria para que pudiera tantear o compasar la bentaja que puede aber y ay si otra uez saliesen de la nueba españa gentes en demanda de aquella tierra en yr alla por el riñon de la tierra o seguir el camino quel campo llebo pero ayudandome la graçia del señor dire lo que alcanso dandolo a entender lo mejor que a mi sea posible.

ya me pareçe que se tiene entendido quel portugues campo fue el soldado que se escapo quando los de quiuira mataron a fray juan de padilla el quel uino a salir a la nueba españa por panuco abiendo andado por la tierra de los llanos hasta que uino atrabesar la cordillera de la mar del norte dexando siempre la tierra que descubrio don hernando de soto sobre mano isquierda porque este hombre nunca bio el rio del espiritu santo y quando bino acabar de atrabesar la cordillera de la mar del norte cayo sobre panuco de manera que si no se pusiera a demandar por la mar del norte ubiera de salir por la comarca de la marca o tierra de los sacatecas de que ya agora se tiene lumbre.

y para aber de boluer en demanda de quiuira seria aquella uia harto mejor y mas derecha pues ay guias en la nueba españa de las que binieron con el portugues aunque digo que seria mejor y mas derecho por la tierra de los guachichules arrimandose siempre a la cordillera de la mar del sur porque es mas poblada y abria bastimento porque engolfarse en la tierra llana seria perderse por la gran anchura que tiene y ser esteril de comidas aunque sea berdad que dando en las uacas no se pasaria mucha necesidad y esto es solamente para yr en demanda de quiuira y de aquellos pueblos que decia el indio que llemauan turco porque yr por donde fue el campo de franco uasques coronado el grandissimo rodeo porque salen de mexico a el poniente siento y diez leguas y despues a el nordeste cien leguas y a el norte docientas y sinquenta y todo esto es hasta los barrancos de las nacas y con aber andado ochocientas y sinquenta leguas por rumbo derecho no se an desbiado de mexico quatro sientas leguas si es querer yr a la tierra de tiguex para desde alli bolber a el poniente en demanda de la tierra de la india a se de lleuar el camino quel campo llebo porque aunque se quiera tomar otro camino no lo ay que no da lugar el ancon de mar que entra por esta costa adentro hacia el norte sino es que se ubiese de hacer armada de mar que fuese atrabesando este ancon de mar a desembarcar en el paraje de la isla de negros y por alli entrar la tierra adentro atrabesando la cordillera en busca de la tierra do proceden los de tiguex o de otras gentes que tengan aquella poliçia porque aber de entrar por tierra de la florida por la mar del norte ya se a uisto y conosido que quantas jornadas por alli se an hecho an sido infeliçes y no bien afortunadas allende de ques la tierra de aquella parte llena de cienegas y ahogadiça esteril y la mas mala que calienta el sol sino ban a desembarcar pasado el rio del espiritu santo como hiço don hernando de soto y con todo me afirmo que aunque se pase mucho trabajo es lo mejor por la tierra que aya andado y se sepan los aguajes porque se lleuauan las cosas necesarias con mas façilidad y mas abundosamente y en las tierras nueuas los cauallos es lo mas neçesario y lo que mas haçe temer a los enemigos y los que son señores del campo tambien es temida el artilleria donde no saben el uso de ella y para poblados como los que franco uasques descubrio fuera buena alguna pieça de artilleria gruesa para derribar porque el no llebo sino uersillos menores y no hombre ingenioso para que hiciese un trabuco ni otra maquina que los atemorisas el qual es muy necesario.

digo pues que con la lunbre que el dia de oy se tiene de los rumbos que an corrido los nauios por esta costa de la mar del sur an andado descubriêdo por esta parte de poniête y lo que se sabe de la mar del norte haçia la nuruega ques la costa de la florida arriba los que agora entrasen a descubrir por donde franco uasques entro y se hallasen en tierra de gibola o de tiguex bien sabrian a que parte auiã de yr en demanda de la tierra quel marques del ualle don hernando cortes buscaba y la buelta que da el ancou del tiçon para tomar el rumbo berdadero y esto bastara para dar fin a nuestra relaçion en todo lo demas probe a aquel poderoso señor de todas las cosas dios omnipotente quel sabe el como y quando estas tierras seran descubiertas y para quien esta guardada esta buena uentura.

laus deo.

Acabose de tresladar sabado a ueinte y seis de otubre de mill y quinientos y noueta y seis anos en seuilla.

TRANSLATION OF THE NARRATIVE OF CASTAÑEDA

Account of the Expedition to Cibola which took place in the year 1540, in which all those settlements, their ceremonies and customs, are described. Written by Pedro de Castañeda, of Najera.¹

PREFACE

To me it seems very certain, my very noble lord, that it is a worthy ambition for great men to desire to know and wish to preserve for posterity correct information concerning the things that have happened in distant parts, about which little is known. I do not blame those inquisitive persons who, perchance with good intentions, have many times troubled me not a little with their requests that I clear up for them some doubts which they have had about different things that have been commonly related concerning the events and occurrences that took place during the expedition to Cibola, or the New Land, which the good viceroy—may he be with God in His glory 2—Don Antonio de Mendoza, ordered and arranged, and on which he sent Francisco Vazquez de Coronado as captaiu-general. In truth, they have reason for wishing to know the truth, because most people very often make things of which they have heard, and about which they have perchance no knowledge, appear either greater or less than they are. They make nothing of those things that amount to something, and those that do not they make so remarkable that they appear to be something impossible to believe. This may very well have been caused by the fact that, as that country was not permanently occupied, there has not been anyone who was willing to spend his time in writing about its peculiarities, because all knowledge was lost of that which it was not the pleasure of God-He alone knows the reason-that they should enjoy. In truth. he who wishes to employ himself thus in writing out the things that happened on the expedition, and the things that were seen in those lands, and the ceremonies and customs of the natives, will have matter enough to test his judgment, and I believe that the result can not fail to be an account which, describing only the truth, will be so remarkable that it will seem incredible.

¹ There were several representatives of the family of Castañeda among the Spaniards in America as early as the middle of the sixteenth century, but the enly possible mentien of this Pedro, of the Biscayan town of Najera, which I have seen cutside of the present document, is the following item from a Relacion de los pesses de ore que están señalados por indies vacos à les conquistadores de Nueva España y á sus hijos, cuyos nombres se expresan (año 1554), in Pacheco y Cardenas, Dec. de Indias, xiv, 206: "A los nueve hijos de Pero Franco, conquistador, é su mujer, que son: María de Acosts, madre de todos, Pero Francisco de Castañeda, Juana de Castañeda, Inés de Castañeda, Francisco de Castañeda, Lerenzo Franco, Marta de Castañeda, Anton de Vargas y Juana de Castañeda, les están esñalados de entretenimiente en cada un año duzientos y setenta pesos. CCLXX."

And besides, I think that the twenty years and more since that expedition took place have been the cause of some stories which are related. For example, some make it an uninhabitable country, others have it bordering on Florida, and still others on Greater India, which does not appear to be a slight difference. They are unable to give any basis upon which to found their statements. There are those who tell about some very peculiar animals, who are contradicted by others who were on the expedition, declaring that there was nothing of the sort seen. Others differ as to the limits of the provinces and even in regard to the ceremonies and customs, attributing what pertains to one people to others. All this has had a large part, my very noble lord, in making me wish to give now, although somewhat late, a short general account for all those who pride themselves on this noble curiosity, and to save myself the time taken up by these solicitations. Things enough will certainly be found here which are hard to believe. All or the most of these were seen with my own eyes, and the rest is from reliable information obtained by inquiry of the natives themselves. Understanding as I do that this little work would be nothing in itself, lacking authority, unless it were favored and protected by a person whose authority would protect it from the boldness of those who, without reverence, give their murmuring tongues liberty, and knowing as I do how great are the obligations under which I have always been, and am, to your grace, I humbly beg to submit this little work to your protection. May it be received as from a faithful retainer and servant. It will be divided into three parts, that it may be better understood. first will tell of the discovery and the armament or army that was made ready, and of the whole journey, with the captains who were there; the second, of the villages and provinces which were found, and their limits, and ceremonies and customs, the animals, fruits, and vegetation, and in-what parts of the country these are; the third, of the return of the army and the reasons for abandoning the country. although these were insufficient, because this is the best place there is for discoveries—the marrow of the land in these western parts, as will be seen. And after this has been made plain, some remarkable things which were seen will be described at the end, and the way by which one might more easily return to discover that better land which we did not see, since it would be no small advantage to enter the country through the land which the Marquis of the Valley, Don Fernando Cortes, went in search of under the Western star, and which cost him no small sea armament. May it please our Lord to so favor me that with my slight knowledge and small abilities I may be able by relating the truth to make my little work pleasing to the learned and wise readers, when it has been accepted by your grace. For my intention is not to gain the fame of a good composer or rhetorician, but I desire to give a faithful account and to do this slight service to your grace, who will, I hope, receive it as from a faithful servant and soldier, who took part in

it. Although not in a polished style, I write that which happened—that which I heard, experienced, saw, and did.

I always notice, and it is a fact, that for the most part when we have something valuable in our hands, and deal with it without hindrance, we do not value or prize it as highly as if we understood how much we would miss it after we had lost it, and the longer we continue to have it the less we value it; but after we have lost it and miss the advantages of it, we have a great pain in the heart, and we are all the time imagining and trying to find ways and means by which to get it back again. It seems to me that this has happened to all or most of those who went on the expedition which, in the year of our Savior Jesus Christ 1540, Francisco Vazquez Coronado led in search of the Seven Cities. Granted that they did not find the riches of which they had been told. they found a place in which to search for them and the beginning of a good country to settle in, so as to go on farther from there. Since they came back from the country which they conquered and abandoned, time has given them a chance to understand the direction and locality in which they were, and the borders of the good country they had in their hands, and their hearts weep for having lost so favorable an opportunity. Just as men see more at the bullfight when they are upon the seats than when they are around in the ring, now when they know and understand the direction and situation in which they were, and see, indeed, that they can not enjoy it nor recover it, now when it is too late they enjoy telling about what they saw, and even of what they realize that they lost, especially those who are now as poor as when they went there. They have never ceased their labors and have spent their time to no advantage. I say this because I have known several of those who came back from there who amuse themselves now by talking of how it would be to go back and proceed to recover that which is lost, while others enjoy trying to find the reason why it was discovered at all. And now I will proceed to relate all that happened from the beginning.

FIRST PART.

Chapter 1, which treats of the way we first came to know about the Seven Cities, and of how Nuño de Guzman made an expedition to discover them.

In the year 1530 Nuño de Guzman, who was President of New Spain,² had in his possession an Indian, a native of the valley or valleys of Oxitipar, who was called Tejo by the Spaniards. This Indian said he was the son of a trader who was dead, but that when he was a little boy his father had gone into the back country with fine feathers to trade for ornaments, and that when he came back he brought a large amount of gold and silver, of which there is a good deal in that country. He

²President, or head, of the Andiencia, the administrative and judicial board which governed the province.

l'Ternaux rendera thia: "C'est ainsi que l'homme qui se place derrière la barrière qui, dans les courace des taureaux, aépare le epactataur des combattants, voit bien mieux la position dans laquelle il se trouvait lorsqu'il comhattait, qu'alors même qu'il était dans la carrière."

four.d.

went with him once or twice, and saw some very large villages, which he compared to Mexico and its environs. He had seen seven very large towns which had streets of silver workers. It took forty days to go there from his country, through a wilderness in which nothing grew, except some very small plants about a span high. The way they went was up through the country between the two seas, following the northern direction. Acting on this information, Nuño de Guzman got together nearly 400 Spaniards and 20,000 friendly Indians of New Spain, and, as he happened to be in Mexico, he crossed Tarasca, which is in the province of Michoacan, so as to get into the region which the Indian said was to be crossed toward the North sea, in this way getting to the country which they were looking for, which was already named "The Seven Cities." He thought, from the forty days of which the Tejo had spoken, that it would be found to be about 200 leagues, and that they would easily be able to cross the country. Omitting several things that occurred on this journey, as soon as they had reached the province of Culiacan, where his government ended, and where the New Kingdom of Galicia is now, they tried to cross the country, but found the difficulties very great, because the mountain chains which are near that sea are so rough that it was impossible, after great labor, to find a passageway in that region. His whole army had to stay in the district of Culiacan for so long on this account that some rich men who were with him, who had possessions in Mexico, changed their minds, and every day became more anxious to return. Besides this, Nuño de Guzman received word that the Marquis of the Valley, Don Fernando Cortes, had come from Spain with his new title,2 and with great favors and estates, and as Nuño de Guzman had been a great rival of his at the time he was president,3 and had done much damage to his property and to that of his friends, he feared that Don Fernando Cortes would want to pay him back in the same way, or worse. So he decided to establish the town of Culiacan there and to go back with the other men, without doing anything more. After his return from this expedition, he settled at Xalisco, where the city of Compostela is situated, and at Tonala, which is called Guadalaxara,4 and now this is the New Kingdom of Galicia. The guide they had, who was called Tejo, died about this time, and thus the name of these Seven Cities and the search for them remains until now, since they have not been discovered.5

¹The Segunda Relacion Anónima de la Jornada que hizo Nuño de Guzmen, 1529, in Icazbelceta's Documentos para la Historia de Mexico, vol. ii, p. 303, also implies that the name of the "Seven Cities" had already been given to the country which he was trying to discover.

²Marqués del Valle de Osxaca y Capitan General de la Nneva España y de la Coeta del Sur.

^{&#}x27;Guzman had presided over the trial of Cortes, who was in Spain at the time, for the murder of his first wife seven years previously (October, 1522). See Zaragoza's edition of Snarez de Peralta's Tratado, p. 315.

⁴The name was changed in 1540.

⁵The best discussion of the stories of the Seven Caves and the Seven Cities is in Bandelier's Contributions, p. 9, ff.

Chapter 2, of how Francisco Vazquez Coronado came to be governor, and the second account which Cabeza de Vaca gave.

Eight years after Nuño de Guzman made this expedition, he was put in prison by a juez de residencia,1 named the licentiate Diego de la Torre, who came from Spain with sufficient powers to do this.² After the death of the judge, who had also managed the government of that country himself, the good Don Antonio de Mendoza, viceroy of New Spain, appointed as governor of that province Francisco Vazquez de Coronado, a gentleman from Salamanca, who had married a lady in the city of Mexico, the daughter of Alonso de Estrada, the treasurer and at one time governor of Mexico, and the son, most people said, of His Catholic Majesty Don Ferdinand, and many stated it as certain. As I was saying, at the time Francisco Vazquez was appointed governor, he was traveling through New Spain as an official visitor, and in this way he gained the friendship of many worthy men who afterward went on his expedition with him. It happened that just at this time three Spaniards, named Cabeza de Vaca, Dorantes, and Castillo Maldonado, and a negro, who had been lost on the expedition which Pamfilo de Narvaez led into Florida, reached Mexico.3 They came out through Culiacan, having crossed the country from sea to sea, as anyone who wishes may find out for himself by an account which this same Cabeza de Vaca wrote and dedicated to Prince Don Philip, who is now King of Spain and our sovereign.4 They gave the good Don Antonio de Mendoza an account of some large and powerful villages, four and five stories high, of which they had heard a great deal in the countries they had crossed, and other things very different from what turned out to be the truth. The noble viceroy communicated this to the new governor. who gave up the visits he had in hand, on account of this, and hurried his departure for his government, taking with him the negro who had come [with Cabeza de Vaca] with the three friars of the order of Saint Francis, one of whom was named Friar Marcos of Nice, a regular priest, and another Friar Daniel, a lay brother, and the other Friar Antonio de Santa Maria. When he reached the province of Culiacan he sent the friars just mentioned and the negro, who was named Stephen, off in search of that country, because Friar Marcos offered to go and see it. because he had been in Peru at the time Don Pedro de Alvarado went there overland. It seems that, after the friars I have mentioned and the negro had started, the negro did not get on well with the friars. because he took the women that were given him and collected turquoises, and got together a stock of everything. Besides, the Indians in those places through which they went got along with the negro better, because they had seen him before. This was the reason he was sent

inspector

¹A judge appointed to investigate the accounts and administration of a royal official.

²A full account of the licentiate de la Torre and his administration is given by Mota Padilla (ed. Icazbalceta, pp. 103-106). He was appointed jucz March 17, 1536, and died during 1538.

³They appeared in New Spain in April, 1536, before Coronado'e appointment. Castañeda may be right in the rest of hie statement.

⁴This account has been translated by Buckingham Smith. See Bibliography for the full title.

on ahead to open up the way and pacify the Indians, so that when the others came along they had nothing to do except to keep an account of the things for which they were looking.

Chapter 3, of how they killed the negro Stephen at Cibola, and Friar Marcos returned in flight.

After Stephen had left the friars, he thought he could get all the

reputation and honor himself, and that if he should discover those settlements with such famous high houses, alone, he would be considered bold and courageous. So he proceeded with the people who had followed him, and succeeded in crossing the wilderness which lies between the country he had passed through and Cibola. He was so far ahead of the friars that, when these reached Chichilticalli, which is on the edge of the wilderness, he was already at Cibola, which is 80 leagues beyond. It is 220 leagues from Culiacan to the edge of the wilderness, and 80 across the desert, which makes 300, or perhaps 10 more or less. As I said, Stephen reached Cibola loaded with the large quantity of turquoises they had given him and several pretty women whom who had been given him. The Indians who accompanied him carried) his things. These had followed him from all the settlements he had passed, believing that under his protection they could traverse the whole world without any danger. But as the people in this country were more intelligent than those who followed Stephen, they lodged him in a little hut they had outside their village, and the older men and the governors heard his story and took steps to find out the reason he had come to that country. For three days they made inquiries about him and held a council. The account which the negro gave them of two white men who were following him, sent by a great lord, who knew about the things in the sky, and how these were coming to instruct them in divine matters, made them think that he must be a spy or a guide from some nations who wished to come and conquer them, because it seemed to them unreasonable to say that the people were white in the country from which he came and that he was sent by them, he being black. Besides these other reasons, they thought it was hard of him to ask them for turquoises and women, and so they decided to kill him. They did this, but they did not kill any of those who went with him, although they kept some young fellows and let the others, about 60 persons, return freely to their own country. As these, who were badly scared, were returning in flight, they happened to come upon the friars in the desert 60 leagues from Cibola, and told them the sad news, which frightened them so much that they would not even trust these folks who had been with the negro, but opened the packs they were carrying and gave away everything they had except the holy vestments for saying mass. They returned from here by double marches, prepared for anything, without seeing any more of the country except what the Indians told them.

Chapter 4, of how the noble Don Antonio de Mendoza made an expedition to discover Cibola.

After Francisco Vazquez Coronado had sent Friar Marcos of Nice and his party on the search already related, he was engaged in Culiacan about some business that related to his government, when he heard an account of a province called Topira, which was to the north of the country of Culiacan. He started to explore this region with several of the conquerors and some friendly Indians, but he did not get very far, because the mountain chains which they had to cross were very difficult. He returned without finding the least signs of a good country, and when he got back, he found the friars who had just arrived, and who told such great things about what the negro Stephen had discovered and what they had heard from the Indians, and other things they had heard about the South sea and islands and other riches, that, without stopping for anything, the governor set off at once for the City of Mexico, taking Friar Marcos with him, to tell the viceroy about it. He made the things seem more important by not talking about them to anyone except his particular friends, under promise of the greatest secrecy, until after he had reached Mexico and seen Don Antonio de Mendoza. Then he began to announce that they had really found the Seven Cities, which Nuño de Guzman had tried to find, and for the conquest of which he had collected a force, The noble viceroy arranged with the friars of the order of Saint Francis so that Friar Marcos was made father provincial, as a result of which the pulpits of that order were filled with such accounts of marvels and wonders that more than 300 Spaniards and about 800 natives of New Spain collected in a few days.2 There were so many men of such high quality among the Spaniards, that such a noble body was never collected in the Indies, nor so many men of quality in such a small body, there being 300 men. Francisco Vazquez Coronado, governor of New Galicia, was captaingeneral, because he had been the author of it all. The good viceroy Don Antonio did this because at this time Francisco Vazquez was his closest and most intimate friend, and because he considered him to be wise, skillful, and intelligent, besides being a gentleman. Had he paid more attention and regard to the position in which he was placed and the charge over which he was placed, and less to the estates he left behind in New Spain, or, at least, more to the honor he had and might secure from having such gentlemen under his command, things would not have turned out as they did. When this narrative is ended, it will be seen that he did not know how to keep his position nor the government that he held.

¹ Bandelier (Contributions, p. 104) says this was Topia, in Durango, a locality since noted for its rich mines.

²Mota Padilla, xxii, 2, p. 111: "Determinó el virey lograr la ocasion de la mucha gente noble que había en México, que como corcho sobre el agua reposado, se andaba sintener qué hacer ni en qué ocuparse, todos atenidos á que el virey les hiciese algunas mercedes, y á que los vecinos de México les sustentasen á sus mesas; y así, le fué fácil aprestar mas de trescientos hombres, los mas do á caballo, porque ya se crisban muchos; dióles á treinta pesos y prometioles repartimientos en la tierra que se poblase, y mas cuando se afirmaba haber un cerro de plats y otras minas."

of an armed force and to bring together seafle to go to conquer them.

Chapter 5, concerning the captains who went to Cibola.

When the viceroy, Don Antonio de Mendoza, saw what a noble company had come together, and the spirit and good will with which they had all presented themselves, knowing the worth of these men, he would have liked very well to make every one of them captain of an army; but as the whole number was small he could not do as he would have liked, and so he appointed the captains and officers, because it seemed to him that if they were appointed by him, as he was so well obeyed and beloved, nobody would find fault with his arrangements. After everybody had heard who the general was, he made Don Pedro de Tovar ensign general, a young gentleman who was the son of Don Fernando de Tovar, the guardian and lord high steward of the Queen Doña Juana, our demented mistress-may she be in glory-and Lope de Samaniego, the governor of the arsenal at Mexico,1 a gentleman fully equal to the charge, army-master. The captains were Don Tristan de Arellano; Don Pedro de Guevara, the son of Don Juan de Guevara and nephew of the Count of Oñate; Don Garcia Lopez de Cardenas; Don Rodrigo Maldonado, brother-in-law of the Duke of the Infantado; Diego Lopez, alderman of Seville, and Diego Gutierres, for the cavalry. All the other gentlemen were placed under the flag of the general, as being distinguished persons, and some of them became captains later, and their appointments were confirmed by order of the viceroy and by the general, Francisco Vazquez. To name some of them whom I happen to remember, there were Francisco de Barrionuevo, a gentleman from Granada; Juan de Saldivar, Francisco de Ovando, Juan Gallego, and Melchior Diaz-a captain who had been mayor of Culiacan, who, although he was not a gentleman, merited the position he held. The other gentlemen, who were worthy substitutes, were Don Alonso Manrique de Lara; Don Lope de Urrea, a gentleman from Aragon; Gomez Suarez de Figueroa, Luis Ramirez de Vargas, Juan de Sotomayor, Francisco Gorbalan, the commissioner Riberos, and other gentlemen, men of high quality, whom I do not now recall.2 The infantry captain was Pablo de Melgosa of Burgos, and of the artillery, Hernando de Alvarado of the mountain district. As I say, since then I have forgotten the names of many good fellows. It would be well if I could name some of them, so that it might be clearly seen what cause I had for saying that they had on this expedition the most brilliant company ever collected in the Indies to go in search of new lands. But they were unfortunate in having a captain who left in New Spain estates and a pretty wife, a noble and excellent lady, which were not the least causes for what was to happen.

 $^{1}\mathbf{See}$ Mendoza's letter to the King, regarding Samaniego's position.

saw fit

⁴Mota Padilla, xxii, iii, p. 112, mentions among those who had commands on the expedition D. Diego de Guevara and Diego Lopez de Cardenas. The second error may be due to the presence of another Diego Lopez in the party.

Chapter 6, of how all the companies collected in Compostela and set off on the journey in good order.

When the viceroy Don Antonio de Mendoza had fixed and arranged everything as we have related, and the companies and captaincies had been arranged, he advanced a part of their salaries from the chest of His Majesty to those in the army who were in greatest need. And as it seemed to him that it would be rather hard for the friendly Indians in the country if the army should start from Mexico, he ordered them to assemble at the city of Compostela, the chief city in the New Kingdom of Galicia, 110 leagues from Mexico, so that they could begin their journey there with everything in good order. There is nothing to tell about what happened on this trip, since they all finally assembled at Compostela by shrove-tide, in the year (fifteen hundred and) forty-one.1 After the whole force had left Mexico, he ordered Don Pedro de Alarcon to set sail with two ships that were in the port of La Natividad on the South sea coast, and go to the port of Xalisco to take the baggage which the soldiers were unable to carry,2 and thence to sail along the coast near the army, because he had understood from the reports that they would have to go through the country near the seacoast, and that we could find the harbors by means of the rivers, and that the ships could always get news of the army, which turned out afterward to be false, and so all this stuff was lost, or, rather, those who owned it lost it, as will be told farther on. After the viceroy had completed all his arrangements, he set off for Compostela, accompanied by many noble and rich men. He kept the New Year of (fifteen hundred and) forty-one at Pasquaro, which is the chief place in the bishopric of Michoacan, and from there he crossed the whole of New Spain, taking much pleasure in enjoying the festivals and great receptions which were given him, till he reached Compostela, which is, as I have said, 110 leagues. There he found the whole company assembled, being well treated and entertained by Christobal de Oñate, who had the whole charge of that government for the time being. He had had the management of it and was in command of all that region when Francisco Vazquez was made governor.3 All were very glad when he arrived, and he made an examination of the company and found all those whom we have mentioned. He assigned the captains to their companies, and after this was done, on the next day, after they had all heard mass, captains and soldiers together, the viceroy made them a very eloquent short speech, telling them of the fidelity they owed to their general and showing them clearly the benefits which this expedition might afford, from the conversion of those peoples as well as in the profit of those who should conquer the territory, and the advan-

Sunando

¹The correct data is 1540. Castaneda carrios the error throughout the narrative.

^{*}See the instructions given by Mendoza to Alarcon, in Buckingham Smith's Florida, p. 1. The last of them reads: "Llevareys ciertas cossas que doña Beatriz de Strada embla para el Capitan General au marido, y mandareys que en ello y en lo que mas llevaredes para algunos de los eoldados que con él estan que os ayan recomendado amigos ó parientes suyos heya buen recaudo."

³ See the writings of Telle and Mota Padilla concerning Onate. Much of the early prespectly of New Galicia—what there was of it—seems to have been due to Onate's skillful management.

tage to His Majesty and the claim which they would thus have on his favor and aid at all times. After he had finished, they all, both captains and soldiers, gave him their oaths upon the Gospels in a Missal that they would follow their general on this expedition and would obey him in everything he commanded them, which they faithfully performed, as will be seen. The next day after this was done, the army started off with its colors flying. The viceroy, Don Antonio, went with them for two days, and there he took leave of them, returning to New Spain with his friends.

Chapter 7, of how the army reached Chiametla, and the killing of the army-master, and the other things that happened up to the arrival at Culiacan.

After the viceroy Don Antonio left them, the army continued its march. As each one was obliged to transport his own baggage and

¹The following sections from the Fragmento de la Visita hecha á don Antonio de Mendoza, printed in Icazbalceta's Documentos para la Historia de Mexico, ii, 72, add something to the details of the departure of the expedition:

[&]quot;199. Item, si sahen &c. que la gente que salió de la villade S. Miguel de Culuacan, que es el postrer lugar de Galicia de la Nueva España, para ir en descubrimiento de la tierra nueva de Cibola con el capitan general Francisco Vezquez de Coronado, fueron hasta descientos y cincuenta españoles de a caballo, los coales así para sus personas, como para en carruaje, armas, y bastimentos, y municiones, y otras cosas necesarias para el dicho viaje, llevaron mae de mill caballos y acémilas, y así lo dirán los testigos, porque lo vieron y hallaron presentes, y fueron al dicho viaje: digan lo que saben &c.

[&]quot;200. Item, . . . que asimismo con la dicha gente española salieron de la dicha villa de S. Miguel de Culuacan hasta trescientos indios, poco mas ó menos, los cuales fueron de su voluntad á servir en la dicha jornada, y el dicho visorey les mandó socorrer, y se les socorrió con dineros y provisiones, y á los que eran casadne y dejaban acá sus mujeres les proveyó de lo necesario para su sustentamiento, y esto es público y notorio. . .

[&]quot;201. Item, que el diche visurey proveyó para la gente que fué al diche descubrimiento, demas de los socorros que les hizo en dineros, y caballos, y armas y otras cosas, les dió mucha cantidad de ganados vacunos y ovejunos, sin etra mucha cantidad de ganados que llevaban los capitanes y soldados, que bastaron para proveerse todo el tiempo que estuvieron al dicho descubrimiento; y saimismo el dicho visorey les dió mucha cautidad de rescates que llevaba á cargo el fator de S. M., para que con ellos comprasen maiz y las otras cosas de bastimentos de la tierra por do pasasen, porque no se biciese molestia à los indios: . . .

[&]quot;202. Item, . . . que el dicho viaorey mandó y encargó al dicho capitan general tuviese especial cnidado que los indios que desta tierra iban á servir en el dicho descubrimiento, fuesen bien tratados y proveidos de lo que hubiesen menester, y los que se quisiesen volver no fuesen detenidos, antes los enviase ricos y contentos, y el dicho general así lo hizo y cumplió, . . .

[&]quot;203. Item, si sahen que por razon de los dichos caballos y carruaje que llevaron los capitanes y españoles, los indios fueron reservados de llevar cargas de los capitanes y españoles, y si algunos llevaron, seria de su comida, y ropa y bastimentos, como otros españoles lo hacian, que cargaban sus caballos y sue personas de bastimentos, . . .

[&]quot;204. Item, . . . que de todos los dichos indios que fueron á servir en la dicha jornada, murieron tan eclamente hasta veinte 6 treinta personas, y si mas murieran, los testigos lo vieran y supieran: . .

[&]quot;205. Item, . . . que todos los tamemes que los indios dieron, . . . se les pagó muyá su contento á los indios, por mandado del dicho visorey:" . . .

The evidence of the Informacion, which was taken at Compostela just after the army departed, is so suggestive that I have translated the most valuable portions in full at the end of this memoir.

all did not know how to fasten the packs, and as the horses started off fat and plump, they had a good deal of difficulty and labor during the first few days, and many left many valuable things, giving them to anyone who wanted them, in order to get rid of carrying them. In the end necessity, which is all powerful, made them skillful, so that one could see many gentlemen become carriers, and anybody who despised this work was not considered a man. With such labors, which they then thought severe, the army reached Chiametla, where it was obliged to delay several days to procure food. During this time the armymaster, Lope de Samaniego, went off with some soldiers to find food, and at one village, a crossbowman having entered it indiscreetly in pursuit of the enemies, they shot him through the eye and it passed through his brain, so that he died on the spot. They also shot five or six of his companions before Diego Lopez, the alderman from Seville, since the commander was dead, collected the men and sent word to the general. He put a guard in the village and over the provisions. There was great confusion in the army when this news became known. was buried here. Several sorties were made, by which food was obtained and several of the natives taken prisoners. They hanged those who seemed to belong to the district where the army-master was killed.

with Friar Marcos to tell the viceroy Don Antonio de Mendoza the news, as already related, he left orders for Captain Melchior Diaz and Juan de Saldivar to start off with a dozen good men from Culiacan and verify what Friar Marcos had seen and heard. They started and went as far as Chichilticalli, which is where the wilderness begins, 220 leagues from Culiacan, and there they turned back, not finding anything important. They reached Chiametla just as the army was ready to leave, and reported to the general. Although the bad news was kept as mere forces some shortes which go leaked out which did not seem to add fuster to the facts. Friar Marcos, noticing that some were feeling disturbed, cleared away these clouds, promising that what they would see should be good, and that the army was on the way to a country where their hands would be filled, and in this way he quieted them so that they appeared well satisfied. From there the army marched to Culiacan, making some detours into the country to seize provisions. They were two leagues from the town of Culiacan at Easter vespers, when the

¹The account which Mota Padilla gives, cap. xxii, sec. 4, p. 112, is much clearer and more specific than the semewhat confused text of Castañada. He says: "Á Chametla . . . hallsren la tierra alzada, de suerte que fué precise entrar á la sierra cu busca de maiz, y por cabe el masse de campo, Lopez de Samaniego; internáronse en la espesura de un monte, en donde un soldado que inadvertidamente se apartó, fué aprehendido por los indios, dió voces, á las que, como vigilante, acudió el masse de campo, y libró del peligro al soldado, y pareciéndole estar segure, alzó la vista á tiempo que de entre unos matorrales se le disparó una fiecha, que entrándole por un cjo, le atravesó el cerebro. ". . . Samaniego (ers) uno de los mas esforzados capitanes y amado de todos; enterróse en una ramada, de donde despues sus huesos fueron trasladados á Compostella."

^{&#}x27;Compare the Spanish text.—The report of Diaz is incorporated in the letter from Mendoza to the King, translated herein. This letter seems to imply that Diaz stayed at Chichilticalli; but if such was his intention when writing the report to Mendoza, he must have changed his mind and returned with Saldivar as far as Chiametla.

2

inhabitants came out to welcome their governor and begged him not to enter the town till the day after Easter.

Chapter 8, of how the army entered the town of Culiacan and the reception it received, and other things which happened before the departure.

When the day after Easter came, the army started in the morning to go to the town and, as they approached, the inhabitants of the town came out on to an open plain with foot and horse drawn up in ranks as if for a battle, and having its seven bronze pieces of artillery in position, making a show of defending their town. Some of our soldiers were with them. Our army drew up in the same way and began a skirmish with them, and after the artillery on both sides had been fired they were driven back, just as if the town had been taken by force of arms, which was a pleasant demonstration of welcome, except for the artilleryman who lost a hand by a shot, from having ordered them to fire before he had finished drawing out the ramrod. After the town was taken, the army was well lodged and entertained by the townspeople, who, as they were all very well-to-do people, took all the gentlemen and people of quality who were with the army into their own apartments, although they had lodgings prepared for them all just outside the town. Some of the townspeople were not ill repaid for this hospitality, because all had started with fine clothes and accouterments, and as they had to carry provisions on their animals after this, they were obliged to leave their fine stuff, so that many preferred giving it to their hosts instead of risking it on the sea by putting it in the ship that had followed the army along the coast to take the extra baggage, as I have said. After they arrived and were being entertained in the town, the general, by order of the viceroy Don Antonio, left Fernandarias de Saabedra, uncle of Hernandarias de Saabedra, count of Castellar, formerly mayor of Seville, as his lieutenant and captain in this town. The army rested here several days, because the inhabitants had gathered a good stock of provisions that year and each one shared his stock very gladly with his guests from our army. They not only had plenty to eat here, but they also had plenty to take away with them, so that when the departure came they started off with more than six hundred loaded animals. besides the friendly Indians and the servants—more than a thousand persons. After a fortnight had passed, the general started ahead with about fifty horsemen and a few foot soldiers and most of the Indian allies, leaving the army, which was to follow him a fortnight later, with Don Tristan de Arellano in command as his lieutenant.

At this time, before his departure, a pretty sort of thing happened to the general, which I will tell for what it is worth. A young soldier named Trugillo (Truxillo) pretended that he had seen a vision while he was bathing in the river which seemed to be something extraordinary, 1

^{&#}x27;Compare the Spanish text for this whole paragraph. Ternaux renders this clause "feignant d'être très-effrayé."

¹⁴ етн-31

so that he was brought before the general, whom he gave to understand that the devil had told him that if he would kill the general, he could marry his wife, Doña Beatris, and would receive great wealth and other very fine things. Friar Marcos of Nice preached several sermons on this, laying it all to the fact that the devil was jealous of the good which must result from this journey and so wished to break it up in this way. It did not end here, but the friars who were in the expedition wrote to their convents about it, and this was the reason the pulpits of Mexico proclaimed strange rumors about this affair.

The general ordered Truxillo to stay in that town and not to go on the expedition, which was what he was after when he made up that falsehood, judging from what afterward appeared to be the truth. The general started off with the force already described to continue his journey, and the army followed him, as will be related.

Chapter 9, of how the army started from Culiacan and the arrival of the general at Cibola and of the army at Señora and of other things that happened.

The general, as has been said, started to continue his journey from the valley of Culiacan somewhat lightly equipped, taking with him the friars, since none of them wished to stay behind with the army. After they had gone three days, a regular friar who could say mass, named Friar Antonio Victoria, broke his leg, and they brought him back from the camp to have it doctored. He stayed with the army after this, which was no slight consolation for all. The general and his force crossed the country without trouble, as they found everything peaceful, because the Indians knew Friar Marcos and some of the others who had been with Melchior Diaz when he went with Juan de Saldibar to inves-After the general had crossed the inhabited region and came to Chichilticalli, where the wilderness begins, and saw nothing favorable, he could not help feeling somewhat downhearted, for, although the reports were very fine about what was ahead, there was nobody who had seen it except the Indians who went with the negro, and these had already been caught in some lies. Besides all this, he was much affected by seeing that the fame of Chichilticalli was summed up in one tumbledown house without any roof, although it appeared to have been a strong place at some former time when it was inhabited, and it was very plain that it had been built by a civilized and warlike race of strangers who had come from a distance. This building was made of red earth. From here they went on through the wilderness, and in fifteen days came to a river about 8 leagues from Cibola, which they called Red river,1 because its waters were muddy and reddish. In this river they found mullets like those of Spain. The first Indians from that country were seen here—two of them, who ran away to give the news. During

¹Bandelier, in his Gilded Man, identifies this with Zuāi river. The Rio Vermejo of Jaramillo is the Little Colorado or Colorado Chiquito.

the night following the next day, about 2 leagues from the village, some Indians in a safe place yelled so that, although the men were ready for anything, some were so excited that they put their saddles on hind-side before; but these were the new fellows. When the veterans had mounted and ridden round the camp, the Indians fled. None of them could be caught because they knew the country.

The next day they entered the settled country in good order, and when they saw the first village, which was Cibola, such were the curses that some hurled at Friar Marcos that I pray God may protect him from them.

It is a little, unattractive village, looking as if it had been crumpled all up together. There are mansions in New Spain which make a better appearance at a distance. It is a village of about 200 warriors, is three and four stories high, with the houses small and having only a few rooms, and without a courtyard. One yard serves for each section. The people of the whole district had collected here, for there are seven villages in the province, and some of the others are even larger and stronger than Cibola. These folks waited for the army, drawn up by divisions in front of the village. When they refused to have peace on the terms the interpreters extended to them, but appeared defiant, the Santiago² was given, and they were at once put to flight. The Spaniards then attacked the village, which was taken with not a little difficulty, since they held the narrow and crooked entrance. During the attack they knocked the general down with a large stone, and would have killed him but for Don Garcia Lopez de Cardenas and Hernando de Alvarado, who threw themselves above him and drew him away, receiving the blows of the stones, which were not few. But the first fury of the Spaniards could not be resisted, and in less than an hour they entered the village and captured it. They discovered food there, which was the thing they were most in need of.³ After this the whole province was at peace.4

¹Mota Padilla, p. 113: "They reached Tzibola, which was a village divided into two parts, which were encircled in such a way as to make the village round, and the bouses adjoining three and four stories high, with doors opening on a great court or plaza, leaving one or two doors in the wall, so as to go in and out. In the middle of the plaza there is a hatchway or trapdoor, by which they go down to a subterranean hall, the roof of which was of large pine beams, and a little hearth in the floor, and the walls plastered. The Indian men stayed there days and nights playing (or gaming) and the women brought them food; and this was the way the Indians of the neighboring villages lived."

The war cry or "loud invocation addressed to Saiut James before engaging in battle with the Infidels."—Captain John Stevens' Dictionary.

²Compare the translation of the Traslado de las Nuevas berein. There are some striking resemblances between that account and Castaueda's narrative.

⁴ Gomara, Hist. Indias, cap. cexiii, ed. 1554: ''Llegando a Sibola requirieron a los del pueblo que los recibiessen de paz; ca no ynan a lee hazer mal, sino muy gran bien, y prouecho, y que les diessen comida, ca lleuauan falta de ella. Ellos respondieron que no querian, pues yuan armados, y en son de lee der guerra: que tal semblante mostrauan. Assi que cobatieron el pneblo los nuestros, defendieron lo gran rato ochocientos bombres, que dentro estanan: descalabraron a Francisco Vazquez, capitan general del exercito, y a otros muchos Españoles: mas al cabo se salieron huyendo. Entraron los nuestros y nombraron la Granada, por amor del virrey, q es natural dela de España. Es Sibola de basta doziótas casas de tierra y madera tosca, altas quatro y cinco sohrados, y las puertas como escotillones de nao, snhen a ellos con escaleras de palo, que quitan de noche y en tiempos de guerra. Tiene delante cada casa nna cuena, donde como en estufa, se recogen los inuiernos, que son largas, y de muchas

The army which had stayed with Don Tristan de Arellano started to follow their general, all loaded with provisions, with lances on their shoulders, and all on foot, so as to have the horses loaded. With no slight labor from day to day, they reached a province which Cabeza de Vaca had named Hearts (Corazones), because the people here offered him many hearts of animals. He founded a town here and named it San Hieronimo de los Corazones (Saint Jerome of the Hearts). After it had been started, it was seen that it could not be kept up here, and so it was afterward transferred to a valley which had been called Señora. The Spaniards call it Señora, and so it will be known by this name.

From here a force went down the river to the seacoast to find the harbor and to find out about the ships. Don Rodrigo Maldonado, who was captain of those who went in search of the ships, did not find them, but he brought back with him an Indian so large and tall that the best man in the army reached only to his chest. It was said that other Indians were even taller on that coast. After the rains ceased the army went on to where the town of Señora was afterward located, because there were provisions in that region, so that they were able to wait there for orders from the general.

About the middle of the month of October,³ Captains Melchior Diaz and Juan Gallego came from Cibola, Juan Gallego on his way to New Spain and Melchior Diaz to stay in the new town of Hearts, in command of the men who remained there. He was to go along the coast in search of the ships.

Chapter 10, of how the army started from the town of Señora, leaving it inhabited, and how it reached Cibola, and of what happened to Captain Melchior Diaz on his expedition in search of the ships and how he discovered the Tison (Firebrand) river.

After Melchior Diaz and Juan Gallego had arrived in the town of Señora, it was announced that the army was to depart for Cibola; that Melchior Diaz was to remain in charge of that town with 80 men; that Juan Gallego was going to New Spain with messages for the viceroy, and that Friar Marcos was going back with him, because he did not think it was safe for him to stay in Cibola, seeing that his report had

nieues. Aunque no esta mas de $37\frac{1}{2}$ grados de la Equinocial: que sino fuesse por las montañas, seria del temple de Sevilla. Las famosas siete ciudades de fray Marcos de Niça, que estan en especio de seys leguas, ternan obra do 4,000 hombres. Las riquezas de su reyno es no tener que comer, ni que vestir, durādo la nieve siote meses."

^{&#}x27;It is possible that the persistent use of the form Senors, Madame, for the place Sonora, may be due to the copyists, although it is as likely that the Spanish settlers made the change in their common parlance.

³ This should be September. See the next chapter; also the Itinerary.

turned out to be entirely false, because the kingdoms that he had told about had not been found, nor the populous cities, nor the wealth of gold, nor the precious stones which he had reported, nor the fine clothes, nor other things that had been proclaimed from the pulpits. When this had been announced, those who were to remain were selected and the rest loaded their provisions and set off in good order about the middle of September on the way to Cibola, following their general.

Don Tristan de Arellano stayed in this new town with the weakest men, and from this time on there was nothing but mutinies and strife, because after the army had gone Captain Melchior Diaz took 25 of the most efficient men, leaving in his place one Diego de Alcaraz, a man unfitted to have people under his command. He took guides and went toward the north and west in search of the seacoast. After going about 150 leagues, they came to a province of exceedingly tall and strong men-like giants. They are naked and live in large straw cabins built underground like smoke houses, with only the straw roof above ground. They enter these at one end and come out at the other. More than a hundred persons, old and young, sleep in one cabin. When they carry anything, they can take a load of more than three or four hundred weight on their heads. Once when our men wished to fetch a log for the fire, and six men were unable to carry it, one of these Indians is reported to have come and raised it in his arms, put it on his head alone, and carried it very easily.2 They eat bread cooked in the ashes, as big as the large two-pound loaves of Castile. On account of the great cold, they carry a firebraud (tison) in the hand when they go from one place to another, with which they warm the other hand and the body as well, and in this way they keep shifting it every now and then.3 On this account the large river which is in that country was called Rio del Tison (Firebrand river). It is a very great river and is more than 2 leagues wide at its mouth; here it is half a league across.

¹Bandelier, in his Final Report, vol. i, p. 108, suggests the following from the Relacion of Padre Sedelmair, S. J., 1746, which he quotes from the manuscript: "Sus rancherias, por grandes de gentio que sean, se reducen á una ó dos casas, con techo de terrado y zacate, armadas sobre muchos horcones por pilares con viguelos de unos á otros, y hajas, tan capaces que caben en cada una mas de cien personas, con tres divisiones, la primera una enramada del tamaño de la casa y haja para dormir en el verano, luego la segunda division como sala, y la tercera como alcoba, donde por el abrigo meten los viejos y viejas, nuchachitas, escepto los pimes que viven entre ellos, que cada familia tiene su choza aparte." These were evidently the ancestors of the Yuman Indians of Arizona.

²Fletcher, in The World Encompassed by Sir Francis Drake, p. 131, (ed. 1854) tells a similar story of some Indiane whom Drake visited on the coast of California: "Yet are the men commonly so strong of body, that that which 2 or 3 of our men could hardly heare, one of them would take vpon his backe, and without grudging, carrie it easily away, vp hill and downe hill an English mile together." Mota Padilla, cap. xxxii, p. 158, describes an attempt to catch one of these Indians: "Quiso el capitan [Melchior Diaz] remitir a un indio, porque el virey viese eu corpulencia y hallando a un mancebo, trataron de apreserlo; mas hizo tal resistencia, que entre quatro españoles no pudieron amarrarlo, y daba tales gritos, que los obligaron a dejarlo, por no indisponer los animos de aquellos indios."

³Father Sedelmair, in his Relacion, mentions this custom of the Indians. (See Bandelier, Final Report, vol. i, p. 108): "Su frazada en tiempo de frio es un tizon encendido que aplicándole á la hoca del estómago caminan por las mañanas, y calentando ya el sol como á las ocho tiran los tizones, que por muchos que hayan tirado por los caminos, pueden ser guias de los caminantes; de suerte que todos estos rios pueden llarmarse rios del Tizon, nombre que algunas mapas ponen á uno solo."

captain heard that there had been ships at a point three days down toward the sea. When he reached the place where the ships had been, which was more than 15 leagues up the river from the mouth of the harbor, they found written on a tree: "Alarcon reached this place; there are letters at the foot of this tree." He dug up the letters and learned from them how long Alarcon had waited for news of the army and that he had gone back with the ships to New Spain, because he was unable to proceed farther, since this sea was a bay, which was formed by the Isle of the Marquis, which is called California, and it was explained that California was not an island, but a point of the mainland forming the other side of that gulf.

After he had seen this, the captain turned back to go up the river, without going down to the sea, to find a ford by which to cross to the other side, so as to follow the other bank. After they had gone five or six days, it seemed to them as if they could cross on rafts. For this purpose they called together a large number of the natives, who were waiting for a favorable opportunity to make an attack on our men, and when they saw that the strangers wanted to cross, they helped make the rafts with all zeal and diligence, so as to catch them in this way on the water and drown them or else so divide them that they could not help one another. While the rafts were being made, a soldier who had been out around the camp saw a large number of armed men go across to a mountain, where they were waiting till the soldiers should cross the river. He reported this, and an Indian was quietly shut up, in order to find out the truth, and when they tortured him he told all the arrangements that had been made. These were, that when our men were crossing and part of them had got over and part were on the river and part were waiting to cross, those who were on the rafts should drown those they were taking across and the rest of their force should make an attack on both sides of the river. If they had had as much discretion and courage as they had strength and power, the attempt would have succeeded.

When he knew their plan, the captain had the Indian who had confessed the affair killed secretly, and that night he was thrown into the river with a weight, so that the Indians would not suspect that they were found out. The next day they noticed that our men suspected them, and so they made an attack, shooting showers of arrows, but when the horses began to catch up with them and the lances wounded them without mercy and the musketeers likewise made good shots, they had to leave the plain and take to the mountain, until not a man of them was to be seen. The force then came back and crossed all right, the Indian allies and the Spaniards going across on the rafts and the horses swimming alongside the rafts, where we will leave them to continue their journey.²

Cortes.

^t Mota Padilla, sec. xxxii, p. 158, says: Melchior Diss paso el río del Tison "en nnos cestos grandes que los indios tienen aderezados con nn betum que no les pasa el agua, y asidos de él cuatro ó seis iodios, lo llevan nadando, á lo que ayudaron tambien las indias."

To relate how the army that was on its way to Cibola got on: Everything went along in good shape, since the general had left everything peaceful, because he wished the people in that region to be contented and without fear and willing to do what they were ordered. In a province called Vacapan there was a large quantity of prickly pears, of which the natives make a great deal of preserves.1 They gave this preserve away freely, and as the men of the army ate much of it, they all fell sick with a headache and fever, so that the natives might have done much harm to the force if they had wished. This lasted regularly twenty-four hours. After this they continued their march until they reached Chichilticalli. The men in the advance guard saw a flock of sheep one day after leaving this place. I myself saw and followed them. They had extremely large bodies and long wool; their horns were very thick and large, and when they run they throw back their heads and put their horns on the ridge of their back. They are used to the rough country, so that we could not catch them and had to leave them.2

Three days after we entered the wilderness we found a horn on the bank of a river that flows in the bottom of a very steep, deep gully, which the general had noticed and left there for his army to see, for it was six feet long and as thick at the base as a man's thigh. It seemed to be more like the horn of a goat than of any other animal. It was something worth seeing. The army proceeded and was about a day's march from Cibola when a very cold tornado came up in the afternoon, followed by a great fall of snow, which was a bad combination for the carriers. The army went on till it reached some caves in a rocky ridge, late in the evening. The Indian allies, who were from New Spain, and for the most part from warm countries, were in great danger. They felt the coldness of that day so much that it was hard work the next day taking care of them, for they suffered much pain and had to be carried on the horses, the soldiers walking. After this labor the army reached Cibola, where their general was waiting for them, with their quarters all ready, and here they were reunited, except some captains and men who had gone off to discover other provinces.

Chapter 11, of how Don Pedro de Tovar discovered Tusayan or Tutahaco³ and Don Garcia Lopez de Cardenas saw the Firebrand river and the other things that had happened.

While the things already described were taking place, Cibola being at peace, the General Francisco Vazquez found out from the people of the

¹The Zunie make a similar cort of preceives from the fruit of the tuna and the yucca. See Cuching in The Millstone, Indianapolis, July, 1884, pp. 108-109.

²Compare the Spanish text for thie whole description. Mota Padilla, sec. xxii, 6, p. 113, says: "Chichilticali (que quiere decir casa colorada, por una que estaba en él embarrada con tierra colorada, que llaman almagre); aquí se hallaron pinos cou grandes piñas de piñones mny buence; y mas adelante, en la cima de unas peñas, se hallaron cabezas de carneros de grandes cuernos, y algunos dijeron haber visto tres 6 cuatro carneros de aquellos, y que eran muy ligeros (de estos animales se han vieto en el Catay, que es la Tartaria.)"

³Compare chapter 13. These two groups of puebles were not the same.

province about the provinces that lay around it, and got them to tell their friends and neighbors that Christians had come into the country, whose only desire was to be their friends, and to find out about good lands to live in, and for them to come to see the strangers and talk with them. They did this, since they know how to communicate with one another in these regions, and they informed him about a province with seven villages of the same sort as theirs, although somewhat different. They had nothing to do with these people. This province is called Tusayan. It is twenty-five leagues from Cibola. The villages are high and the people are warlike.

The general had sent Don Pedro de Tovar to these villages with seventeen horsemen and three or four foot soldiers. Juan de Padilla, a Franciscan friar, who had been a fighting man in his youth, went with them. When they reached the region, they entered the country so quietly that nobody observed them, because there were no settlements or farms between one village and another and the people do not leave the villages except to go to their farms, especially at this time, when they had heard that Cibola had been captured by very fierce people, who traveled on animals which ate people. This information was generally believed by those who had never seen horses, although it was so strange as to cause much wonder. Our men arrived after nightfall and were able to conceal themselves under the edge of the village, where they heard the natives talking in their houses. But in the morning they were discovered and drew up in regular order, while the natives came out to meet them, with bows, and shields, and wooden clubs, drawn up in lines without any confusion. The interpreter was given a chance to speak to them and give them due warning, for they were very intelligent people, but nevertheless they drew lines and insisted that our men should not go across these lines toward their village.1 While they were talking, some men acted as if they would cross the lines, and one of the natives lost control of himself and struck a horse a blow on the cheek of the bridle with his club. Friar Juan, fretted by the time that was being wasted in talking with them, said to the captain: "To tell the truth, I do not know why we came here." When the men heard this, they gave the Santiago so suddenly that they ran down many Indians and the others fled to the town in confusion. Some indeed did not have a chance to do this, so quickly did the people in the village come out with presents, asking for peace.² The captain ordered his force to collect, and, as the natives did not do any more harm, he and those who were with him found a place to establish their headquarters near the village. They had dismounted here when the natives came peacefully, saying that they had come to give in the submission of the whole province and that they wanted him to be friends with them and to accept the presents which they gave him.

¹Compare the lines which the Hopi or M ki Indians still mark with sacred meal during their festivals, as described by Dr Fewkes in his "Few Snmmer Ceremonials," in vol. ii of the Journal of American Ethnology and Archæology.

²Compare the Spanish text.

This was some cotton cloth, although not much, because they do not make it in that district. They also gave him some dressed skins and corn meal, and pine nuts and corn and birds of the country. Afterward they presented some turquoises, but not many. The people of the whole district came together that day and submitted themselves, and they allowed him to enter their villages freely to visit, buy, sell, and barter with them.

It is governed like Cibola, by an assembly of the oldest men. They have their governors and generals. This was where they obtained the information about a large river, and that several days down the river there were some people with very large bodies.

As Don Pedro de Toyar was not commissioned to go farther, he returned from there and gave this information to the general, who dispatched Don Garcia Lopez de Cardenas with about twelve companions to go to see this river. He was well received when he reached Tusayan and was entertained by the natives, who gave him guides for his journey. They started from here loaded with provisions, for they had to go through a desert country before reaching the inhabited region, which the Indians said was more than twenty days' journey. After they had gone twenty days they came to the banks of the river, which, seemed to be more than 3 or 4 leagues above the stream which flowed between them. This country was elevated and full of low twisted pines, very cold, and lying open toward the north, so that, this being the warm season, no one could live there on account of the cold. spent three days on this bank looking for a passage down to the river. which looked from above as if the water was 6 feet across, although the Indians said it was half a league wide. It was impossible to descend, for after these three days Captain Melgosa and one Juan Galeras and another companion, who were the three lightest and most agile men, made an attempt to go down at the least difficult place, and went down until those who were above were unable to keep sight of them. They returned about 4 oclock in the afternoon, not having succeeded in reaching the bottom on account of the great difficulties which they found, because what seemed to be easy from above was not so, but instead very hard and difficult. They said that they had been down about a third of the way and that the river seemed very large from the place which they reached, and that from what they saw they thought the Indians had given the width correctly. Those who stayed above had estimated that some huge rocks on the sides of the cliffs seemed to be about as tall as a man, but those who went down swore that when they reached these rocks they were bigger than the great tower of Seville. They did not go farther up the river, because they could not get water. Before this they had had to go a league or two inland every day late in the evening in order to find water, and the guides said that if they should go four days farther it would not be possible

- to those standing on the edge of them,

¹Compare the Spanish text. Ternaux translates it: "Les bords sont tellement élevés qu'ils croyaient être à trois ou quatre lieues en l'air."

to go on, because there was no water within three or four days, for when they travel across this region themselves they take with them women loaded with water in gourds, and bury the gourds of water along the way, to use when they return, and besides this, they travel in one day over what it takes us two days to accomplish.

This was the Tison (Firebrand) river, much nearer its source than where Melchior Diaz and his company crossed it. These were the same kind of Indians, judging from what was afterward learned. They came back from this point and the expedition did not have any other result. On the way they saw some water falling over a rock and learned from the guides that some bunches of crystals which were hanging there were salt. They went and gathered a quantity of this and brought it back to Cibola, dividing it among those who were there. They gave the general a written account of what they had seen, because one Pedro de Sotomayor had gone with Don Garcia Lopez as chronicler for the army. The villages of that province remained peaceful, since they were never visited again, nor was any attempt made to find other peoples in that direction.

Chapter 12, of how people came from Cicuye to Cibola to see the Christians, and how Hernando de Alvarado went to see the cows.

While they were making these discoveries, some Indians came to Cibola from a village which was 70 leagues east of this province, called Cicuye. Among them was a captain who was called Bigotes (Whiskers) by our men, because he wore a long mustache. He was a tall, well-built young fellow, with a fine figure. He told the general that they had come in response to the notice which had been given, to offer themselves as friends, and that if we wanted to go through their country they would consider us as their friends. They brought a present of tanned hides and shields and head-pieces, which were very gladly received, and the general gave them some glass dishes and a number of pearls and little bells which they prized highly, because these were things they had never seen. They described some cows which, from a picture that one of them had painted on his skin, seemed to be cows, although from the hides this did not seem possible, because the hair was woolly and snarled so that we could not tell what sort of skins they had. The general ordered Hernando de Alvarado to take 20 companions and go with them, and gave him a commission for eighty days, after which he should return to give an account of what he had found.1

Captain Alvarado started on this journey and in five days reached a village which was on a rock called Acuco² having a population of about 200 men. These people were robbers, feared by the whole country

¹The report of Alvarsdo, translated heroin, is probably the official account of what he accomplished.

²In regard to the famous rock fortress of Acoma see Bandelier's Introduction, p. 14, and his Final Report, vol. i, p. 133. The Spaniards called it by a name resembling that which they heard applied to it in Zuñi-Cibola. The true Zuñi name of Acoma, on the authority of Mr F. W. Hodge, is Hákukha; that of the Acoma people, Hákukwo.

round about. The village was very strong, because it was up on a rock out of reach, having steep sides in every direction, and so high that it was a very good musket that could throw a ball as high. There was only one entrance by a stairway built by hand, which began at the top of a slope which is around the foot of the rock. There was a broad stairway for about 200 steps, then a stretch of about 100 narrower steps, and at the top they had to go up about three times as high as a man by means of holes in the rock, in which they put the points of their feet, holding on at the same time by their hands. There was a wall of large and small stones at the top, which they could roll down without showing themselves, so that no army could possibly be strong enough to capture the village. On the top they had room to sow and store a large amount of corn, and cisterns to collect snow and water. people came down to the plain ready to fight, and would not listen to any arguments. They drew lines on the ground and determined to prevent our men from crossing these, but when they saw that they would have to fight they offered to make peace before any harm had been done. They went through their forms of making peace, which is to touch the horses and take their sweat and rub themselves with it, and to make crosses with the fingers of the hands. But to make the most secure peace they put their hands across each other, and they keep this peace inviolably. They made a present of a large number of [turkey-| cocks with very big wattles, much bread, tanned deerskins, pine [piñon] nuts, flour [corn meal], and corn.

From here they went to a province called Triguex, three days dis-The people all came out peacefully, seeing that Whiskers was with them. These men are feared throughout all those provinces. Alvarado sent messengers back from here to advise the general to come and winter in this country. The general was not a little relieved to hear that the country was growing better. Five days from here he came to Cicuye,² a very strong village four stories high. The people came out from the village with signs of joy to welcome Hernando de Alvarado and their captain, and brought them into the town with drums and pipes something like flutes, of which they have a great many. They made many presents of cloth and turquoises, of which there are quantities in that region. The Spaniards enjoyed themselves here for several days and talked with an Indian slave, a native of the country toward Florida, which is the region Don Fernando de Soto discovered. This fellow said that there were large settlements in the farther part of that country. Hernando de Alvarado took him to guide them to the cows; but he told them so many and such great things about the wealth of gold and silver in his country that they did not care about looking for cows, but returned after they had seen some few, to report the rich news to the general.

¹An error for Tiguex, at or near the present Bernalillo. Simpson located this near the mouth of the river Puerco, southeast of Acoma, but I follow Bandelier, according to whom Alvarado pursued a northeasterly direction from Acoma. See his Introduction, p. 30, and Final Report, vol. i, p. 129.

²Pecos. Besides his Final Report, vol. i, p. 127, see Bandelier's Report on the Pecos Rnins.

They called the Indian "Turk," because he looked like one. Meanwhile the general had sent Don Garcia Lopez de Cardenas to Tiguex with men to get lodgings ready for the army, which had arrived from Señora about this time, before taking them there for the winter; and when Hernando de Alvarado reached Tiguex, on his way back from Cicuye, he found Don Garcia Lopez de Cardenas there, and so there was no need for him to go farther. As it was necessary that the natives should give the Spaniards lodging places, the people in one village had to abandon it and go to others belonging to their friends, and they took with them nothing but themselves and the clothes they had on. Information was obtained here about many towns up toward the north, and I believe that it would have been much better to follow this direction than that of the Turk, who was the cause of all the misfortunes which followed.

Chapter 13, of how the general went toward Tutahaco with a few men and left the army with Don Tristan, who took it to Tiguex.

Everything already related had happened when Don Tristan de Arellano reached Cibola from Señora. Soon after he arrived, the general, who had received notice of a province containing eight villages, took 30 of the men who were most fully rested and went to see it, going from there directly to Tiguex with the skilled guides who conducted him. He left orders for Don Tristan de Arellano to proceed to Tiguex by the direct road, after the men had rested twenty days. On this journey, between one day when they left the camping place and midday of the third day, when they saw some snow-covered mountains, toward which they went in search of water, neither the Spaniards nor the horses nor the servants drank anything. They were able to stand it because of the severe cold, although with great difficulty. In eight days they reached Tutahaco, where they learned that

The account which Mota Padilla (oap. xxxii, 5, p. 161) gives of the Turk and his stories is very eignificant: Alvarado "halló un indio en aquellos llanos quien le dijo, mas por señas que por voces, sor de una provincia que distaba treinta soles, la cual se llamaba Copala, y al indio se le puso por nombre el Turco, por ser muy moreno, apersonado y de buena disposicion; y les dijo tantas cosas de aquella provincia, que los paso en admiracion, y en especial que habia tanta cantidad de oro, que no solo podian cargar los caballos, sino carros; que habia nna laguna en la que navegaban canoas, y que las del cacique tenian argollas de oro; y para que se explicaso, le mostraban plata, y decia que no, sino como un anillo que vió do oro: decia que á su cacique lo sacaban en andas á las guerras, y que cuando queria, les quitaban los bozales á unos lebreles que despedazaban á los enemigos; que tenian una casa muy grande, adonde todos acudian á servirlo; que en las puertas tenian mantas de algodon."

Gomara, Indias, cap. cexiiii, adds some details: "Viendo la poca gente, y muestra de riqueza, dieron

Gomara, Indias, cap. cexiiii, adds soms details: "Viendo la poca genta, y muestra de riqueza, dieron los soldados muy pocas gracias a los frayles, que conellos ynan, y que loauan aquella tierra de Sibola: y por no boluer a Mexico sin hazer algo, ni las manos vazias, acordaron de passar adelante, que les dezian ser mejor tierra. Assi que fueron a Acnoo, lugar sobre vn fortiesimo peñol, y desde alli fue don Garci lopez de Cardenas con su compañia de canallos a la mar, y Francisco Vazquez con los de mas a Tiguex, que esta ribera do vn gran rio. Alli tuuieron nueua de Axa, y Quiuira: donde dezian, que estaua vn Rey, dicho por nombro Tatarrax, barbudo, canos, y rico, que ceñia vn bracamarte, que rezana en horas, que adoraua vna cruz de oro, y vna ymagen de muger, Señora Del cielo. Mucho alegro, y sostuuo esta nneua al exercito, aunque algunos la tuuieron por falsa, y ochadiza de frayles. Detorminaron yr alla con intencion de inuernar en tierra tan rioa como se souana."

²Coronado probably reached the Rio Grands near the present Isleta. Jaramillo applies this name to Acoma, and perhaps he is more correct, if we ought to read it Tutahsio, since the Tiguas (the inhabitants of Isleta, Sandia, Taos, and Picurie pueblos) call Acoma Tuthea-uây, according to Bandelier, Gilded Man, p. 211.

there were other towns down the river. These people were peaceful. The villages are terraced, like those at Tiguex, and of the same style. The general went up the river from here, visiting the whole province, until he reached Tiguex, where he found Hernando de Alvarado and the Turk. He felt no slight joy at such good news, because the Turk said that in his country there was a river in the level country which was 2 leagues wide, in which there were fishes as big as horses, and large numbers of very big canoes, with more than 20 rowers on a side, and that they carried sails, and that their lords sat on the poop under awnings, and on the prow they had a great golden eagle. He said also that the lord of that country took his afternoon nap under a great tree on which were hung a great number of little gold bells, which put him to sleep as they swung in the air. He said also that everyone had their ordinary dishes made of wrought plate, and the jugs and bowls were of gold. He called gold acochis. For the present he was believed, on account of the ease with which he told it and because they showed him metal ornaments and he recognized them and said they were not gold, and he knew gold and silver very well and did not care anything about other metals.

The general sent Hernando de Alvarado back to Cicuye to demand some gold bracelets which this Turk said they had taken from him at the time they captured him. Alvarado went, and was received as a friend at the village, and when he demanded the bracelets they said they knew nothing at all about them, saying the Turk was deceiving him and was lying. Captain Alvarado, seeing that there were no other means, gotthe captain Whiskers and the governor to come to his tent, and when they had come he put them in chains. The villagers prepared to fight, and let fly their arrows, denouncing Hernando de Alvarado, and saying that he was a man who had no respect for peace and friendship. Hernando de Alvarado started back to Tiguex, where the general kept them prisoners more than six months. This began the want of confidence in the word of the Spaniards whenever there was talk of peace from this time on, as will be seen by what happened afterward.

Chapter 14, of how the army went from Cibola to Tiguex and what happened to them on the way, on account of the snow.

We have already said that when the general started from Cibola, he left orders for Don Tristan de Arellano to start twenty days later. He did so as soon as he saw that the men were well rested and provided with food and eager to start off to find their general. He set off with his force toward Tiguex, and the first day they made their camp in the best, largest, and finest village of that (Cibola) province. This is the only village that has houses with seven stories. In this village certain houses are used as fortresses; they are higher than the others and set

¹This was Matsaki, at the northwestern hase of Thunder mountain, about 18 miles from Hawikuh, where the advance force had encamped.

up above them like towers, and there are embrasures and loopholes in them for defending the roofs of the different stories, because, like the other villages, they do not have streets, and the flat roofs are all of a height and are used in common. The roofs have to be reached first, and these upper houses are the means of defending them. It began to snow on us there, and the force took refuge under the wings of the village, which extend out like balconies, with wooden pillars beneath, because they generally use ladders to go up to those balconies, since they do not have any doors below.

The army continued its march from here after it stopped snowing, and as the season had already advanced into December, during the ten days that the army was delayed, it did not fail to snow during the evenings and nearly every night, so that they had to clear away a large amount of snow when they came to where they wanted to make a camp. The road could not be seen, but the guides managed to find it, as they knew the country. There are innipers and pines all over the country, which they used in making large brushwood fires, the smoke and heat of which melted the snow from 2 to 4 yards all around the fire. It was a dry snow, so that although it fell on the baggage and covered it for half a man's height it did not hurt it. It fell all night long, covering the baggage and the soldiers and their beds, piling up in the air, so that if anyone had suddenly come upon the army nothing would have been seen but mountains of snow. The horses stood half buried in it. It kept those who were underneath warm instead of cold. army passed by the great rock of Acuco, and the natives, who were peaceful, entertained our men well, giving them provisions and birds, although there are not many people here, as I have said. Many of the gentlemen went up to the top to see it, and they had great difficulty in going up the steps in the rock, because they were not used to them, for the natives go up and down so easily that they carry loads and the women carry water, and they do not seem even to touch their hands. although our men had to pass their weapons up from one to another.

From here they went on to Tiguex, where they were well received and taken care of, and the great good news of the Turk gave no little joy and helped lighten their hard labors, although when the army arrived we found the whole country or province in revolt, for reasons which were not slight in themselves, as will be shown, and our men had also burnt a village the day before the army arrived, and returned to the camp.¹

Chapter 15, of why Tiguex revolted, and how they were punished, without being to blame for it.

It has been related how the general reached Tiguex, where he found Don Garcia Lopez de Cardenas and Hernando de Alvarado, and how he

¹The Spanish manuscript is very confusing throughout this chapter. As usual, Ternaux passes over most of the passages which have given trouble, omitting what he could not guess.

sent the latter back to Cicuye, where he took the captain Whiskers and the governor of the village, who was an old man, prisoners. The people of Tiguex did not feel well about this seizure. In addition to this, the general wished to obtain some clothing to divide among his soldiers, and for this purpose he summoned one of the chief Indians of Tiguex. with whom he had already had much intercourse and with whom he was on good terms, who was called Juan Aleman by our men, after a Juan Aleman¹ who lived in Mexico, whom he was said to resemble. The general told him that he must furnish about three hundred or more pieces of cloth, which he needed to give his people. He said that he was not able to do this, but that it pertained to the governors; and that besides this, they would have to consult together and divide it among the villages, and that it was necessary to make the demand of each town separately. The general did this, and ordered certain of the gentlemen who were with him to go and make the demand; and as there were twelve villages, some of them went on one side of the river and some on the other. As they were in very great need, they did not give the natives a chance to consult about it, but when they came to a village they demanded what they had to give, so that they could proceed at once. Thus these people could do nothing except take off their own cloaks and give them to make up the number demanded of them. And some of the soldiers who were in these parties, when the collectors gave them some blankets or cloaks which were not such as they wanted, if they saw any Indian with a better one on, they exchanged with him without more ado, not stopping to find out the rank of the man they were stripping, which caused not a little hard feeling.

Besides what I have just said, one whom I will not name, out of regard for him, left the village where the camp was and went to another village about a league distant, and seeing a pretty woman there he called her husband down to hold his horse by the bridle while he went up; and as the village was entered by the upper story, the Indian supposed he was going to some other part of it. While he was there the Indian heard some slight noise, and then the Spaniard came down, took his horse, and went away: The Indian went up and learned that he had violated, or tried to violate, his wife, and so he came with the important men of the town to complain that a man had violated his wife, and he told how it happened. When the general made all the soldiers and the persons who were with him come together, the Indian did not recognize the man, either because he had changed his clothes or for whatever other reason there may have been, but he said that he could tell the horse, because he had held his bridle, and so he was taken to the stables, and found the horse, and said that the master of the horse must be the man. He denied doing it, seeing that he had not been recognized, and it may be that the Indian was mistaken in the horse;

¹ Dutch Jack, perhaps.

anyway, he went off without getting any satisfaction.¹ The next day one of the Indians, who was guarding the horses of the army, came running in, saying that a companion of his had been killed, and that the Indians of the country were driving off the horses toward their villages. The Spaniards tried to collect the horses again, but many were lost, besides seven of the general's mules.²

The next day Don Garcia Lopez de Cardenas went to see the villages and talk with the natives. He found the villages closed by palisades and a great noise inside, the horses being chased as in a bull fight and shot with arrows. They were all ready for fighting. Nothing could be done, because they would not come down onto the plain and the villages are so strong that the Spaniards could not dislodge them. The general then ordered Don Garcia Lopez de Cardenas to go and surround one village with all the rest of the force. This village was the one where the greatest injury had been done and where the affair with the Indian woman occurred. Several captains who had gone on in advance with the general, Juan de Saldivar and Barrionuevo and Diego Lopez and Melgosa,3 took the Indians so much by surprise that they gained the upper story, with great dauger, for they wounded many of our men from within the houses. Our men were on top of the houses in great danger for a day and a night and part of the next day, and they made some good shots with their crossbows and muskets. The horsemen on the plain with many of the Indian allies from New Spain smoked them out from the cellars4 into which they had broken, so that they begged for peace.⁵ Pablo de Melgosa and Diego Lopez, the alderman from Seville, were left on the roof and answered the Indians with the same signs they were making for peace, which was to make a cross. They then put down their arms and received pardon. They were taken to the tent of Don Garcia, who, according to what he said, did not know about the peace and thought that they had given themselves up of their own accord because they had been conquered. As he had been ordered by the general not to take them alive, but to make an example of them so that the other natives would fear the Spaniards, he ordered 200 stakes to be prepared at once to burn them alive.

¹The instructions which Mendoza gave to Alarcon show how carefully the viceroy tried to guard against any such trouble with the natives. Buckingham Smith's Florida, p. 4: "Iten: si poblaredes en alguna parte, no sea entre los yndios, sino apartsdo dellos, y mandareys que ningnn español ni otra persona de las vuestras vaya al lugar ni á las caseas de los yndios sino fuere con expressa licencia vuestra, y al que lo contrario hiziere castigalle eye muy asperamente, y la licencia aveys de dalla las vezes que fuere necessario para alguna coesa que convenga y á personse de quien vos esteys confiado que no hará coesa mal hecha, y estad muy advertido en guardar esta orden, porque es coesa que conviene mas de lo que vos podeys pensar."

^{&#}x27;Espejo, Relacion del Visje, 1584 (Pacheco y Cardenas, Doc. de Indias, vol. xv. p. 175), says that at Pusla (Tiguex) pueblo, 'hallamos relacion muy verdedera; que estubo en esta provincia Francisco Vazquez Coronado y le matsron en ella uneve soldados y cuarenta caballos, y que por este respeto babia asolado la gente de un pueblo desta provincia, y destos nos dieron razon los naturales destos pueblos por señas que entendimos.''

³Ternaux says Diego Lopez Melgosa, and when Melgosa's name appears again be has it Pablo Lopez Melgosa.

⁴Evidently the underground, or partially underground, ceremonial chambers or kivas,

⁵Compare the Spanish text.

Nobody told him about the peace that had been granted them, for the soldiers knew as little as he, and those who should have told him about it remained silent, not thinking that it was any of their business. Then when the enemies saw that the Spaniards were binding them and beginning to roast them, about a hundred men who were in the tent began to struggle and defend themselves with what there was there and with the stakes they could seize. Our men who were on foot attacked the tent on all sides, so that there was great confusion around it, and then the horsemen chased those who escaped. As the country was level, not a man of them remained alive, unless it was some who remained hidden in the village and escaped that night to spread throughout the country the news that the strangers did not respect the peace they had made, which afterward proved a great misfortune. After this was over, it began to snow, and they abandoned the village and returned to the camp just as the army came from Cibola. 1

Chapter 16, of how they besieged Tiguex and took it and of what happened during the siege.

As I have already related, it began to snow in that country just after they captured the village, and it snowed so much that for the next two months it was impossible to do anything except to go along the roads to advise them to make peace and tell them that they would be pardoned and might consider themselves safe, to which they replied that they did not trust those who did not know how to keep good faith after they had once given it, and that the Spaniards should remember that they were keeping Whiskers prisoner and that they did not keep their word when they burned those who surrendered in the village. Don Garcia Lopez de Cardenas was one of those who went to give this notice. He started out with about 30 companions and went to the village of Tiguex to talk with Juan Aleman. Although they were hostile, they talked with him and said that if he wished to talk with them he must dismount and they would come out and talk with him about a peace, and

Gomara, csp. ccxiiii, gives the following account of these events: "Fueronse los Indios vna noche y amanecieron muertos treynta cauallos, que puec temor al exercito. Caminando, quemaron vn lugar, y en otro que acometieron, las mataron ciertos Españoles, y hirieron cinquenta cauallos, y metieron dentro los vezinos a Francisco de Ouādo, herido, o muerto, para comer, y sacrificar, a lo que penaaron, o quies para mejor ver, que bombrea eran los Españoles, ca no ae hallo por alli rastro de sacrificio humano. Pusieron cerco los nuestros al lugar, pero no lo pudieron tomar en mas de quarenta, y cinco dias. Beuian niene los cercados por falta de agua, y viendose perdidos, hizieron vna hoguera, echaron en ella sus mātas, plumajea, Turquesas, y cosas preciadas, porque no las gozassen aquellos estrangeros. Salieron en esquadron, con los niños, y mugeres en medio, para abrir camino por fuerça, y saluarse : mas pocos escaparon de las espadas, y cauallos, y de vn rio q cerca sataua. Murieron en la pelea eiete Españoles y quedaron heridoa ocheta, y muchoa caualloa, porq veaya quanto vale la determinacion en la necessidad. Muchos Indics se boluieron al pneblo, con la gente menuda, y se defendieron hasta que se les puso fuego. Elose tanto aquel rio estado en siete y treynta grados de la Equinocial, que aufria passar encima hombres a cauallo, y canallos con carga. Dura la nieve medio año. Ay en aqıla ribera melones, y algodon blanco, y colorado, de que hazen muy mas anchas mantas, que en otras partes de Indias."

Mota Padilla, xxxii, 6, p. 161: "Esta accion se tuvo en España por mala, y con razon, porque fué una crueldad considerable; y habiendo el maese de campo, García Lopez pasado á España á heredar un mayorazgo, estuvo preso en una fortaleza por este cargo."

that if he would send away the horsemen and make his men keep away. Juan Aleman and another captain would come out of the village and meet him. Everything was done as they required, and then when they approached they said that they had no arms and that he must take his off. Don Garcia Lopez did this in order to give them confidence, on account of his great desire to get them to make peace. When he met them, Juan Aleman approached and embraced him vigorously, while the other two who had come with him drew two mallets1 which they had hidden behind their backs and gave him two such blows over his helmet that they almost knocked him senseless. Two of the soldiers on horseback had been unwilling to go very far off, even when he ordered them, and so they were near by and rode up so quickly that they rescued him from their hands, although they were unable to catch the enemies because the meeting was so near the village that of the great shower of arrows which were shot at them one arrow hit a horse and went through his nose. The horsemen all rode up together and hurriedly carried off their captain, without being able to harm the enemy. while many of our men were dangerously wounded.2 They then withdrew, leaving a number of men to continue the attack. Don Garcia Lopez de Cardenas went on with a part of the force to another village about half a league distant, because almost all the people in this region had collected into these two villages. As they paid no attention to the demands made on them except by shooting arrows from the upper stories with loud yells, and would not hear of peace, he returned to his companions whom he had left to keep up the attack on Tiguex. A large number of those in the village came out and our men rode off slowly, pretending to flee, so that they drew the enemy on to the plain. and then turned on them and caught several of their leaders. collected on the roofs of the village and the captain returned to his camp.

After this affair the general ordered the army to go and surround the village. He set out with his men in good order, one day, with several scaling ladders. When he reached the village, he encamped his force near by, and then began the siege; but as the enemy had had several days to provide themselves with stores, they threw down such quantities of rocks upon our men that many of them were laid out, and they wounded nearly a hundred with arrows, several of whom afterward died on account of the bad treatment by an unskillful surgeon who was with the army. The siege lasted fifty days, during which time several

¹ Wooden warcluba shaped like potato-mashers.

²Mota Padilla, xxxii, 7, p. 161, describes this encounter: "D. García pasó al pueblo mayor á requerir al principal cacique, que se llamaba D. Juan Loman, aunque no estaha bautizado, y se dejó ver por los nuros sin querer bajar de paz, y á instancias de D. García, ofreció salirle á hablar, como dejase el caballo y capada, porque tenia mucho miedo; y en esta conformidad, desmontó D. García del caballo, entrególe con la espada á sua soldados, á quienes bizo retirar, y acercándose á los muros, luego que Juan Loman se afrontó, se abrazó de él, y al punto, entre seis indios que habia dejado apercibidos, lo llevaron en peso y lo entraran on el pueblo si la puerta no ca pequeña, por lo que en ella bizo hincaplé, y pudo resistir hasta que llegaron soldados de á caballo, que le defandieron. Quisieron los indios hacer alguna crueldad con dicho D. García, por lo que intentaron llevarlo vivo, que si los indios calen con macanas ó porras que usaban, le quitan la vida."

assaults were made. The lack of water was what troubled the Indians most. They dug a very deep well inside the village, but were not able to get water, and while they were making it, it fell in and killed 30 persons. Two hundred of the besieged died in the fights. One day when there was a hard fight, they killed Francisco de Obando, a captain who had been army-master all the time that Don Garcia Lopez de Cardenas was away making the discoveries already described, and also Francisco Pobares, a fine gentleman. Our men were unable to prevent them from carrying Francisco de Obando inside the village, which was regretted not a little, because he was a distinguished person, besides being honored on his own account, affable and much beloved, which was noticeable. One day, before the capture was completed, they asked to speak to us, and said that, since they knew we would not harm the women and children, they wished to surreuder their women and sons, because they were using up their water. It was impossible to persuade them to make peace, as they said that the Spaniards would not keep an agreement made with them. So they gave up about a hundred persons, women and boys, who did not want to leave them. Don Lope de Urrea² rode up in front of the town without his helmet and received the boys and girls in his arms, and when all of these had been surrendered, Don Lope begged them to make peace, giving them the strongest promises for their safety. They told him to go away, as they did not wish to trust themselves to people who had no regard for friendship or their own word which they had pledged. As he seemed unwilling to go away, one of them put an arrow in his bow ready to shoot, and threatened to shoot him with it unless he went off, and they warned him to put on his helmet, but he was unwilling to do so, saying that they would not hurt him as long as he stayed there. When the Indian saw that he did not want to go away, he shot and planted his arrow between the fore feet of the horse, and then put another arrow in his bow and repeated that if he did not go away he would really shoot him. Don Lope put on his helmet and slowly rode back to where the horsemen were, without receiving any harm from them. When they saw that he was really in safety, they began to shoot arrows in showers, with loud yells and cries. The general did not want to make an assault that day, in order to see if they could be brought in some way to make peace, which they would not consider.

Fifteen days later they decided to leave the village one night, and did so, taking the women in their midst. They started about the fourth watch, in the very early morning, on the side where the cavalry was.³ The alarm was given by those in the camp of Don Rodrigo

¹But see the Spanish. Ternaux translates it: "Les Indiens parvinrent à s'emparer de (d'Obando) et l'emmenèrent vivant dans leur village, . . . car c'était un homme distingué qui, par sa vertu et son affabilité, s'était fait aimer de tout le monde."

²Ternaux substituted the name of Don Garci Lopez for that of Don Lope throughout this passage.
Compare the Spanish text. Ternaux: "Ils prirent le parti d'abandonner le village pendant la nuit: ils se mirent donc en route: les femmes marchaient au milieu d'eux. Quand ils furent arrivés à un endroit où campait don Rodrigo Maldonado, les sentinelles donnèrent l'alarme."

Maldonado. The enemy attacked them and killed one Spaniard and a horse and wounded others, but they were driven back with great slaughter until they came to the river, where the water flowed swiftly and very cold. They threw themselves into this, and as the men had come quickly from the whole camp to assist the cavalry, there were few who escaped being killed or wounded. Some men from the camp went across the river next day and found many of them who had been overcome by the great cold. They brought these back, cured them, and made servants of them. This ended that siege, and the town was captured, although there were a few who remained in one part of the town and were captured a few days later.¹

Two captains, Don Diego de Guevara and Juan de Saldivar, had captured the other large village after a siege. Having started out very early one morning to make an ambuscade in which to catch some warriors who used to come out every morning to try to frighten our camp, the spies, who had been placed where they could see when they were coming, saw the people come out and proceed toward the coun-

¹ There is much additional information of the siege and capture of Tiguex iu the account given by Mots Padilla, xxxii, 8, p. 161: "Habiéndose puesto el cerco, estuvieron los indios rebeldes á los requerimientos, por lo que se intentó abrir brecha, y rota la argamasa superficial, se advirtió que el centro del muro era de palizada, troncos y mimbres bien hincados en la tierra, por lo que resistisn los golpes que daban con unas malas barras, en cuyo tiempo hacian de las azoteas mucho daño eu los nuestros con las piedras y con la flechas por las troneras; y quoriendo un soldado tapar con lodo una tronera de donde se hacia mucho daño, por un ojo le entraron una flecha, de que cayó muerto: llamábase Francisco Pobares; y á otro que se llamaba Juan Paniagua, muy buen cristiano y persona noble, le dieron otro flechazo en el párpado de un ojo, y publicaba que á la devocion del rosario, que siempre rezaba, dobió la vida; otro soldado, llamado Francisco de Ovando, se entró de bruzas por una portanuels, y apenas hubo asomado la cabeza, cuando le asieron y le tiraron para adentro, quitándole la vida; púsose una escala por donde á todo trance subieron algunos; pero con arte, los indios tenian muchas piezas á cielo descubierto, para que ee no comunicasen; y como á cortas distancias habia torrecillas con muchas saeteras y troneras, hacian mucho daño, de suerte que hirieron mas de sesents, de los que murieron tres: nn fulsno Carbajal, bermano de Hernando Trejo, quien fuó despues teniente de gobernador por Francisco de Ibarra, en Chametla: tambien murió un vizcaino, llamado Alonso de Castañeda, y un fulano Benitez; y esto fué por culpa de ellos, pues ya que habis pocas armas de fuego con que ofender, pudieron baber pegado juego á los muros, pues oran de troncones y palizadas con solo el embarrado de tierra.

[&]quot;9. Viendo el gobernador el poco efecto de su invasion, mandó se tocase á recoger, con ánimo de rendirlos por falta de agua, ya que no por hambre, porque aabla tenían buenas trojes de maiz. Trataron de curar los heridos, aunque se enconarou, y se cicatrizaban; y segun se supo, era la causa el que en unas vasijas de mimbre encerraban los indios vivoras, y con las flechas las tocaban para que mordiesen las puntas y quedasen venenosas; y habiéndose mantenido algun tiempo, cuando se esperaba padeciesen falta de agua, comenzó á nevar, con cuya nieve se socorrieron y mantuvieron dos meses, en los que intentaron los nuestros muchos desatinos: el uno fué formar unos ingenios con unos maderos, que llamaban vaivenes, y son los antiguos arietes con que se batian las fortalezas en tiempo que no se conocia la pólvora; mas no acertaron: despues, por falta de artillería, intentaron hacer unos cañonos de madera bien liados de cordeles á modo de cohetes; mas tampoco sirvió; y no arbitraron el arrimar leña á los muros y prenderles fuego: á mi ver entiendo que la crueldad con que quitaron la vida á los ciento y treinta gandules, los hizo indignos del triunfo; y así, en una noche los eitisdos salieron y se pusieron en fuga, dejando á los nuestros hurlados y sin cosa do provecho que lograsen por despojos de la plaza sitiada y so salieron los indios con su valeroso hecho.

[&]quot;10. Por la parte que salieron estaban de centinelas dos soldados poco apercibidos, de los cuales el uno no pareció, y el otro fué hallado con el eorazon atravesado con una flecha; y traido el cuerpo, le pusieron junto á la lumbrada comun del campo; y cuando volvieron los soldados, que intentaron el alcance de los indios, al desmontar uno de ellos del caballo, le pisó la boca al miserable, y se atribuyó su fatal muerte á baber sido renegador y blasfemo. Lucgo que amaneció, se trató de reconocer el pueblo, y entrando, se halló abastecido pero sin agua, y se reconoció un pozo profundo en la plaza que aquellos indios abrieron en busca de agua, y por no encontrarla, se resolvieron á la fuga, que consiguieron."

try. The soldiers left the ambuscade and went to the village and saw the people fleeing. They pursued and killed large numbers of them. At the same time those in the camp were ordered to go over the town, and they plundered it, making prisoners of all the people who were found in it, amounting to about a hundred women and children. This siege ended the last of March, in the year '42.' Other things had happened in the meantime, which would have been noticed, but that it would have cut the thread. I have omitted them, but will relate them now, so that it will be possible to understand what follows.

Chapter 17, of how messengers reached the army from the valley of Señora and how Captain Melchior Diaz died on the expedition to the Firebrand river.

We have already related how Captain Melchior Diaz crossed the Firebrand river on rafts, in order to continue his discoveries farther in that direction. About the time the siege ended, messengers reached the army from the city of Sau Hieronimo with letters from Diego de Alarcon,² who had remained there in the place of Melchior Diaz. These contained the news that Melchior Diaz had died while he was conducting his search, and that the force had returned without finding any of the things they were after. It all happened in this fashion:

After they had crossed the river they continued their search for the coast, which here turned back toward the south, or between south and east, because that arm of the sea enters the land due north and this river, which brings its waters down from the north, flowing toward the south, enters the head of the gulf. Continuing in the direction they had been going, they came to some sand banks of hot ashes which it was impossible to cross without being drowned as in the sea. The ground they were standing on trembled like a sheet of paper, so that it seemed as if there were lakes underneath them. It seemed wonderful and like something infernal, for the ashes to bubble up here in several places. After they had gone away from this place, on account of the danger they seemed to be in and of the lack of water, one day a greyhound belonging to one of the soldiers chased some sheep which they were taking along for food. When the captain noticed this, he threw his lance at the dog while his horse was running, so that it stuck up in the ground, and not being able to stop his horse he went over the lance so that it nailed him through the thighs and the iron came out behind, rupturing his bladder. After this the soldiers turned back with their captain, having to fight every day with the Indians, who had remained hostile. He lived about twenty days, during which they proceeded with great difficulty on account of the necessity of carrying him.3 They

¹Ternaux translated this, "à la fin de 1542." Professor Haynes corrected the error in a note in Winsor's Narrative and Critical History, vol. ii, p. 491, saying that "it is evident that the siege must have been concluded early in 1541."

²Should be Alcaraz.

Mota Padilla's account of the death of Diaz is translated in the Introduction.

returned in good order without losing a man, until he died, and after that they were relieved of the greatest difficulty. When they reached Señora, Alcaraz dispatched the messengers already referred to, so that the general might know of this and also that some of the soldiers were ill disposed and had caused several mutinies, and that he had sentenced two of them to the gallows, but they had afterward escaped from the prison.

When the general learned this, he sent Don Pedro de Tovar to that city to sift out some of the men. He was accompanied by messengers whom the general sent to Don Antonio de Mendoza the viceroy, with an account of what had occurred and with the good news given by the Turk. When Don Pedro de Tovar arrived there, he found that the natives of that province had killed a soldier with a poisoned arrow, which had made only a very little wound in one hand. Several soldiers went to the place where this happened to see about it, and they were not very well received. Don Pedro de Tovar sent Diego de Alcaraz with a force to seize the chiefs and lords of a village in what they call the Valley of Knaves (de los Vellacos), which is in the hills. After getting there and taking these men prisoners, Diego de Alcaraz decided to let them go in exchange for some thread and cloth and other things which the soldiers needed. Finding themselves free, they renewed the war and attacked them, and as they were strong and had poison, they killed several Spaniards and wounded others so that they died on the way back. They retired toward the town, and if they had not had Indian allies from the country of the Hearts, it would have gone worse with them. They got back to the town, leaving 17 soldiers dead from the poison. They would die in agony from only a small wound. the bodies breaking out with an insupportable pestilential stink. When Don Pedro de Tovar saw the harm done, and as it seemed to them that they could not safely stay in that city, he moved 40 leagues toward Cibola into the valley of Suya, where we will leave them, in order to relate what happened to the general and his army after the siege of Tiguex.

Chapter 18, of how the general managed to leave the country in peace so as to go in search of Quivira, where the Turk said there was the most wealth.

During the siege of Tiguex the general decided to go to Cicuye and take the governor with him, in order to give him his liberty and to promise them that he would give Whiskers his liberty and leave him in the village, as soon as he should start for Quivira. He was received peacefully when he reached Cicuye, and entered the village with several soldiers. They received their governor with much joy and gratitude. After looking over the village and speaking with the natives he returned

¹Compare the Spanish text. Ternaux: "Le général le rétablit dans sa dignité, examina le pays, et retourna au camp."

to his army, leaving Cicuye at peace, in the hope of getting back their captain Whiskers.

After the siege was ended, as we have already related, he sent a captain to Chia, a fine village with many people, which had sent to offer its submission. It was 4 leagues distant to the west of the river. They found it peaceful and gave it four bronze cannon, which were in poor condition, to take care of. Six gentlemen also went to Quirix, a province with seven villages. At the first village, which had about a hundred inhabitants, the natives fled, not daring to wait for our men; but they headed them off by a short cut, riding at full speed, and then they returned to their houses in the village in perfect safety, and then told the other villagers about it and reassured them. In this way the entire region was reassured, little by little, by the time the ice in the river was broken up and it became possible to ford the river and so to continue the journey. The twelve villages of Tiguex, however, were not repopulated at all during the time the army was there, in spite of every promise of security that could possibly be given to them.

And when the river, which for almost four months had been frozen over so that they crossed the ice on horseback, had thawed out, orders were given for the start for Quivira, where the Turk said there was some gold and silver, although not so much as in Arche and the Guaes. There were already some in the army who suspected the Turk, because a Spaniard named Servantes,1 who had charge of him during the siege, solemnly swore that he had seen the Turk talking with the devil in a pitcher of water, and also that while he had him under lock so that no one could speak to him, the Turk had asked him what Christians had been killed by the people at Tiguex. He told him "nobody," and then the Turk answered: "You lie; five Christians are dead, including a And as Cervantes knew that he told the truth, he confessed it so as to find out who had told him about it, and the Turk said he knew it all by himself and that he did not need to have anyone tell him in order to know it. And it was on account of this that he watched him and saw him speaking to the devil in the pitcher, as I have said.

While all this was going on, preparations were being made to start from Tiguex. At this time people came from Cibola to see the general, and he charged them to take good care of the Spaniards who were coming from Señora with Don Pedro de Tovar. He gave them letters to give to Don Pedro, informing him what he ought to do and how he should go to find the army; and that he would find letters under the crosses which the army would put up along the way. The army left Tiguex on the 5th of May² and returned to Cicuye, which, as I have said, is twenty-five marches, which means leagues, from there, taking Whiskers with them. Arrived there, he gave them their captain, who already went about freely with a guard. The village was very glad to see him, and the people were peaceful and offered food. The governor and

Or Cervantes, as Ternaux epells it.

²Coronado says, 11 his letter of October 20, that he started April 23.

Whiskers gave the general a young fellow called Xabe, a native of Quivira, who could give them information about the country. This fellow said that there was gold and silver, but not so much of it as the Turk had said. The Turk, however, continued to declare that it was as he had said. He went as a guide, and thus the army started off from here.

Chapter 19, of how they started in search of Quivira and of what happened on the way.

The army started from Cicuye, leaving the village at peace and, as it seemed, contented, and under obligations to maintain the friendship . because their governor and captain had been restored to them. Proceeding toward the plains, which are all on the other side of the mountains, after four days' journey they came to a river with a large, deep current, which flowed down toward Cicuye, and they named this the Cicuyé river. They had to stop here to make a bridge so as to cross it. It was finished in four days, by much diligence and rapid work, and as soon as it was done the whole army and the animals crossed. After ten days more they came to some settlements of people who lived like Arabs and who are called Querechos in that region. They had seen the cows for two days. These folks live in tents made of the tanned skins of the cows. They travel around near the cows, killing them for food. They did nothing unusual when they saw our army, except to come out of their tents to look at us, after which they came to talk with the advance guard, and asked who we were. The general talked with them, but as they had already talked with the Turk, who was with the advance guard, they agreed with what he had said. That they were very intelligent is evident from the fact that although they conversed by means of signs they made themselves understood so well that there was no need of an interpreter.2 They said that there was a very large river over toward where the sun came from, and that one could go along this river through an inhabited region for ninety days without a break from settlement to settlement. They said that the first of these settlements was called Haxa, and that the river was more than a league wide and that there were many canoes on it. These folks started off from here next day with a lot of dogs which dragged their possessions. For two days, during which the army marched in the same direction as that in which they had come from the settlementsthat is, between north and east, but more toward the north3—they saw

¹The Rio Pecos. The bridge, however, was doubtless built across the upper waters of the Cauadian.

²There is an elaborate account of the sign language of the Indians, by Garrick Mallery, in the first annual report of the Burean of Ethnology, 1879-80.

³Mota Padilla, xxxiii, 3, p. 165, says: "Hasta alli caminaron los nuestros, guiados por el Turco para el Oriente, con mucha inclinacion al Norte, y desde entónces los guió vía recta al Oriente; y habiendo andado tres jornadas, hubo de bacer alto el gobernador para conferir sobre si seria acertado dejarse llevar de aquel indio, habiendo mudado de rumbo, en cuyo intermedio un soldado, ó por travesura, ó por hacer carne, se apartó, y aunque lo esperaron, no se supo mas de él; y á dos jornadas que anduvierou, guiados todavía del indio, pasaron una barranca profunda, que fué la primera quiebra que vieron de la tierra desde Tigüse." Compare the route of the expedition in the Introduction, and also in the translation of Jaramillo.

other roaming Querechos and such great numbers of cows that it already seemed something incredible. These people gave a great deal of information about settlements, all toward the east from where we were. Here Don Garcia broke his arm and a Spaniard got lost who went off hunting so far that he was unable to return to the camp, because the country is very level. The Turk said it was one or two days to Haya (Haxa). The general sent Captain Diego Lopez with ten companions lightly equipped and a guide to go at full speed toward the sunrise for two days and discover Haxa, and then return to meet the army, which set out in the same direction next day. They came across so many animals that those who were on the advance guard killed a large number of bulls. As these fled they trampled one another in their haste until they came to a ravine. So many of the animals fell into this that they filled it up, and the rest went across on top of them. The men who were chasing them on horseback fell in among the animals without noticing where they were going. Three of the horses that fell in among the cows, all saddled and bridled, were lost sight of completely.

As it seemed to the general that Diego Lopez ought to be on his way back, he sent six of his companions to follow up the banks of the little river, and as many more down the banks, to look for traces of the horses at the trails to and from the river. It was impossible to find tracks in this country, because the grass straightened up again as soon as it was trodden down. They were found by some Indians from the army who had gone to look for fruit. These got track of them a good league off, and soon came up with them. They followed the river down to the camp, and told the general that in the 20 leagues they had been over they had seen nothing but cows and the sky. There was another native of Quivira with the army, a painted Indian named Ysopete. This Indian had always declared that the Turk was lying, and on account of this the army paid no attention to him, and even now, although he said that the Querechos had consulted with him, Ysopete was not believed.

The general sent Don Rodrigo Maldonado, with his company, forward from here. He traveled four days and reached a large ravine like those of Colima,² in the bottom of which he found a large settlement of people. Cabeza de Vaca and Dorantes had passed through this place, so that they presented Don Rodrigo with a pile of tanned skins and other things, and a tent as big as a house, which he directed them to keep until the army came up. He sent some of his companions to guide the army to that place, so that they should not get lost, although he had been making piles of stones and cow dung for the army to follow. This was the way in which the army was guided by the advance guard.

^{&#}x27;Compare the Spanish. Ternaux: "Mais cette fois on n'avait pas voulu le croire; les Querechos ayant rapporté la même chose que le Turc."

Ternaux read this Coloma. The reference is clearly to the district of Colima in western Mexico, where one of the earliest Spanish settlements was made.

When the general came up with the army and saw the great quantity of skins, he thought he would divide them among the men, and placed guards so that they could look at them. But when the men arrived and saw that the general was sending some of his companions with orders for the guards to give them some of the skins, and that these were going to select the best, they were angry because they were not going to be divided evenly, and made a rush, and in less than a quarter of an hour nothing was left but the empty ground.

The natives who happened to see this also took a hand in it. The women and some others were left crying, because they thought that the strangers were not going to take anything, but would bless them as Cabeza de Vaca and Dorantes had done when they passed through here. They found an Indian girl here who was as white as a Castilian lady, except that she had her chin painted like a Moorish woman. In general they all paint themselves in this way here, and they decorate their eyes.

Chapter 20, of how great stones fell in the camp, and how they discovered unother ravine, where the army was divided into two parts.

While the army was resting in this ravine, as we have related, a tempest came up one afternoon with a very high wind and hail, and in a very short space of time a great quantity of hailstones, as big as bowls, or bigger, fell as thick as raindrops, so that in places they covered the ground two or three spans or more deep. And one hit the horseor I should say, there was not a horse that did not break away, except two or three which the negroes protected by holding large sea nets over them, with the helmets and shields which all the rest wore;1 and some of them dashed up on to the sides of the ravine so that they got them down with great difficulty. If this had struck them while they were upon the plain, the army would have been in great danger of being left without its horses, as there were many which they were not able to cover.2 The hail broke many tents, and battered many helmets, and wounded many of the horses, and broke all the crockery of the army, and the gourds, which was no small loss, because they do not have any crockery in this region. They do not make gourds. nor sow corn, nor eat bread, but instead raw meat—or only half cooked and fruit.

¹The Spanish text is very confused. Ternaux says: "Les chevaux rempirent leurs liens et e'échappèrent tous à l'exception de deux ou trois qui furent retenus par des nègres qui avaient pris des casques et des beucliers peur se mettre à l'ahri. Le vent en enleva d'autres et les colla contre les parois du ravin."

From here the general sent out to explore the country, and they found another settlement four days from there² . . . The country was well inhabited, and they had plenty of kidney beans and prunes like those of Castile, and tall vineyards. These village settlements extended for three days. This was called Cona. Some Teyas,3 as these people are called, went with the army from here and traveled as far as the end of the other settlements with their packs of dogs and women and children, and then they gave them guides to proceed to a large ravine where the army was. They did not let these guides speak with the Turk, and did not receive the same statements from these as they had from the others. These said that Quivira was toward the north, and that we would not find any good road thither. After this they began to believe Ysopete. The ravine which the army had now reached was a league wide from one side to the other, with a little bit of a river at the bottom, and there were many groves of mulberry trees near it, and rosebushes with the same sort of fruit that they have in France. They made verjuice from the unripe grapes at this ravine, although there were ripe ones.4 There were walnuts and the same kind of fowls as in New Spain, and large quantities of prunes like those of Castile. During this journey a Teya was seen to shoot a bull right through both shoulders with an arrow, which would be a good shot for a musket. These people are very intelligent; the women are well made and modest. They cover their whole body. They wear shoes and buskins made of tanned skin. The women wear cloaks over their small under petticoats, with sleeves gathered up at the shoulders, all of skin, and some wore something like little sanbenitos with a fringe, which reached half-way down the thigh over the petticoat.

The army rested several days in this ravine and explored the country. Up to this point they had made thirty-seven days' marches, traveling

¹Herrera, Hietoria General, dec. vi, lib. ix, cap. xi, xii, vol. iii, p. 206, ed. 1728: "La relacion que este Indio hacia, de la manera con que se governaban en vna Provincia mas adelante, llamada Harae, i juzgandose, que era imposible quo alli dexase de haver algunoe Christianos perdidos del Armada de Panfilo de Narvaez, Francisco Vazquez acordo de escrivir vna Carta, i la embio con el Indio fiel de aquellos dos, porque el que havia de quedar, siempre le llevaron de Retaguarda, porque el bueno no le viese. . . . Embiada la Carta, dando cuenta de la jornada que hacia el Exercito, i adonde havia llegado, pidiendo aviso, i relacion de aquella Tierra, i llamando aquellos Christianos, si por caso los huviese, ò que avisacen de lo que havian menester para salir de cautiverio."

²A manera de alixares. The margin reads Alexeres, which I can not find in the atlases. The word means threshing floor, whence Ternaux: "autree cabanes semblables à des bruyères (alixares)."

³Bandelier euggests that the uame may have originated in the Indian exclamation, Texia! Texia!—friends! friends!—with which they first greeted the Spaniards.

⁴Ternaux: "il y avait des vignes, des mûriers et des rosiers (rosales), dont le fruit que l'on trouve en France, sert en guise de verjus; il y en avait de mûr."

⁵Captain John Stevens's New Dictionary says the earbenito was "the badge put upon converted Jews brought out by the Inquisition, being in the nature of a scapula or a broad piece of cloth hanging before and behind, with a large Saint Andrewe cross on it, red and yellow. The name corrupted from Saco Benito, answerable to the sackcloth worn by penitents in the primitive church." Robert Tomson, in his Voyage into Nova Hispania, 1555, in Hakluyt, iii, 536, describes his imprisonment by the Holy Office in the city of Mexico: "We were brought into the Church, enery one with a S. Benito vpon his backe, which is a halfe a yard of yellow cloth, with a hole to put in a mans head in the middest, and cast ouer a mans head: both flaps hang one before, and another behinde, and in the middest of enery flap, a S. Andrewes crosse, made of red cloth, cowed on vpon the same, and that is called S. Benito."

6 or 7 leagues a day. It had been the duty of one man to measure and count his steps. They found that it was 250 leagues to the settlements. When the general Francisco Vazquez realized this, and saw that they had been deceived by the Turk heretofore, and as the provisions were giving out and there was no country around here where they could procure more, he called the captains and ensigns together to decide on what they thought ought to be done. They all agreed that the general should go in search of Quivira with thirty horsemen and half a dozen foot-soldiers, and that Don Tristan de Arellano should go back to Tiguex with all the army. When the men in the army learned of this decision, they begged their general not to leave them to conduct the further search, but declared that they all wanted to die with him and did not want to go back. This did not do any good, although the general agreed to send messengers to them within eight days saying whether it was best for them to follow him or not, and with this he set off with the guides he had and with Ysopete. The Turk was taken along in chains.

Chapter 21, of how the army returned to Tiguex and the general reached Quivira.

The general started from the ravine with the guides that the Teyas had given him. He appointed the alderman Diego Lopez his army-master, and took with him the men who seemed to him to be most efficient, and the best horses. The army still had some hope that the general would send for them, and sent two horsemen, lightly equipped and riding post, to repeat their petition.

The general arrived—I mean, the guides ran away during the first few days and Diego Lopez had to return to the army for guides, bringing orders for the army to return to Tiguex to find food and wait there for the general. The Teyas, as before, willingly furnished him with new guides. The army waited for its messengers and spent a fortnight here, preparing jerked beef to take with them. It was estimated that during this fortuight they killed 500 bulls. The number of these that were there without any cows was something incredible. Many fellows were lost at this time who went out hunting and did not get back to the army for two or three days, wandering about the country as if they were crazy, in one direction or another, not knowing how to get back where they started from, although this ravine extended in either direction so that they could find it.2 Every night they took account of who was missing, fired guns and blew trumpets and beat drums and built great fires, but yet some of them went off so far and wandered about so much that all this did not give them any help, although it helped others. The only way was to go back where they had killed an animal and start from there in one direction and another until

²Compare the Spanish text.

¹The Tiguex country is often referred to as the region where the settlements were. Ternaux eays "depuis Tiguex jusqu'au dernier village."

they struck the ravine or fell in with somebody who could put them on the right road. It is worth noting that the country there is so level that at midday, after one has wandered about in one direction and another in pursuit of game, the only thing to do is to stay near the game quietly until sunset, so as to see where it goes down, and even then they have to be men who are practiced to do it. Those who are not, had to trust themselves to others.

The general followed his guides until he reached Quivira, which took forty-eight days' marching, on account of the great detour they had made toward Florida. He was received peacefully on account of the guides whom he had. They asked the Turk why he had lied and had guided them so far out of their way. He said that his country was in that direction and that, besides this, the people at Cicuye had asked him to lead them off on to the plains and lose them, so that the horses would die when their provisions gave out, and they would be so weak if they ever returned that they could be killed without any trouble, and thus they could take revenge for what had been done to them. This was the reason why he had led them astray, supposing that they did not know how to hunt or to live without corn, while as for the gold, he did not know where there was any of it. He said this like one who had given up hope and who found that he was being persecuted, since they had begun to believe Ysopete, who had guided them better than he had, and fearing lest those who were there might give some advice by which some harm would come to him. They garroted him, which pleased Ysopete very much, because he had always said that Ysopete was a rascal and that he did not know what he was talking about and had always hindered his talking with anybody. Neither gold nor silver nor any trace of either was found among these people. Their lord wore a copper plate on his neck and prized it highly.

The messengers whom the army had sent to the general returned, as I said, and then, as they brought no news except what the alderman had delivered, the army left the ravine and returned to the Teyas, where they took guides who led them back by a more direct road. They readily furnished these, because these people are always roaming over this country in pursuit of the animals and so know it thoroughly. They keep their road in this way: In the morning they notice where the sun rises and observe the direction they are going to take, and then shoot an arrow in this direction. Before reaching this they shoot another over it, and in this way they go all day toward the water where they are to end the day. In this way they covered in 25 days

l'Herrera, Hietoria General, dec. vi, lıb. ix, cap. xii, vol. iii, p. 206 (ed. 1728): "Los treinta Caballos fueron en busca de la Tierra poblada, i hallaron buenos Pueblos, fundados junto à Buenos Arroios, que van à dàr al Rio Grande, que pasaron. Anduvieron cinco, ò seie dias por estos Pueblos, llegaron à lo vitimo de Quivira, que decian los Indios ser mncho, i hallaron vn Rio de mas Agua, i poblacion que los otros; i preguntando que ei adelante bavia otra cosa, dixeron, que de Quivira no havia sino Harae, i que era de la misma manera en Poblaciones, i tamaño. . . Embiose à llamar al Señor, el qual era vn Hombre grande, y de grandes miembros, de buena proporcion, llevò docientos "Embres desnudos, i mal cubiertas sue carnes, llevaban Arcos, i Flechas, i Plu.":s en las cabe "as." Compare Jaramillo's statement and Coronado's letter, se discussed in the introduction.

what had taken them 37 days going, besides stopping to hunt cows on the way. They found many salt lakes on this road, and there was a great quantity of salt. There were thick pieces of it on top of the water bigger than tables, as thick as four or five fingers. Two or three spans down under water there was salt which tasted better than that in the floating pieces, because this was rather bitter. It was crystalline. All over these plains there were large numbers of animals like squirrels and a great number of their holes. On its return the army reached the Cicuye river more than 30 leagues below there—I mean below the bridge they had made when they crossed it, and they followed it up to that place. In general, its banks are covered with a sort of rose bushes, the fruit of which tastes like muscatel grapes.1 They grow on little twigs about as high up as a man. It has the parsley leaf. There were unripe grapes and currants (?)2 and wild marjoram. The guides said this river joined that of Tiguex more than 20 days from here. and that its course turned toward the east. It is believed that it flows into the mighty river of the Holy Spirit (Espiritu Santo), which the men with Don Hernando de Soto discovered in Florida. A painted Indian woman ran away from Juan de Saldibar and hid in the ravines about this time, because she recognized the country of Tiguex where she had been a slave. She fell into the hands of some Spaniards who had entered the country from Florida to explore it in this direction. After I got back to New Spain I heard them say that the Indian told them that she had run away from other men like them nine days, and that she gave the names of some captains; from which we ought to believe that we were not far from the region they discovered, although they said they were more than 200 leagues inland. I believe the land at that point is more than 600 leagues across from sea to sea.

As I said, the army followed the river up as far as Cicuye, which it found ready for war and unwilling to make any advances toward peace or to give any food to the army. From there they weut on to Tiguex where several villages had been reinhabited, but the people were afraid and left them again.

Chapter 22, of how the general returned from Quivira and of other expeditions toward the North.

After Don Tristan de Arellano reached Tiguex, about the middle of July, in the year '42,3 he had provisions collected for the coming winter. Captain Francisco de Barrionuevo was sent up the river toward the north with several men. He saw two provinces, one of which was called Hemes and had seven villages, and the other Yuqueyunque. The inhabitants of Hemes came out peaceably and furnished provisions. At Yuqueyunque the whole nation left two very fine villages which

¹Ternaux: "les rives, qui sont couvertes d'une plante dont le fruit ressemble au raisin muscat."

² Compare the Spanish text; Ternaux omits this sentence.

²Castañeda's date is, as usual, a year later thau the actual one.

⁴Yuge-ulng ge, as Bandelier spells it, is the aboriginal name of a former Tewa village, the site of which is occupied by the hamlet of Chamita, opposite San Juan. The others are near by.

they had on either side of the river entirely vacant, and went into the mountains, where they had four very strong villages in a rough country, where it was impossible for horses to go. In the two villages there was a great deal of food and some very beautiful glazed earthenware with many figures and different shapes. Here they also found many bowls full of a carefully selected shining metal with which they glazed the carthenware.* This shows that mines of silver would be found in that country if they should hunt for them.

There was a large and powerful river, I mean village, which was called Braba, 20 leagues farther up the river, which our men called Valladolid.¹ The river flowed through the middle of it. The natives crossed it by wooden bridges, made of very long, large, squared pines. At this village they saw the largest and finest hot rooms or estufas that there were in the entire country, for they had a dozen pillars, each one of which was twice as large around as one could reach and twice as tall as a man. Hernando de Alvarado visited this village when he discovered Cicuye. The country is very high and very cold. The river is deep and very swift, without any ford. Captain Barrionuevo returned from here, leaving the province at peace.

Another captain went down the river in search of the settlements which the people at Tutahaco had said were several days distant from there. This captain went down 80 leagues and found four large villages which he left at peace. He proceeded until he found that the river sank into the earth, like the Guadiana in Estremadura.2 He did not go on to where the Indians said that it came out much larger, because his commission did not extend for more than 80 leagues march. After this captain got back, as the time had arrived which the captain had set for his return from Quivira, and as he had not come back, Don Tristan selected 40 companions and, leaving the army to Francisco de Barrionuevo, he started with them in search of the general. When he reached Cicuye the people came out of the village to fight, which detained him there four days, while he punished them, which he did by firing some volleys into the village. These killed several men, so that they did not come out against the army, since two of their principal men had been killed on the first day. Just then word was brought that the general was coming, and so Don Tristan had to stay there on this account also, to keep the road open.3 Everybody welcomed the general on his arrival, with great joy. The Indian Xabe, who was the young fellow who had been given to the general at Cicuye when he started off in search of Quivira. was with Don Tristan de Arellano and when he learned that the gen-

¹Taos, or Te-uat-ha. See Bandelier's Final Report, vol. i, p. 123, for the identification of these places.

^{&#}x27;This rendering, doubtlees correct, is due to Ternaux. The Guadiana, however, reappears ahove ground some time before it begins to mark the boundary of the Spanish province of Estremadura. The Castañeda family had its seat in quite the other end of the peninsula.

³ Mota Padilla, xxxiii, 4., p. 165: "Al cabo de dos meses, poco mas ó ménos, volvió con su gente el general á Tigües, y dieron razon que habiendo caminado mas de cien leguas. Quivira se halló ser nn pueblo de hasta cien casas."

eral was coming he acted as if he was greatly pleased, and said, "Now when the general comes, you will see that there is gold and silver in Quivira, although not so much as the Turk said." When the general arrived, and Xabe saw that they had not found anything, he was sad and silent, and kept declaring that there was some. He made many believe that it was so, because the general had not dared to enter into the country on account of its being thickly settled and his force not very strong, and that he had returned to lead his army there after the rains, because it had begun to rain there already, as it was early in August when he left. It took him forty days to return, traveling lightly equipped. The Turk had said when they left Tiguex that they ought not to load the horses with too much provisions, which would tire them so that they could not afterward carry the gold and silver, from which it is very evident that he was deceiving them.

The general reached Cicuye with his force and at once set off for Tiguex, leaving the village more quiet, for they had met him peaceably and had talked with him. When he reached Tiguex, he made his plans to pass the winter there, so as to return with the whole army, because it was said that he brought information regarding large settlements and very large rivers, and that the country was very much like that of Spain in the fruits and vegetation and seasons. They were not ready to believe that there was no gold there, but instead had suspicions that there was some farther back in the country, because, although this was denied, they knew what the thing was and had a name for it among themselves—acochis. With this we end this first part, and now we will give an account of the provinces.

SECOND PART, WHICH TREATS OF THE HIGH VILLAGES AND PROVINCES AND OF THEIR HABITS AND CUSTOMS, AS COLLECTED BY PEDRO DE CASTAÑEDA, NATIVE OF THE CITY OF NAJARA.

Laus Deo.

It does not seem to me that the reader will be satisfied with having seen and understood what I have already related about the expedition, although that has made it easy to see the difference between the report which told about vast treasures, and the places where nothing like this was either found or known. It is to be noted that in place of settlements great deserts were found, and instead of populous cities villages of 200 inhabitants and only 800 or 1,000 people in the largest. I do not know whether this will furnish grounds for pondering and considering the uncertainty of this life. To please these, I wish to give a detailed account of all the inhabited region seen and discovered by this expedition, and some of their ceremonies and habits, in accordance with what we came to know about them, and the limits within which each province falls, so that hereafter it may be possible to understand in what direction Florida lies and in what direction Greater India; and

LA HISTORIA GENERAL



y enojan i finalmente es animal feo y fiero de rofiro, y enerpo. Huyé de los los cauallos por su mala catadura, o por nunca los auer visto. No tienen
sus dueños otra riqueza, ni hazienda, dellos comen, beuen, visten, calçan, y hazen muchas cosas
de los cueros, casas, calçado, vestido y sogas idelos
huessos, punçones idelos neruios, y pelos, hiloide
los cuernos, buches, y bexigas, vasos idelas bonigas, lumbre: y delas terneras, odres, en que traen
y tienen agua: hazen en sin tantas cosas dellos
quantas han inenester, o quantas las bastan para
sin binienda. Ay tambien otros animales, tan gran
des como cauallos, que por tener cuernos, y lana
sina, los llaman carneros, y dizen, que cada cuerno pesa dos arrouas. Ay tambien grandes perros;
que

this land of New Spain is part of the mainland with Peru, and with Greater India or China as well, there not being any strait between to separate them. On the other hand, the country is so wide that there is room for these vast deserts which lie between the two seas, for the coast of the North sea beyond Florida stretches toward the Bacallaos¹ and then turns toward Norway, while that of the South sea turns toward the west, making another bend down toward the south almost like a bow and stretches away toward India, leaving room for the lands that border on the mountains on both sides to stretch out in such a way as to have between them these great plains which are full of cattle and many other animals of different sorts, since they are not inhabited, as I will relate farther on. There is every sort of game and fowl there, but no snakes, for they are free 2 from these. I will leave the account of the return of the army to New Spain until I have shown what slight occasion there was for this. We will begin our account with the city of Culiacan, and point out the differences between the one country and the other, on account of which one ought to be settled by Spaniards and the other not. It should be the reverse, however, with Christians, since there are intelligent men in one, and in the other wild animals and worse than beasts.

Chapter 1, of the province of Culiacan and of its habits and customs.

Culiacan is the last place in the New Kingdom of Galicia, and was the first settlement made by Nuño de Guzman when he conquered this kingdom. It is 210 leagues west of Mexico. In this province there are three chief languages, besides other related dialects. The first is that of the Tahus, who are the best and most intelligent race. They are now the most settled and have received the most light from the faith. They worship idols and make presents to the devil of their goods and riches, consisting of cloth and turquoises. They do not eat human flesh nor sacrifice it. They are accustomed to keep very large snakes, which they venerate. Among them there are men dressed like women who marry other men and serve as their wives. At a great festival they consecrate the women who wish to live unmarried, with much singing and dancing,3 at which all the chiefs of the locality gather and dance naked, and after all have danced with her they put her in a hut that has been decorated for this event and the chiefs adorn her with clothes and bracelets of fine turquoises, and then the chiefs go in one by one to lie with her, and all the others who wish, follow them. From this time on these women can not refuse anyone who pays them a certain amount agreed on for this. Even if they take husbands, this does not exempt them from obliging anyone who pays them. The greatest festivals are on market days. The custom is for the husbands to buy the women

¹The Newfoundland region.

Ternaux's rendering. Compare the Spanish text.

Compare the Spanish. Several words in the manuscript are not very clear. Ternaux omits them,

¹⁴ ETH-33

whom they marry, of their fathers and relatives at a high price, and then to take them to a chief, who is considered to be a priest, to deflower them and see if she is a virgin; and if she is not, they have to return the whole price, and he can keep her for his wife or not, or let her be consecrated, as he chooses. At these times they all get drunk.

The second language is that of the Pacaxes, the people who live in the country between the plains and the mountains. These people are more barbarous. Some of them who live near the mountains eat human flesh. They are great sodomites, and have many wives, even when these are sisters. They worship painted and sculptured stones, and are much given to witchcraft and sorcery.

The third language is that of the Acaxes, who are in possession of a large part of the hilly country and all of the mountains. They go hunting for men just as they hunt animals. They all eat human flesh, and he who has the most human bones and skulls hung up around his house is most feared and respected. They live in settlements and in very rough country, avoiding the plains. In passing from one settlement to another, there is always a ravine in the way which they can not cross, although they can talk together across it.² At the slightest call 500 men collect, and on any pretext kill and eat one another. Thus it has been very hard to subdue these people, on account of the roughness of the country, which is very great.

Many rich silver mines have been found in this country. They do not run deep, but soon give out. The gulf of the sea begins on the coast of this province, entering the land 250 leagues toward the north and ending at the mouth of the Firebrand (Tizon) river. This country forms its eastern limit, and California the western. From what I have been told by men who had navigated it, it is 30 leagues across from point to point, because they lose sight of this country when they see the other. They say the gulf is over 150 leagues broad (or deep), from shore to shore. The coast makes a turn toward the south at the Firebrand river, bending down to California, which turns toward the west, forming that peninsula which was formerly held to be an island, because it was a low sandy country. It is inhabited by brutish, bestial, naked people who eat their own offal. The men and women couple like animals, the female openly getting down on all fours.

Chapter 2, of the province of Petlatlan and all the inhabited country as far as Chichilticalli.

Petlatlan is a settlement of houses covered with a sort of mats made of plants.³ These are collected into villages, extending along a river from the mountains to the sea. The people are of the same race and

Omitted by Ternaux, who (p. 151) calls these the Pacasas.

²Compare the Spanish text. Tornaux (p. 152) rendere: "Ila ont soin de bâtir leura villages de manière à ce qu'ila soient aéparés les una des autres par des ravins impossibles à franchir," which is perhape the meaning of the Spanish.

³Ternaux, p. 156: "couvertee en nattee de glaïeul." The Spanish manuacript is very obscure.

habits as the Culuacanian Tahues. There is much sodomy among them. In the mountain district there is a large population and more settlements. These people have a somewhat different language from the Tahues, although they understand each other. It is called Petlatlan because the houses are made of petates or palm-leaf mats. Houses of this sort are found for more than 240 leagues in this region, to the beginning of the Cibola wilderness. The nature of the country changes here very greatly, because from this point on there are no trees except the pine,2 nor are there any fruits except a few tunas,3 mesquites,4 and pitahayas.5

Petlatlan is 20 leagues from Culiacan, and it is 130 leagues from here to the valley of Señora. There are many rivers between the two, with settlements of the same sort of people-for example, Sinoloa, Boyomo, Teocomo, Yaquimi, and other smaller ones. There is also the Corazones or Hearts, which is in our possession, down the valley of Señora.6

Señora is a river and valley thickly settled by able-bodied people. The women wear petticoats of tanned deerskin, and little san benitos reaching half way down the body.7 The chiefs of the villages go up on some little heights they have made for this purpose, like public criers, and there make proclamations for the space of an hour, regulating those things they have to attend to. They have some little huts for shrines, all over the outside of which they stick many arrows, like a hedgehog. They do this when they are eager for war. All about this province toward the mountains there is a large population in separate little provinces containing ten or twelve villages. Seven or eight of them, of which I know the names, are Comupatrico, Mochilagua, Arispa, and the Little Valley.8 There are others which we did not see. It is 40 leagues from Señora to the valley of Suya. The town of Saint

Jerome (San Hieronimo) was established in this valley, where there was

An account of these people is given in the Trivmphos, lib. 1, cap. ii, p. 6, Andree Perez de Ribas, S. J. "Estas [casas] hazian, vnas de varae de monte hincadas en tierra, entretexidas, y atadas con vejucos, que son vnas ramas como de carcaparrilla, muy fuertes, y que duran mncho tispo. Las parsdes que haziá con essa barazon las afortauan con vna torta de barro, para que no las penetraese el Sol, ni los vientos, cubriendo la casa con madsra, y encima tierra, ó barro, con que hazian açotea, y con esso se contentauan. Otros hazian sus casas de petates q es genero de esteras taxidas de caña taxada." Bandelier found the Opata Indians living in houses made with "a slight foundation of cobblestones which supported a framework of posts standing in a thin wall of rough stones and mud, while a slanting roof of yucca or palm leaves covered the whole."-Final Report, pt. i, p. 58.

²The meaning of this sentence in the Spanish is not wholly clear. Ternaux, p. 156: "Cette maniers de bâtir . . . change dane cet endroit probablement, parce qu'il n'y a plue d'arbree sans épinee."

³ The Opuntia tuna or prickly pear.

⁴ Prosopis juliflora.

⁵ Cereus thurberii.

⁷ Oviedo, Historia, vol. iii, p. 610 (ed. 1853): "Toda seta gente, dende las primeras casas del mahiz, andan los hombres muy deshonestos, sin se cobrir cosa alguna de sus personas; é las mugeres muy honestas, con unas sayas de cueros de venados hasta los piés, é con falda que detrás les arrastra alguna cosa, é abiertas por delante hasta el suelo y enlaçadas con unas correas. É traen debaxo, por donde setán abiertas, una mantilla de algodon é otra ençima, é unas gorgueras de algodon, que les cubren todos los

³ Ternaux, pp. 157-158: "une multitude de tribus à part, réunis en petites nations de sept ou huit, dix ou douze villagse, ce cont: Upatrico, Mochila, Guagarispa, El Vallecillo, et d'autree qui son près des montagues."

a rebellion later, and part of the people who had settled there were killed, as will be seen in the third part. There are many villages in the neighborhood of this valley. The people are the same as those in Señora and have the same dress and language, habits, and customs, like all the rest as far as the desert of Chichilticalli. The women paint their chins and eyes like the Moorish women of Barbary. They are great sodomites. They drink wine made of the pitahaya, which is the fruit of a great The wine makes them thistle which opens like the pomegranate. stupid. They make a great quantity of preserves from the tuna; they preserve it in a large amount of its sap without other honey. They make bread of the mesquite, like cheese, which keeps good for a whole year. There are native melons in this country so large that a person can carry only one of them. They cut these into slices and dry them in the sun. They are good to eat, and taste like figs, and are better than dried meat; they are very good and sweet, keeping for a whole vear when prepared in this way.2

In this country there were also tame eagles, which the chiefs esteemed to be something fine.³ No fowls of any sort were seen in any of these villages except in this valley of Suya, where fowls like those of Castile were found. Nobody could find out how they came to be so far inland, the people being all at war with one another. Between Suya and Chichilticalli there are many sheep and mountain goats with very large bodies and horns. Some Spaniards declare that they have seen flocks of more than a hundred together, which ran so fast that they disappeared very quickly.

At Chichilticalli the country changes its character again and the spiky vegetation ceases. The reason is that the gulf reaches as far up as this place, and the mountain chain changes its direction at the same time that the coast does. Here they had to cross and pass through the mountains in order to get into the level country.

Chapter 3, of Chichilticalli and the desert, of Cibola, its customs and habits, and of other things.

Chichilticalli is so called because the friars found a house at this place which was formerly inhabited by people who separated from Cibola. It was made of colored or reddish earth. The house was large and appeared to have been a fortress. It must have been destroyed by the people of the district, who are the most barbarous people that have yet been seen. They live in separate cabins and not in settlements. They live by hunt-

¹ Bandelier, Final Report, pt. i, p. 111, quotee from the Relacionee of Zárate-Salmeron, of some Arizona Indiane: "Tambien tienen para eu euetento Mescali que es conserva de raiz de maguey." The strong liquor is made from the root of the Mexican or American agave.

²These were doubtlese cantaloupes. The southwestern Indians still slice and dry them in a manner similar to that here described.

³The Pueblo Indiaus, particularly the Zuüi and Hopi, keep eagles for their feathers, which are highly prized because of their reputed sacred character.

⁴ Chichiltic-calli, a red object or house, according to Molina's Vocabulario Mexicano, 1555. Bandelier, Historical Introduction, p. 11, gives references to the ancient and modern descriptions. The location is discussed on page 387 of the present memoir.

LES SINGVLARITEZ

Torcau diuerses especes de bestes monstrueuses: entre lesquelsauuage. les lon peut Voir vne espece de grands taureaux, por-



tans cornes longues seulement d'In pie, o sur le dos Ine tumueur ou eminence, come In chameau: le poil long par tout le corps, duquel la couleur s'approche fort de celle d'Ine mule fauue, o encores l'est plus celus qui est dessoubs le mento. Lon en amena Ine sois deux tous Viss en Espagne, de l'In desquels j'ay Veu la peau o non autre chose, o n'y peurent Viure long temps. Cest animal ainsi que lon dit, est perpetuel ennemy du cheual, o ne le peut endurer pres de luy. De la Floride tirant au promontoire de Baxe, se trouue quelque petite rissere, ou les esclaues Vont pescher huttres, qui portent perles. Or depuis que sommes Venus tissque là, que de toucher la collection des huitres, ne Veux oublier par quel moyen les parles en sont tirées, tant aux

Cap de Baxe.

Huittes portans perles.

ing. The rest of the country is all wilderness, covered with pine forests. There are great quantities of the pine nuts. The pines are two or three times as high as a man before they send out branches. There is a sort of oak with sweet acorns, of which they make cakes like sugar plums with dried coriander seeds. It is very sweet, like sugar. Watercress grows in many springs, and there are rosebushes, and pennyroyal, and wild marjoram.

There are barbels and picones, like those of Spain, in the rivers of this wilderness. Gray lions and leopards were seen. The country rises continually from the beginning of the wilderness until Cibola is reached, which is a leagues, going north. From Culiacan to the edge of the wilderness the route had kept the north on the left hand.

Cibola³ is seven villages. The largest is called Maçaque.⁴ The houses are ordinarily three or four stories high, but in Maçaque there are houses with four and seven stories. These people are very intelligent. They cover their privy parts and all the immodest parts with cloths made like a sort of table napkin, with fringed edges and a tassel at each corner, which they tie over the hips. They wear long robes of feathers and of the skins of hares, and cotton blankets.⁵ The women wear blankets, which they tie or knot over the left shoulder, leaving the right arm out. These serve to cover the body. They wear a neat well-shaped outer garment of skin. They gather their hair over the two ears, making a frame which looks like an old-fashioned headdress.⁶

¹ Ternaux (p. 162) succeeded no hetter than I have in the attempt to identify this fish.

²Ternaux, p. 162: "A l'entrée du paye inhabité ou rencontre une sepèce de lion de conleur fauve." Compare the Spanish text. These were evidently the monntain lion and the wild cat.

³Alhert S. Gatschet, in his Zwölf Sprachen, p. 106, eays that this word is now to be found only in the dialect of the pueblo of Ielsta, under the form eibúlodá, buffalo.

⁴Matsaki, the ruins of which are at the northwestern base of Thunder mountain. See Bandelier's Final Report, pt. i, p. 133, and Hodge, First Discovered City of Cibola.

⁵The mantles of rabbit hair are still worn at Moki, but those of turkey plumes are out of use altogether. See Bandelier's Final Report, pt. i, pp. 37 and 158. They used also the fiber of the yucca and agave for making clothes.

⁶J.G. Owens, Hopi Natal Ceremonies, in Journal of American Archæology and Ethnology, vol. ii, p. 165 n., says: "The dress of the Hopi [Moki, or Tusayan] women consists of a black blanket about 3½ feet square, folded around the body from the left side. It passes under the left arm and over the right shoulder, being sewed together on the right side, except a hole ahout 3 inches long near the upper end through which the arm is thrust. This is belted in at the waist by a sest about 3 inches wide. Sometimes, though not frequently, a shirt is worn under this garment, and a piece of muslin, tied together by two adjacent corners, is usually near by, to be thrown over the shoulders. Most of the women have moccasine, which they put on at certain times."

Gomara, cexili, describes the natives of Sibola: "Hazen con todo esso vnas mantillas de pieles de conejos, y liebres, y de venados, que algodon muy poco alcançan: calçan çapatos de cuero, y de inuierno vnas como botas hasta las rodillas. Las mngeres van vestidas de Metl hasta en pies, andan ceñidas, trençan los cabellos, y rodesneslos ala caheça por sobre las orejas. La tierra es arenosa, y de poco frnto, creo q por pereza dellos, pues donde siembran, lleua mayz, frisoles, calabaças, y frutas, y aun se crian en ella gallipauos, que no se hazen en todos cabos."

In his Relacion de Viaje, p. 173, Espejo says of Zuni: "en esta provincia se vieten algunos de los naturales, de mantas de algodon y cueros de las vacas, y de gamuzas aderezadas; y las mantas de algodon las traeu puestas al uso mexicano, eceto que debajo de partes vergonzosas traeu unos paños de algodon pintados, y algunos dellos traeu camisas, y las mugeres traeu naguas de algodon y muchas dellas bordadas con hilo de colores, y encima una manta como la traeu los indios mexicanos, y atada con nu paño de manos como toballa labrada, y se lo atan por la cintura con eus horlas, y las naguas eon que sirven de faldas de camisa á raiz de las carnes, y esto cada una lo trae con la mas ventaja que puede; y todos, asi hombres como mujeres, andan calzados con zapatos y botas, las suelas de cuero

This country is a valley between rocky mountains. They cultivate corn, which does not grow very high. The ears start at the very foot, and each large fat stalk bears about 800 grains, something not seen before in these parts. There are large numbers of bears in this province, and lions, wild-cats, deer, and otter. There are very fine turquoises, although not so many as was reported. They collect the pine nuts each year, and store them up in advance. A man does not have more than one wife. There are estufas or hot rooms in the villages, which are the courtyards or places where they gather for consultation. They do not have chiefs as in New Spain, but are ruled by a council of the oldest men.2 They have priests who preach to them, whom they call papas.³ These are the elders. They go up on the highest roof of the village and preach to the village from there, like public criers, in the morning while the sun is rising, the whole village being silent and sitting in the galleries to listen.4 They tell them how they are to live, and I believe that they give certain commandments for them to keep, for there is no drunkenness among them nor sodomy nor sacrifices, neither do they eat human flesh nor steal, but they are usually at work. The estufas belong to the whole village. It is a sacrilege for the women to go into the estufas to sleep.⁵ They make the cross as a sign of peace. They burn their dead, and throw the implements used in their work into the fire with the bodies.6

de vacss, y lo de encima de cuero de venado aderezado; las mugeres traen el cabello muy peinado y bien puesto y con sus moldes que traen en la cabeza uno de una parte y otro de otra, á donde ponen el cabello con curiosidad sin traer nengun tocado en la cabeza."

Mota Padilla, xxxii, 4, p. 160: "Los indios son de huenas estaturas, las indias hien dispuestas: traen mas mentas blancas, que les cubren desde los hombros hasta los piés y por estar cerradas, tienen por donde sacar los brazos; asimismo, usan traer sobre las dichas otras mantss que se ponen sobre el hombro izquierdo, y el un cabo tercian por debajo del hrazo derecho como capa: estiman en mucho los cahellos; y así, los traen muy peinados, y en una jícara de agua, se miran como en un espejo; pártense el cahello en dos trenzas, liadas con cintas de algodon de colores, y en cada lado de la cabeza forman dos ruedas ó círculos, que dentro de ellos rematan, y dejan la punta del cahello levantado como plumajes y en unas tahlitas de hasta tres dedos, fijan con pegamentos unas piedras verdes que llaman chalchibuites, de que se dice hay minas, como tambien se dice las hubo cerca de Sombrerete, en un real de minas que se nombra Chalchibuites, por esta razon; . . . con dichas piedras forman sortijas que con unos palillos fijan sobre el cabello como ramillete: sen las indias limpias, y se precian de no parecer mal."

Ternanx, p. 164: "les épis partent presque tous du pied, et chaque épi a sept ou huit cents grains, cè que l'on n'avait pas encore vu aux Indes." The meaning of the Spanish is by no means clear, and there are several words in the manuscript which have been omitted in the translation.

² Ternaux, p. 164: "ni de conseile de vieillards."

³Papa in the Zuñi language signifies "elder brother," and may allude either to age or to rank.

⁴Dr J. Walter Fewkes, in his Few Summer Ceremonials at the Tusayan Pueblos, p. 7, describes the Dā'wā-wýmp-ki-yse, s small number of priests of the sun. Among other duties, they pray to the rising sun, whose course they are said to watch, and they prepare offerings to it.

Mots Padilla, csp. xxxii, 5, p. 160, says that at Cibola, "no se vió templo alguno, ni se les conoció idolo, por lo que se tuvo entendido adoraban al sol y á la luna, lo que se confirmó, porque una noche que hubo un eclipse, alzaron todos mucha gritería."

⁵Ternsux, p. 165: "Les étuves sont rares dans ce pays. Ils regardent comme un sacrilége que les femmes entrent deux à la fois dans un endroit."

In his Few Summer Ceremonials at Tusayan, p. 6, Dr Fewkes says that "with the exception of their own dances, women do not take part in the secret kibva [estufa] ceremonials; but it can not be said that they are debarred entrance as assistants in making the paraphernalia of the dances, or when they are called upon to represent dramatizations of traditions in which women figure."

⁶Mr Frank Hamilton Cushing, in the Compte-rendu of the Congrès International des Americanistes, Berlin, 1888, pp. 171-172, speaking of the excavations of "Los Muertos" in southern Arizona, It is 20 leagues to Tusayan, going northwest. This is a province with seven villages, of the same sort, dress, habits, and ceremonies as at Cibola. There may be as many as 3,000 or 4,000 men in the fourteen villages of these two provinces. It is 40 leagues or more to Tiguex, the road trending toward the north. The rock of Acuco, which we described in the first part, is between these.

Chapter 4, of how they live at Tiguex, and of the province of Tiguex and its neighborhood.

Tiguex is a province with twelve villages on the banks of a large, mighty river; some villages on one side and some on the other. It is a spacious valley two leagues wide, and a very high, rough, snow-covered mountain chain lies east of it. There are seven villages in the ridges at the foot of this—four on the plain and three situated on the skirts of the mountain.5 ?

There are seven villages 7 leagues to the north, at Quirix, and the seven villages of the province of Hemes are 40 leagues 'horthwest." It is 40 leagues north or east to Acha, and 4 leagues southeast to Tuta-

saye: "All the skeletons, especially of adults [in the intramural burisls], were, with but few exceptions, disposed with the heads to the east and slightly elevated as though resting on pillows, so as to face the west; and the hands were usually placed at the eides or crossed over the breast. With nearly all were paraphernalia, household uteneils, articles of adornment, etc. This paraphernalia quite invariably partook of a eacerdotal character." In the pyral mounds outside the communal dwellinge, "each burial consisted of a veesel, large or small, according to the age of the person whose thoroughly cremated remains it was designed to receive, together, ordinarily, with traces of the more valued and smaller articles of personal property sacrificed at the time of cremation. Over each such vessel was placed either an inverted bowl or a cover (roughly rounded by chipping) of potsherds, which latter, in most cases, showed traces of having been firmly cemented, by means of mud plaster, to the vessels they covered. Again, sround each such burial were found always from two or three to ten or a dozen broken vessels, often, indeed, a complete set; namely, esting and drinking bowls, water-jar and bottle, pitcher, epheroidal food receptacle, ladles large and small, and cooking-pot. Sometimes, however, one or another of these vessels actually designed for sacrifice with the dead, was itself used as the receptacle of his or her remains. In every such case the vessel had been either punctured at the hottom or on one side, or else violently cracked-from Zuni custome, in the process of 'killing' it." The remains of other articles were around, burued in the same fire.

Since the above note was extracted, excavations have been conducted by Dr. J. Walter Fewkes at the prehistoric Hopi pueblo of Sikyatki, an exhaustive account of which will be published in a forthcoming report of the Bureau of Ethnology. Sikyatkı is located at the base of the First Mesa of Tusayan, about 3 miles from Hano. The house structures were situated on an elougated elevation, the western extremity of the village forming a sort of acropolis. On the northern, western, and southern elopes of the height, outside the village proper, cemeteries were found, and in these most of the excavations were conducted. Many graves were uncovered at a depth varying from 1 foot to 10 feet, but the ekeletons were in such condition as to be practically beyond recovery. Accompanying these remains were bundreds of food and water vessels in great variety of form and decoration, and in quality of texture far better than soy earthenware previously recovered from a pueblo people. With the remains of the priests there were found, in addition to the usual utensils, terra cotta and stone pipes, beads, prayer-sticks, quartz cryetals, arrowpointe, stone and shell fetiches, sacred paint, and other parapheruslia similar to that used by the Hopi of today. The house walls were conetructed of email, flat stones brought from the neighboring mesa, laid in adobe mortar and plastered with the same material. The rooms were invariably small, averaging perhaps 8 feet square, and the walle were quite thin. No human remains were found in the houses, nor were any evidences of cremation observed.

Mota Padilla, cap. xxxi, 5, p. 160, describes a funeral which was witnessed by the soldiers of Coronado's army: "en una ocasion vieron los españoles, que habiendo muerto un indio, armaron una grande balsa ó luminaria de leña, sobre que pueieron el cuerpo cubierto con una manta, y luego todos los del pueblo, hombres y mujeres, fueron poniendo sobre la cama de leña, pinole, calabazae, frijoles, atole, maiz tostado, y de lo demas que usahan comer, y dieron fuego por todas partes, de suerte que en breve todo se convirtió en cenizas con el cuerpo."

¹The pueblo of Picuris.

haco, a province with eight villages. In general, these villages all have the same habits and customs, although some have some things in particular which the others have not.1 They are governed by the opinions of the elders. They all work together to build the villages, the women being engaged in making the mixture and the walls, while the men bring the wood and put it in place.2 They have no lime, but they make a mixture of ashes, coals, and dirt which is almost as good as mortar, for when the house is to have four stories, they do not make the walls more than half a yard thick. They gather a great pile of twigs of thyme and sedge grass and set it afire, and when it is half coals and ashes they throw a quantity of dirt and water on it and mix it all together. They make round balls of this, which they use iustead of stones after they are dry, fixing them with the same mixture, which comes to be like a stiff clay. Before they are married the young men serve the whole village in general, and fetch the wood that is needed for use, putting it in a pile in the courtyard of the villages, from which the women take it to carry to their houses.

The young men live in the estufas, which are in the yards of the village.³ They are underground, square or round, with pine pillars.

¹ Bandelier gives a general account of the internal condition of the Pueblo Indians, with references to the older Spanish writers, in his Final Report, pt. i, p. 135.


²Bandelier, Final Report, pt. i, p. 141, quotes from Benavides, Memorial, p. 43, the following account of how the churches and convents in the pueblo region were built: "loe hā hecho tan solamēte las mugeres, y los muchachos, y muchachas de la dotrina; porque entre estos naciones se vsa hazer las mugeres las paredes, y los hombres bilan y texen sus mantas, y van á la guerra, y a la caza, y si obligamos a algã hombre á hazer pared, se corre dello, y las mugeres se rien."

Mota Padilla, cap. xxxii, p. 159: "estos pueblos [de Tigües y Tzibola] estaban murados . . . ei bien es diferenciaban en que los pueblos de Tzibola son fabricados do pizarras unidas con argamassa de tierra; y los de Tigües eno de una tierra güijosa, aunque muy fnerte; sus fâbricas tienen las puertas para adentro del pueblo, y la entrada de estos nuros son puertas pequeñas y es euble por unas escalerillas angostas, y se entra de ellas à una sala de terraplen, y por otra escalera es baja al plan de la poblacion."

Several days before Friar Marcos resched Chichilticalli, the natives, who were telling him about Cibola, described the way in which these lofty houses were huilt: "para darmelo a entender, tomaban tierra y ceniza, y echábanle agua, y señalábanme como ponian la piedra y como subian el edificio arriba, poniendo aquello y piedra basta ponello en lo alto; preguntábales á los hombres de aquella tierra si tenian alas para subir aquellos sobrados; reianes y señalábanme el escalera, tambien como la podria yo eeñalar, y tomahan un palo y ponianlo sobre la cabeza y decian que aquel altura hay de sobrado á sobrado." Relaciou de Fray Marcos in Pacheco y Cardenas, Doc. de Indias, vol. ini, p. 339.

Lewis H. Morgan, in his Ruins of a Stone Pueblo, Peabody Museum Reports, vol. xil, p. 541, says: "Adobe is a kind of pulverized clay with a bond of considerable strength by mechanical cohesion. In southern Colorado, in Arizona, and New Mexico there are immense tracts covered with what is called adobe soil. It varies somewhat in the degree of its excellence. The kind of which they make their pottery has the largest per cent of alumina, and its presence is indicated by the ealt weed which grows in this particular soil. This kind also makes the best adobe mortar. The Indians use it freely in laying their walls, as freely as our masons use lime mortar; and although it never acquires the hardness of cement, it disintegrates slowly. . . This adobe mortar is adapted only to the dry climate of southern Colorado, Arizona, and New Mexico, where the precipitation is less than 5 inches per annum . . To the presence of this adobe soil, found in such abundance in the regions named, and to the sandstone of the bluffe, where masses are often found in fragmente, we must attribute the great progress made by these Indians in house building."

³Bandelier discusses the estufas in his Final Report, pt. i, p. 144 ff., giving quotations from the Spanieh writers, with his usual wealth of footnotes. Dr Fewkes, in his Zuñi Summer Ceremonials, says: "These rooms are semisuhterranean (in Zuñi), situated on the first or ground floor, never, so far as I have seen, on the second or higher stories. They are rectangular or square rooms, built of stone, with openings just large enough to admit the head serving se windows, and still preserve the old form of entrance by ladders through a sky hole in the roof. Within, the estufas have hare walls and are unfurnished, but have a raised ledge shout the walls, serving as sosts."



THE BUFFALO OF DE BRY, 1595

Some were seen with twelve pillars and with four in the center as large as two men could stretch around. They usually had three or four pillars. The floor was made of large, smooth stones, like the baths which they have in Europe. They have a hearth made like the binnacle or compass box of a ship, in which they burn a handful of thyme at a time to keep up the heat, and they can stay in there just as in a bath. The top was on a level with the ground. Some that were seen were large enough for a game of ball. When any man wishes to marry, it has to be arranged by those who govern. The man has to spin and weave a blanket and place it before the woman, who covers herself with it and becomes his wife.2 The houses belong to the women, the estufas to the men. If a man repudiates his woman, he has to go to the estufa.3 It is forbidden for women to sleep in the estufas, or to enter these for any purpose except to give their husbands or sons something to eat. The men spin and weave. The women bring up the children and prepare the food. The country is so fertile that they do not have to break up the ground the year round, but only have to sow the seed, which is presently covered by the fall of snow, and the ears come up under the snow. In one year they gather enough for seven. A very large number of cranes and wild geese and crows and starlings live on what is sown, and for all this, when they come to sow for another year, the fields are covered with corn which they have not been able to finish gathering.

There are a great many native fowl in these provinces, and cocks with great hanging chins.⁴ When dead, these keep for sixty days, and longer in winter, without losing their feathers or opening, and without any bad smell, and the same is true of dead men.

The villages are free from nuisances, because they go outside to excrete, and they pass their water into clay vessels, which they empty

Y tienon vna cosa aquestas gentes, Que en saliendo las mozas de donzellas, Son á todos comunes, sin escuea, Con tal que se lo paguen, y sin paga, Es vna vil bageza, tal delito, Mas luego que se casan viuen caetas, Contenta cada qual con su marido, Cuia costumbre, con la grande fuerça, Que por naturaleza ya teniam, Teniendo por certiseimo nosotros, Seguiamos tambien aquel camino, Iuntaron muchas mantas bien pintadas, Para sleançar las damas Caetellanas, Que mucho apetecieron y quisieron.

¹The Spanish is almost illegible. Teruaux (pp. 169-170) merely eaye: "Au milieu est un foyer allumé."

²Mota Padilla, cap. xxxii, p. 160: "En los casamientos [á Tigües] hay costumbre, que cuando un mozo da en servir á una doncella, la espera en la parte donde va á acarrear agua, y coge el cántaro, con cuya demostracion manifiesta á los deudos de ella, la voluntad de casarse: no tienen estos indios mas que una mnger."

Villagra, Historia de la Nueva Mexico, canto xv, fol. 135:

It is hoped that a translation of this poem, valuable to the historian and to the ethnologist, if not to the student of literature, may be published in the not distant future.

³Thie appears to he the sense of a sentence which Ternaux omite.

⁴The American turkey cocks.

at a distance from the village.1 They keep the separate houses where they prepare the food for eating and where they grind the meal, very clean. This is a separate room or closet, where they have a trough with three stones fixed in stiff clay. Three women go in here, each one having a stone, with which one of them breaks the corn, the next grinds it, and the third grinds it again.2 They take off their shoes, do up their hair, shake their clothes, and cover their heads before they enter the door. A man sits at the door playing on a fife while they grind, moving the stones to the music and singing together. They grind a large quantity at one time, because they make all their bread of meal soaked in warm water, like wafers. They gather a great quantity of brushwood and dry it to use for cooking all through the year. There are no fruits good to eat in the country, except the pine nuts. They have their preachers. Sodomy is not found among them. They do not eat human flesh nor make sacrifices of it. The people are not cruel, for they had Francisco de Ovando in Tiguex about forty days, after he was dead, and when the village was captured, he was found among their dead, whole and without any other wound except the one which killed him, white as snow, without any bad smell. I found out several things about them from one of our Indians, who had been a captive among them for a I asked him especially for the reason why the young women in that province went entirely naked, however cold it might be, and he told me that the virgins had to go around this way until they took a husband, and that they covered themselves after they had known man. The men here wear little shirts of tanned deerskin and their long robes over this. In all these provinces they have earthenware glazed with antimony and jars of extraordinary labor and workmanship, which were worth seeing.3

 $^{^1}$ A custom still common at Zuñi and other pueblos. Before the introduction of manufactured dyes the Hopi used urine as a mordant.

² Mr Owens, in the Journal of American Ethnology and Archæology, vol. ii, p. 163 n., describes these mealing troughs: "In every house will be found a trough ahout 6 feet long, 2 feet wide, and 8 inches deep, divided into three or more compartments. In the older houses the sides and partitions are made of stone slabs, but in some of the newer ones they are made of boards. Within each compartment is a stone (trap rock preferred) ahout 18 inches long and a foot wide, set in a bed of adobe and inclined at an angle of about 35°. This is not quite in the center of the compartment, but is set about 3 inches nearer the right side than the left, and its higher edge is against the edge of the trough. This constitutes the nether stone of the mill. The upper stone is about 14 inches long, 3 inches wide, and varies in thickness according to the fineness of the meal desired. The larger stone is called a mata and the smaller one a mataki. The woman places the corn in the trough, then kneels behind it and grasps the mataki in both hands. This she slides, by a motion from the back, back and forth over the mata. At intervals she releases her hold with her left hand and with it places the material to be ground upon the upper end of the mata. She usually sings in time to her grinding motion."

There is a more extended account of these troughs in Mindeleff's Pueblo Architecture, in the Eighth Report of the Bureau of Ethnology, p. 208. This excellent monograph, with its wealth of illustrations, is an invaluable introduction to any study of the southwestern village Indians.

Mota Padilla, cap. xxxii, 3, p. 159: "tienen las indias sus cocinas con mucho aseo, y en el moler el maiz so diferencian de las demas poblaciones [á Tigües], porque en una piedra mas áspera martajan el maiz, y pasa á la segunda y tercera, de dondo le sacan en polvo como harina; no usan tortillas que son el pan de las indias y lo fabrican con primor, porque en unas ollas ponen á darle al maiz un cocimiento con una poca de cal, de donde lo sacan ya con el nombre de mixtamal."

³See W. H. Holmes, Pottery of the Ancient Pueblos, Fourth Annual Report of the Bureau of Ethnology; also his Illustrated Catalogue of a portion of the collections made during the field season of 1881, in the Third Annual Report. See p. 519 n., regarding pottery found at Sikyatki.

Chapter 5, of Cicuye and the villages in its neighborhood, and of how some people came to conquer this country.

We have already said that the people of Tiguex and of all the provinces on the banks of that river were all alike, having the same ways of living and the same customs. It will not be necessary to say anything particular about them. I wish merely to give an account of Cicuye and some depopulated villages which the army saw on the direct road which it followed thither, and of others that were across the snowy mountains near Tiguex, which also lay in that region above the river.

Cicuye is a village of nearly five hundred warriors, who are feared throughout that country. It is square, situated on a rock, with a large court or yard in the middle, containing the estufas. The houses are all alike, four stories high. One can go over the top of the whole village without there being a street to hinder. There are corridors going all around it at the first two stories, by which one can go around the whole village. These are like outside balconies, and they are able to protect themselves under these.2 The houses do not have doors below, but they use ladders, which can be lifted up like a drawbridge, and so go up to the corridors which are on the inside of the village. As the doors of the houses open on the corridor of that story, the corridor serves as a street. The houses that open on the plain are right back of those that open on the court, and in time of war they go through those behind them. The village is inclosed by a low wall of stone. There is a spring of water inside, which they are able to divert.3 The people of this village boast that no one has been able to conquer them and that they conquer whatever villages they wish. The people and their customs are like those of the other villages. Their virgins also go nude until they take husbands, because they say that if they do anything wrong then it will be seen, and so they do not do it. They do not need to be ashamed because they go around as they were born.

There is a village, small and strong, between Cicuye and the province of Quirix, which the Spaniards named Ximena,⁴ and another village almost deserted, only one part of which is inhabited.⁵ This was a large village, and judging from its condition and newness it appeared to have been destroyed. They called this the village of the granaries or silos, because large underground cellars were found here stored with corn. There was another large village farther on, entirely destroyed and

¹Bandelier, in hie Visit to Pecos, p. 114, n., states that the former name of the pueble was Âquiu, and suggests the possibility of Castañeda having originally written Acuyé. The Relacion del Suceso, translated herein, has Acuique. As may be seen by examining the Spanish text, the Lenox mannecript copy of Castañeda spells the name of this village cometimes Cicuye and sometimes Cicuye.

[&]quot;Compare Bandelier's translation of this description, from Ternaux's text, in his Gilded Man, p. 206. See the accompanying illustratione, especially of Zuñi, which give an excellent idea of these terraces or "corridors" with their attached halconies.

³The spring was "etill trickling out beneath a massive ledge of rocks on the west sill" when Bandelier eketched it in 1880.

⁴The former Tano pueblo of Galieteo, a mile and a half northeast of the present town of the same name, in Santa Fé county. P. 154

*According to Mota Padilla, this was called Coquite. or 3 its (Siles)

pulled down, in the yards of which there were many stone balls, as big as 12-quart bowls, which seemed to have been thrown by engines or catapults, which had destroyed the village. All that I was able to find out about them was that, sixteen years before, some people called Teyas, had come to this country in great numbers and had destroyed these villages. They had besieged Cicuye but had not been able to capture it, because it was strong, and when they left the region, they had made peace with the whole country. It seems as if they must have been a powerful people, and that they must have had engines to knock down the villages. The only thing they could tell about the direction these people came from was by pointing toward the north. They usually call these people Teyas or brave men, just as the Mexicans say chichimecas or braves,2 for the Teyas whom the army saw were brave. These knew the people in the settlements, and were friendly with them, and they (the Teyas of the plains) went there to spend the winter under the wings of the settlements. The inhabitants do not dare to let them come inside, because they can not trust them. Although they are received as friends, and trade with them, they do not stay in the villages over night, but outside under the wings. The villages are guarded by sentinels with trumpets, who call to one another just as in the fortresses of Spain.

There are seven other villages along this route, toward the snowy mountains, one of which has been half destroyed by the people already referred to. These were under the rule of Cicuye. Cicuye is in a little valley between mountain chains and mountains covered with large pine forests. There is a little stream which contains very good trout and otters, and there are very large bears and good falcons hereabouts.

Chapter 6, which gives the number of villages which were seen in the country of the terraced houses, and their population.

Before I proceed to speak of the plains, with the cows and settlements and tribes there, it seems to me that it will be well for the reader to know how large the settlements were, where the houses with stories, gathered into villages, were seen, and how great an extent of country they occupied.³ As I say, Cibola is the first:

Cibola, seven villages.


Tusayan, seven villages.

The rock of Acuco, one.

¹Theee Indians were seen by Coronado during his journey across the plane. As Mr Hodge has suggested, they may have been the Comanches, who on many occasions are known to have made inroads on the pueblo of Pecos.

²Ternaux's rendering of the uncertain word tenles in the Spanish text. Molina, in the Vocahulario Mexicano (1555), fol. 36, has "hrano hombre... tlauele." Gomara speaks of the chichimecas in the quotation in the footnote on page 529. The term was applied to all wild tribes.

³Bandelicr, Final Report, pt. i, p. 34: "With the exception of Acoma, there is not a single pueblo standing where it was at the time of Coronado, or even eixty years later, when Juan de Oñate accomplished the peaceable reduction of the New Mexican village Indiane." Compare with the discussion in this part of lie Final Report, Mr Bandelier's attempt to identify the various clusters of villages, in his Historical Introduction, pp. 22-24.



Tiguex, twelve villages.

Tutahaco, i eight villages.

These villages were below the river.

Quirix,2 seven villages.

In the snowy mountains, seven villages.

Ximena,3 three villages.

Cicuye, one village.

Hemes,4 seven villages.

Aguas Calientes,4 or Boiling Springs, three villages.

Yuqueyunque,5 in the mountains, six villages.

Valladolid, called Braba,6 one village.

Chia,7 one village.

In all, there are sixty-six villages.8 Tiguex appears to be in the center of the villages. Valladolid is the farthest up the river toward the northeast. The four villages down the river are toward the southeast, because the river turns toward the east.9 It is 130 leagues—10 more or less—from the farthest point that was seen down the river to the farthest point up the river, and all the settlements are within this region. Including those at a distance, there are sixty-six villages in all. as I have said, and in all of them there may be some 20,000 men, which may be taken to be a fair estimate of the population of the villages. There are no houses or other buildings between one village and another, but where we went it is entirely uninhabited. 10 These people, since they are few, and their manners, government, and habits are so different from all the nations that have been seen and discovered in these western regions, must come from that part of Greater India, the coast of which lies to the west of this country, for they could have come down from that country, crossing the mountain chains and following down the river, settling in what seemed to them the best place.11 As they multiplied, they have kept on making settlements until they lost the river when it buried itself underground, its course being in the direction of Florida. It comes down from the northeast, where they 12 could certainly have found signs of villages. He preferred, however, to follow the reports of

¹For the location of this group of pueblos see page 492, note.

²The Queres district, now represented by Santo Domingo. San Felipe, Senta Ana, Sia (Castaŭeda's Chia), and Cochiti. Acoma aud Laguna, to the westward, helong to the same linguistic group. Laguna, however, is a modern pueblo.

³One of these was the Tano pueblo of Galieteo, as noted on page 523.

⁴The Jemes pneblo clusters in San Diego and Guadalnpe canyons. See pl. Lxx.

⁵The Tewa pueblo of Yugeningge, where the village of Chamita, above Santa Fé, now etands.

⁷The Keres or Queres pueblo of Sia.

 $^{^8}$ Ae Ternaux observes, Castañeda mentione seventy-one. Sia may not have heen the only village which he counted twice.

The trend of the river in the section of the old pueblo settlements is really westward.

¹⁰ Compare the Spanish text.

¹¹The Tusayan Indians helong to the same linguistic stock as the Ute, Comanche, Shoshoni, Bannock, and others. The original habitat of the main body of these tribes was in the far north, although certain clans of the Tusayan people are of southern origin. See Powell, Indian Linguistic Families, 7th Annual Report of the Bureau of Ethnology, p. 108.

¹² The Spaniarde under Coronado. The translation does not pretend to correct the rhetoric or the grammar of the text.

the Turk, but it would have been better to cross the mountains where this river rises. I believe they would have found traces of riches and would have reached the lands from which these people started, which from its location is on the edge of Greater India, although the region is neither known nor understood, because from the trend of the coast it appears that the land between Norway and China is very far up. The country from sea to sea is very wide, judging from the location of both coasts, as well as from what Captain Villalobos discovered when he went in search of China by the sea to the west, and from what has been discovered on the North sea concerning the trend of the coast of Florida toward the Bacallaos, up toward Norway.

To return then to the proposition with which I began, I say that the settlements and people already named were all that were seen in a region 70 leagues wide and 130 long, in the settled country along the river Tiguex.⁴ In New Spain there are not one but many establishments, containing a larger number of people. Silver metals were found in many of their villages, which they use for glazing and painting their earthenware.⁵ counters are all as

Chapter 7, which treats of the plains that were crossed, of the cows, and of the people who inhabit them.

We have spoken of the settlements of high houses which are situated in what seems to be the most level and open part of the mountains, since it is 150 leagues across before entering the level country between the two mountain chains which I said were near the North sea and the South sea, which might better be called the Western sea along this coast. This mountain series is the one which is near the South sea.⁶ In order to show that the settlements are in the middle of the mountains, I will state that it is 80 leagues from Chichilticalli, where we began to cross this country, to Cibola; from Cibola, which is the first village, to Cicuye, which is the last on the way across, is 70 leagues; it is 30 leagues from Cicuye to where the plains begin. It may be we went across in an indirect or roundabout way, which would make it seem as if there was more country than if it had been crossed in a direct line. and it may be more difficult and rougher. This can not be known certainly, because the mountains change their direction above the bay at the mouth of the Firebrand (Tizon) river.

¹Ternaux, p. 184: "D'sprès la route qu'ils ont suivie, ils ont dû venir de l'extrémité de l'Inde orisntale, et d'une partie très-inconnue qui, d'après la configuration des côtes, ecrait située très-avant dane l'intérisur des terres, entre la Chins et la Norwège."

²Seo the Carts escrits por Santisteban á Mendoza, which tells nearly everything that is known of the voyage of Villalobos. We can only surmise what Castañeda may have known about it.

The Spanish text fully justifies Castaneda's etstement that he was not ekilled in the arts of rhetoric and geography.

⁴Compare the Spanish text. I here follow Ternaux's rendering.

⁵In a note Ternsux, p. 185, eaye: "Le [dernier] mot est illieible, mais comme l'auteur parle de certain émsil que les Espagnols trouvèrent, j'ai cru pouvoir haearder cette interprétation." The word is legible enough, but the letters do not make any word for which I can find a meaning.

⁶ More than once Castañeda esems to be addressing those about him where he is writing in Culiacan.



Now we will speak of the plains. The country is spacious and level, and is more than 400 leagues wide in the part between the two mountain ranges—one, that which Francisco Vazquez Coronado crossed, and the other that which the force under Don Fernando de Soto crossed, near the North sea, entering the country from Florida. No settlements were seen anywhere on these plains.

In traversing 250 leagues, the other mountain range was not seen, nor a hill nor a hillock which was three times as high as a man. eral lakes were found at intervals; they were round as plates, a stone's throw or more across, some fresh and some salt. The grass grows tall near these lakes; away from them it is very short, a span or less. country is like a bowl, so that when a man sits down, the horizon surrounds him all around at the distance of a musket shot. There are no groves of trees except at the rivers, which flow at the bottom of some ravines where the trees grow so thick that they were not noticed until one was right on the edge of them. They are of dead earth.2 There are paths down into these, made by the cows when they go to the water. which is essential throughout these plains. As I have related in the first part, people follow the cows, hunting them and tanning the skins to take to the settlements in the winter to sell, since they go there to pass the winter, each company going to those which are nearest, some to the settlements at Cicuye,3 others toward Quivira, and others to the settlements which are situated in the direction of Florida. These people are called Querechos and Teyas. They described some large settlements, and judging from what was seen of these people and from the accounts they gave of other places, there are a good many more of these people than there are of those at the settlements.4 They have better figures, are better warriors, and are more feared. They travel like the Arabs, with their tents and troops of dogs loaded with poles⁵ and having Moorish pack saddles with girths.6 When the load gets disarranged, the dogs howl, calling some one to fix them right. These people eat raw flesh and drink blood. They do not eat human flesh. They are a kind people and not crnel. They are faithful friends. They are able to make themselves very well understood by means of signs. They dry the flesh in the sun, cutting it thin like a leaf, and when dry they grind it like meal to keep it and make a sort of sea soup of it to A handful thrown into a pot swells up so as to increase very

¹ Ternaux omits all this, evidently failing completely in the attempt to understand this description of the rolling western prairies.

²Compare the Spanish. This also is omitted by Ternaux.

³ Espejo, Relacion, p. 180: "los serranos acuden a servir á los de las poblaciones, y los de las poblaciones les llaman á estos, querechos; tratan y contratan con los de las poblaciones llevandoles sal y caza, venados, conejos y liebres y gamuzas aderezadas y otros géneros de cosas, á trueque de mantas de algodon y otras cosas con que les estisfacen la paga el gobierno."

⁴ Compare the Spanish.

⁵ The well known travois of the plains tribes.

⁶ Benavidea: Memorial (1630), p. 74: "Y las tiendas las lleuan cargadas en requas de perros aparejados co sus en xalmillas, y son los perros medianos, y suele lleuar quiniétos perros en vna requa vno delante de otro, y la gente lleua cargada su mercaduria, que trueca por ropa de algodon, y por otras cosas de q carecen."

much. They season it with fat, which they always try to secure when they kill a cow.¹ They empty a large gut and fill it with blood, and carry this around the neck to drink when they are thirsty. When they open the belly of a cow, they squeeze out the chewed grass and drink the juice that remains behind, because they say that this contains the essence of the stomach. They cut the hide open at the back and pull it off at the joints, using a flint as large as a finger, tied in a little stick, with as much ease as if working with a good iron tool. They give it an edge with their own teeth. The quickness with which they do this is something worth seeing and noting.²

There are very great numbers of wolves on these plains, which go around with the cows. They have white skins. The deer are pied with white. Their skin is loose, so that when they are killed it can be pulled off with the hand while warm, coming off like pigskin.³ The rabbits, which are very numerous, are so foolish that those on horseback killed them with their lances. This is when they are mounted among the cows. They fly from a person on foot.

Chapter 8, of Quivira, of where it is and some information about it.

Quivira is to the west of those ravines, in the midst of the country, somewhat nearer the mountains toward the sea, for the country is level as far as Quivira, and there they began to see some mountain chains. The country is well settled. Judging from what was seen on the borders of it, this country is very similar to that of Spain in the varieties of vegetation and fruits. There are plums like those of Castile, grapes, nuts, mulberries, oats, pennyroyal, wild marjoram, and large quantities of flax, but this does not do them any good, because they do not know how to use it. The people are of almost the same sort and appearance as the Teyas. They have villages like those in New Spain. The houses are round, without a wall, and they have one story like a loft, under the roof, where they sleep and keep their belongings. The roofs

l Pemmican

²Mota Padilla, cap. xxxii, 2, p. 165: "Habiendo andado cuatro jornadae por eetos llanos, con grandes neblinas, advirtierou lua soldados rastro como de picas de lanzas arrastradas por el auelo, y llevados por la curiosidad, le siguieron hasta dar con cincuenta gandules, que con eua familias, seguian unas manadas de dichas vacas, y en unos perrillos no corpulentus, cargaban unas varas y pieles, con las que formaban sua tiendas ó toritos, en donde se cutraban para resistir el sol ó el agua. Los indios son de buena estatura, y no se supo si eran baraganes ó tenian pueblos; presumióse los tendrian, porque oinguna de las indias llevaba niño pequeño; andaban vestidas con unos faldelliues de cuero de venado de la cintura para abajo, y del mismo cuero unus capicayes ó vizcainas, con que se culren; traen unas medias calzas de cuero adobado y sandalias de cuero crudo: ellos andan desnudos, y ouaudo mas les aflige el frio, se cubren con cueros adobados; no usan, ni los hombres ni las mujeres, enbello largo, sino trasquilados, y de media cabeza para la frente rapados á navaja; usan por armas las fiechas, y con los acesos de las nismas vacas benefician y adoban los cueros: llámanes cibolos, y tionen mas impetu para ombeatir que los toros, aunque no tanta fortaleze; y en las fiestas reales que se celebraron en la cundad de México por la jura de nuestro rey D. Luis I, hizo el conde de San Mateo de Valparaiso se llevase una cibola para que se torease, y por solo verla se despobló México, por hellar lugar eu la plaza, que le fué muy útil al tabla jero aquel dia."

² Compare the Spanish. Omitted by Ternaux.

⁴ Mr Savage, in the Transactions of the Nebraska Historical Society, vol. i, p. 198, shows how closely the descriptions of Castañeda, Jaramillo, and the others on the expedition, barmonize with the flora and fauna of his State.

are of straw. There are other thickly settled provinces around it containing large numbers of men. A friar named Juan de Padilla remained in this province, together with a Spanish-Portuguese and a negro and a half-blood and some Indians from the province of Capothan, in New Spain. They killed the friar because he wanted to go to the province of the Guas, who were their enemies. The Spaniard escaped by taking flight on a mare, and afterward reached New Spain, coming out by way of Panuco. The Indians from New Spain who accompanied the friar were allowed by the murderers to bury him, and then they followed the Spaniard and overtook him. This Spaniard was a Portuguese, named Campo.

The great river of the Holy Spirit (Espiritu Santo), which Don Fernando de Soto discovered in the country of Florida, flows through this country. It passes through a province called Arache, according to the reliable accounts which were obtained here. The sources were not visited, because, according to what they said, it comes from a very distant country in the mountains of the South sea, from the part that sheds its waters onto the plains. It flows across all the level country and breaks through the mountains of the North sea, and comes out where the people with Don Fernando de Soto navigated it. This is more than 300 leagues from where it enters the sea. On account of this, and also because it has large tributaries, it is so mighty when it enters the sea that they lost sight of the land before the water ceased to be fresh.

This country of Quivira was the last that was seen, of which I am able to give any description or information. Now it is proper for me to return and speak of the army, which I left in Tiguex, resting for the winter, so that it would be able to proceed or return in search of these settlements of Quivira, which was not accomplished after all, because it was

¹Ternaux, p. 194, read this Capetlan.

^{&#}x27;Ternaux, ibid., miecopied it Guyas.

¹Herrera, Historia Geueral, dec. vi, lib. ix, cap. xii, vol. iii, p. 207 (ed. 1730): "Toda esta Tierra [Qnivira] tiene mejor aparencia, que ninguna de las mejores de Europa, porque no es mui doblada, sino de Lomas, Llanos, i Rios de hermosa vista, i buena para Ganados, pues la experiencia lo mostraba. Hallarouse Ciruelas de Castilla, entre coloradas, i verdes, de mui gentil sabor; entre las Vacas se hallò Lino, que produce la Tierra, mui perfecto, que como el Ganado no lo come, se queda por alli con sus caheçuelas, i flor azul; i en algunos Arroios, se hallaron Vbas de buen gusto, Moras, Nueces, i otras Frutas; las Casas, que estos Indios teniau eran de Paja, muchas de ellas redondas, que la Paja llegaba hasta el suelo, i encima vna como Capilla, ò Garita, de donde se asomaban."

Gomara, cap. cexiiii: "Esta Quinta en quarenta grados, es tierra templada, de buenas aguas, de muchas yeruas, ciruelas, moras, nuezes, melones, y vuas, que maduran bien: no ay algodon, y visten cueros de vacas, y venados. Vieron por la costa naos, que trayan arcatrazes de oro, y de plata en las proas, co mercaderias, y pensaron ser del Catayo, y China, porq señalanan auer navegado treynta dias. Fray Iuan de Padilla se quedo en Tiguex, con otro frayle Francisco, y torno a Qunuira, con hasta doze Indios de Mechuacan, y con Andres do Campo Portugues, hortelano de Francisco de Solis. Lleuo caualgaduras, y azemilas con prouision. Leuo cuejas, y gallinas de Castilla, y ornamentos para dezir missa. Los de Quinira mataron a los frayles, y escapose el Portugues, con algunos Mechuacanes. El qual, aun que se libro entonces de la muerte, no se libro de catiuerio, porque luego le prendieron: mas de alli a diez meses, que fue esclano, huyo con dos perros. Santiguana por el camino con vua cruz, aque le ofrecian mucho, y do quiera que llegana, le dauan limosna, aluergue, y de comer. Vino a tierra de Chichimecas, y aporto a Panuco."

⁴The Miseissippi and Missouri rivers.

⁵This is probably a reminiscence of Cabeza de Vaca's narrative.

God's pleasure that these discoveries should remain for other peoples and that we who had been there should content ourselves with saying that we were the first who discovered it and obtained any information concerning it, just as Hercules knew the site where Julius Cæsar was to found Seville or Hispales. May the all-powerful Lord grant that His will be done in everything. It is certain that if this had not been His will Francisco Vazquez would not have returned to New Spain without cause or reason, as he did, and that it would not have been left for those with Don Fernando de Soto to settle such a good country, as they have done, and besides settling it to increase its extent, after obtaining, as they did, information from our army.

THIRD PART, WHICH DESCRIBES WHAT HAPPENED TO FRANCISCO VAZQUEZ CORONADO DURING THE WINTER, AND HOW HE GAVE UP THE EXPEDITION AND RETURNED TO NEW SPAIN.

Laus Deo.

Chapter 1, of how Don Pedro de Tovar came from Señora with some men, and Don Garcia Lopez de Cardenas started back to New Spain.

At the end of the first part of this book, we told how Francisco Vazquez Coronado, when he got back from Quivira, gave orders to winter at Tiguex, in order to return, when the winter was over, with his whole army to discover all the settlements in those regious. Don Pedro de Tovar, who had gone, as we related, to conduct a force from the city of Saint Jerome (San Hieronimo), arrived in the meantime with the men whom he had brought. He had not selected the rebels and seditious men there, but the most experienced ones and the best soldiers-men whom he could trust-wisely considering that he ought to have good men in order to go in search of his general in the country of the Indian called Turk. Although they found the army at Tiguex when they arrived there, this did not please them much, because they had come with great expectations, believing that they would find their general in the rich country of the Indian called Turk. They consoled themselves with the hope of going back there, and lived in anticipation of the pleasure of undertaking this return expedition, which the army would soon make to Quivira. Don Pedro de Tovar brought letters from New Spain, both from the viceroy, Don Antonio de Mendoza, and from individuals. Among these was one for Don Garcia Lopez de Cardenas, which informed him of the death of his brother, the heir, and summoned him to Spain to receive the inheritance. On this account he was given permission, and left Tiguex with several other persons who

¹Mote Padilla, cap. xxxiii, 4, p. 166, gives his reasons for the failure of the expedition: "It was most likely the chastisement of God that riches were not found on this expedition, because, when this ought to have been the secondary object of the expedition, and the conversion of all those beathen their first aim, they bartered with fate and struggled after the secondary; and thus the misfortune is not so much that all those labors were without fruit, but the worst is that such a number of souls have remained in their blindness."



BUREAU OF ETHNOLOGY

received permission to go and settle their affairs. There were many others who would have liked to go, but did not, in order not to appear faint-hearted. During this time the general endeavored to pacify several villages in the neighborhood which were not well disposed, and to make peace with the people at Tiguex. He tried also to procure some of the cloth of the country, because the soldiers were almost naked and poorly clothed, full of lice, which they were unable to get rid of or avoid.

The general, Francisco Vazquez Coronado, had been beloved and obeyed by his captains and soldiers as heartily as any of those who have ever started out in the Indies. Necessity knows no law, and the captains who collected the cloth divided it badly, taking the best for themselves and their friends and soldiers, and leaving the rest for the soldiers, and so there began to be some angry murmuring on account of this. Others also complained because they noticed that some favored ones were spared in the work and in the watches and received better portions of what was divided, both of cloth and food. On this account it is thought that they began to say that there was nothing in the country of Quivira which was worth returning for, which was no slight cause of what afterward happened, as will be seen.

Chapter 2, of the general's fall, and of how the return to New Spain was ordered.

After the winter was over, the return to Quivira was announced, and the men began to prepare the things needed. Since nothing in this life is at the disposition of men, but all is under the ordination of Almighty God, it was His will that we should not accomplish this, and so it happened that one feast day the general went out on horseback to amuse himself, as usual, riding with the captain Don Rodrigo Maldonado. He was on a powerful horse, and his servants had put on a new girth, which must have been rotten at the time, for it broke during the race and he fell over on the side where Don Rodrigo was, and as his horse passed over him it hit his head with its hoof, which laid him at the point of death, and his recovery was slow and doubtful.²

During this time, while he was in his bed,³ Don Garcia Lopez de Cardenas, who had started to go to New Spain, came back in flight from Suya, because he had found that town deserted and the people and horses and cattle all dead. When he reached Tiguex and learned the sad news

¹Or perhaps as Ternaux, p. 202, rendered it, "courir la bague."

²Mota Padilla, cap. xxxii, 6, p. 166: "así el [gobernador] como los demas capitanes del ejército, debian estar tan ciegos de la pasion de la codicia de riquezas, que no trataban de radicarse poblando en aquel peraje que veian tan abastecido, ni de réducir á los indios é instruirlos en algo de la fé, que es la que debian propagar: solo tratarou de engordar sus caballos para lo que se ofrecieso pasado el invierno; y andando adiestrando el gobernador uno quo tenia muy brioso, se le fué la silla, y dando la boca en el suelo, quedó sin sentido, y aunque despues se recobró, el juicio le quedó diminuto, con lo cual trataron todos de desietir de la empresa." Gomara, cap. ccxiiii: "Cayo en Tiguex'del cauallo Francisco Vazquez, y con el golpe salio do sentido, y deuaneaua: lo qual vuos tuuiero por dolor, y otros por fingido, ca estauau mal cou el, porque no poblaua."

³ Or, During the time that he was confined to his bed,

that the general was near his end, as already related, they did not dare to tell him until he had recovered, and when he finally got up and learned of it, it affected him so much that he had to go back to bed again. He may have done this in order to bring about what he afterward accomplished, as was believed later. It was while he was in this condition that he recollected what a scientific friend of his in Salamanca had told him, that he would become a powerful lord in distant lands, and that he would have a fall from which he would never be able to recover. This expectation of death made him desire to return and die where he had a wife and children. As the physician and surgeon who was doctoring him, and also acted as a talebearer, suppressed the murmurings that were going about among the soldiers, he treated secretly and underhandedly with several gentlemen who agreed with him. They set the soldiers to talking about going back to New Spain, in little knots and gatherings, and induced them to hold consultations about it, and had them send papers to the general, signed by all the soldiers, through their ensigns, asking for this. They all entered into it readily, and not much time needed to be spent, since many desired it already. When they asked him, the general acted as if he did not want to do it, but all the gentlemen and captains supported them, giving him their signed opinious, and as some were in this, they could give it at once, and they even persuaded others to do the same.2 Thus they made it seem as if they ought to return to New Spain, because they had not found any riches, nor had they discovered any settled country out of which estates could be formed for all the army. When he had obtained their signatures, the return to New Spain was at once announced, and since nothing can ever be concealed, the double dealing began to be understood, and many of the gentlemen found that they had been deceived and had made a mistake. They tried in every way to get their signatures back again from the general, who guarded them so carefully that he did not go out of one room, making his sickness seem very much worse, and putting guards about his person and room, and at night about the floor on which he slept. In spite of all this, they stole his chest, and it is said that they did not find their signatures in it, because he kept them in his mattress; on the other hand, it is said that they did recover them. They asked the general to give them 60 picked men, with whom they would remain and hold the country until the viceroy could send them support, or recall them, or else that the general would leave them the army and pick out 60 men to go back with him. But the soldiers did not want to remain either way, some because they had turned their prow toward New Spain, and others because they saw clearly the trouble that would arise over who should have the command. The gentlemen, I do not know whether because they had sworn fidelity or because they

¹Compare the Spanish. Ternaux, p. 203: "Le chirurgien qui le pansait et qui lui servait en même temps d'espion, l'avait averti du mécontentement des soldats."

²Cempare the Spanish.

feared that the soldiers would not support them, did what had been decided on, although with an ill-will, and from this time on they did not obey the general as readily as formerly, and they did not show any affection for him. He made much of the soldiers and humored them, with the result that he did what he desired and secured the return of the whole army.

Chapter 3, of the rebellion at Suya and the reasons the settlers gave for it.

We have already stated in the last chapter that Don Garcia Lopez de Cardenas came back from Suya in flight, having found that country risen in rebellion. He told how and why that town was deserted, which occurred as I will relate. The entirely worthless fellows were all who had been left in that town, the mutinous and seditious men, besides a few who were honored with the charge of public affairs and who were left to govern the others. Thus the bad dispositions of the worthless secured the power, and they held daily meetings and councils and declared that they had been betrayed and were not going to be rescued. since the others had been directed to go through another part of the country, where there was a more convenient route to New Spain, which was not so, because they were still almost on the direct road. This talk led some of them to revolt, and they chose one Pedro de Avila as their captain. They went back to Culiacan, leaving the captain, Diego de Alcaraz, sick in the town of San Hieronimo, with only a small force. He did not have anyone whom he could send after them to compel them to return. They killed a number of people at several villages along the way. Finally they reached Culiacan, where Hernando Arias de Saabedra, who was waiting for Juan Gallego to come back from New Spain with a force, detained them by means of promises, so that Gallego could take them back. Some who feared what might happen to them ran away one night to New Spain. Diego de Alcaraz, who had remained at Suya with a small force, sick, was not able to hold his position, although he would have liked to, on account of the poisonous herb which the natives use. When these noticed how weak the Spaniards were, they did not continue to trade with them as they formerly had Veins of gold had already been discovered before this, but they were unable to work these, because the country was at war. The disturbance was so great that they did not cease to keep watch and to be more than usually careful.

The town was situated on a little river. One night all of a sudden² they saw fires which they were not accustomed to, and on this account they doubled the watches, but not having noticed anything during the whole night, they grew careless along toward morning, and the enemy entered the village so silently that they were not seen until they began to kill and plunder. A number of men reached the plain as well as

¹ Compare the Spanish text.

² Ternaux, p. 209: "à une henre très-avancée."

they could, but while they were getting out the captain was mortally wounded. Several Spaniards came back on some horses after they had recovered themselves and attacked the enemy, rescuing some, though only a few. The enemy went off with the booty, leaving three Spaniards killed, besides many of the servants and more than twenty horses.

The Spaniards who survived started off the same day on foot, not having any horses. They went toward Culiacan, keeping away from the roads, and did not find any food until they reached Corazones, where the Indians, like the good friends they have always been, provided them with food. From here they continued to Culiacan, undergoing great hardships. Hernandarias de Saabedra, the mayor, received them and entertained them as well as he could until Juan Gallego arrived with the reinforcements which he was conducting, on his way to find the army. He was not a little troubled at finding that post deserted, when he expected that the army would be in the rich country which had been described by the Indian called Turk, because he looked like one.

Chapter 4, of how Friar Juan de Padilla and Friar Luis remained in the country and the army prepared to return to Mexico.

When the general, Francisco Vazquez, saw that everything was now quiet, and that his schemes had gone as he wished, he ordered that everything should be ready to start on the return to New Spain by the beginning of the month of April, in the year 1543.²

Seeing this, Friar Juan de Padilla, a regular brother of the lesser order,3 and another, Friar Luis, a lay brother, told the general that they wanted to remain in that country-Friar Juan de Padilla in Quivira, because his teachings seemed to promise fruit there, and Friar Luis at Cicuye. On this account, as it was Lent at the time, the father made this the subject of his sermon to the companies one Sunday, establishing his proposition on the authority of the Holy Scriptures. He declared his zeal for the conversion of these peoples and his desire to draw them to the faith, and stated that he had received permission to do it, although this was not necessary. The general sent a company to escort them as far as Cicuye, where Friar Luis stopped, while Friar Juan went on back to Quivira with the guides who had conducted the general, taking with him the Portuguese, as we related, and the halfblood, and the Indians from New Spain. He was martyred a short time after he arrived there, as we related in the second part, chapter 8. Thus we may be sure that he died a martyr, because his zeal was holy and earnest.


Friar Luis remained at Cicuye. Nothing more has been heard about him since, but before the army left Tiguex some men who went to take

¹ Compare the spelling of this name on page 460 of the Spanish text.

² The correct date is, of course, 1542.

³ A Franciscan. He was a "frayle de misa."

BUREAU OF ETHNOLOGY



ZUÑIS IN TYPICAL MODERN COSTUME

him a number of sheep that were left for him to keep, met him as he was on his way to visit some other villages, which were 15 or 20 leagues from Cicuye, accompanied by some followers. He felt very hopeful that he was liked at the village and that his teaching would bear fruit, although he complained that the old men were falling away from him. I, for my part, believe that they finally killed him. He was a man of good and holy life, and may Our Lord protect him and grant that he may convert many of those peoples, and end his days in guiding them in the faith. We do not need to believe otherwise, for the people in those parts are pious and not at all cruel. They are friends, or rather, enemies of cruelty, and they remained faithful and loyal friends.¹

General W. W. H. Davis, in his Spanish Conquest of New Mexico, p. 231, gives the following extract, translated from an old Spanish MS. at Santa Fé: "When Coronado returned to Mexico, he left behind him among the Indiaos of Cibola, the father fray Francisco Juan de Padilla, the father fray Juan de la Cruz, and a Portuguese named Andres del Campo. Soon after the Spaniards departed, Padilla and the Portuguese set off in search of the country of the Graod Quivira, where the former understood there were innumerable souls to be saved. After traveling several days, they reached a large settlement in the Quivira country. The Indians came out to receive them in battle array, when the friar, knowing their intentions, told the Portnguese and his attendante to take to flight, while he would await their coming, in order that they might vent their fury on him as they ran. The former took to flight, and, placing themselves on a height within view, saw what bappened to the friar. Padilla awaited their coming upon his knees, and when they arrived where he was they immediately put him to death. The same happened to Juan de la Cruz, who was left behind at Cibola, which people killed him. The Portuguese and his attendants made their escape, and ultimstely arrived safely in Mexico, where he told what had occurred." In reply to a request for further information regarding this manuscript, General Davis stated that when he revisited Santa Fé, a few years ago, he learned that one of his successors in the post of governor of the territory, having despaired of disposing of the immense mass of old documents and records deposited in his office, by the slow process of using them to kindle fires, had sold the entire lot—an invaluable collection of material bearing on the history of the southwest and its early European and native inhabitantsas iunk.

Mota Padilla, cap. xxxiii, 7, p. 167, gives an extended account of the friars: "Pero porque el padre Fr. Juan de Padilla cuando acompañó a D. Francisco Vazquez Coronado hasta el pueblo de Quivira, puso en él una cruz, protestando no desampararla aunque le costase la vida, por tener entendido hacer fruto en aquellos indios y en los comarcauos, determinó volverse, y no bastaron las instancias del gobernador y demas capitanes para que desistisse por entónces del pensamiento. El padre Fr. Luis de Ubeda rogó tambien le dejasen volver con el padre Fr. Juan de Padilla hasta el pueblo de Coquite, en donde le parecia podrian servir de domesticar algo á aquellos indios por parecerle se hallaban con alguna disposicion; y que pues él ers viejo, emplearia la corta vida que le quedase en procurar la salvacion de las almas de aquellos miserables. A su imitacion tambien el padre Fr. Juan de la Cruz, religioso lego (como lo era Fr. Luis de Ubeda) pretendió quedarse en aquellas provincias de Tigües, y porque se discurrió que con el tiempo se conseguiria la poblaciou de aquelles tierras, condescendió el gobernador á los deseos de aquellos apostólicos varones, y les dejaron proveidos de lo que por entónces psreció necesario; y tambien quiso quedarse un soldado, de nacion portugues, llamado Andres dei Campo, con ánimo de servir el padre Padilla, y tambien dos indizuelos donados nombrados Lúcas y Sebastian, naturales de Michoacan; y otros dos indizuelos que eu el ejército hacian oficios de sacristanes, y otro muchacho mestizo: dejáronle á dicho padre Padilla ornamentos y provision para que celebrase el santo sacrificio de la misa. y algunos bienecillos que pudiese dar á los indios para atraerlos á su voluntad.

"8. . . . Quedaron estos benditos religiosos como corderos entre lobos; y viéndose solos, trató el padre Fr. Juan de Padilla. con los de Tigües, el fin que le movia á quedarse entre ellos, que no era otro que el detratar de la salvacion de sus almas; que ya los soldados se habian ido, que no les serian molestos, que el pasabs á otras poblaciones y les dejaha al padre Fr. Juan de la Cruz para que les frese instruyendo en loque debian saber para ser cristianos é bijos de la Santa Iglesia, como necesario para salvar sus elmas, que les tratasen bien, y que él procuraria volver á consolarlas: despídese con gran ternura, dejando, como prelado, lleno de bendiciones, á Fr. Juan de la Cruz, y los indios de Tigües señalaron una escuadra de sus soldados que guiasen a dichos padres Fr. Juan de Padilla y Fr. Luis de Ubeda hastael pueblo de Coquite, en donde les recibieron con demostraciones de alegría, y haciendo la misma recomendacion por el padre Fr. Luie de Ubeda, le dejó, y guiado de otros naturales del mismo pueblo, salió

After the friars had gone, the general, fearing that they might be injured if people were carried away from that country to New Spain, ordered the soldiers to let any of the natives who were held as servants go free to their villages whenever they might wish. In my opinion, though I am not sure, it would have been better if they had been kept and taught among Christians.

The general was very happy and contented when the time arrived and everything needed for the journey was ready, and the army started from Tiguex on its way back to Cibola. One thing of no small note happened during this part of the trip. The horses were in good condition for their work when they started, fat and sleek, but more than thirty died during the ten days which it took to reach Cibola, and there was not a day in which two or three or more did not die. A large number of them also died afterward before reaching Culiacan, a thing that did not happen during all the rest of the journey.

After the army reached Cibola, it rested before starting across the wilderness, because this was the last of the settlements in that country. The whole country was left well disposed and at peace, and several of our Indian allies remained there.

para Quivira cou Andres del Campo, donades indizueles y el muchacho mestize: llegó á Quivira y se postró al pié de la cruz, que halló en donde la había celecado; y cou limpieza, toda la circunferencia, como lo había encargado, de que se alegró, y luego comenzó á hacer los oficios de padre maestro y apóstel de aquellas gentes; y hallándolas dóciles y con buen ánimo, se inflamó su corazon, y le pareció corto número de almas para Dios las de aquel pueblo, y trató de ensanchar los senos de nuestra madre la Sauta Iglesia, para que acogiese á cuantos se le decia haber en mayores distancias.

"9. Salió de Quivira, acompañado de su corta comitiva, contra la voluntad de les indios de aquel pueblo, que le amaban como á su padre, mas á una jornada le salieron indios de guerra, y conociendo mal ánimo de aquelles hárbares, le rogó al portugues, que pues iba á caballe huyese, y que en su conserva llevase aquelles donados y mnchachos, que como tales podrian cerrer y escaparse: hiciéronlo así por no hallarse capaces de otro modo para la defensa, y el hendite padre, hincade de rodillas ofreció la vida, que por reducir almas á Dios tenia sacrificada. logrando los ardientes deseos de su corazon, la felicidad de ser muerte fiechado por aquellos indios hárbaros, quienes le arrejaron en un hoyo, enbriende el cuerpo con innumerables piedras. Y vuelto el portugues cen les indiznelos á Quivira, dieron la noticia, la que sintieron muche aquellos naturales, per el amor que tenian á dicho padre, y mas lo sintieran si hubieran tenido pleno conocimiento de la falta que los hacia; no sehe el dia de su muerte, aunque sí se tiene por cierto haber sido en el año de 542: y en algunos papeles que dejó escritos D. Pedro de Tovar en la villa de Culiacan, se dice que los indios habian salido á matar á este hendito padre, por robar los ornamentos, y que habia memoria de que en su muerte se vieron grandes prodigios, como fué inundarse la tierra, verse globos de fuego, cometas y oscurecerse el sol.

"10. . . . Del padre Fr. Juan de la Cruz, la noticia que se tiene es, que despues de haber trabajado en la instruccion de los indies en Tigües y en Cequite, murió flechado de indies, perque ne todos abrazaron su doctrina y consejos, con los que trataba detestasen eus hárberas costumbres, aunque por lo general era muy estimado de los caciques y demas naturales, que habiau vieto la veneracion con que el general, capitance y seldados le trataban. El padre Fr. Luis de Ubeda se mantenia en una cheza por celda ó cueva, en donde le ministraban los indies, con un peco de atole, tertillas y frijoles, ol limitado sustento, y no se supe de su muerte; st quedó entre cuantos le conocieron la memoria de su pefecta vida."

When the reports of these martyrdoms reached New Spain, a number of Franciscans were fired with the zeal of entering the country and carrying on the work thus begun. Several received official permission, and went to the pueble country. One of them was killed at Tiguex, where most of them settled. A few went on to Cicuye or Pecos, where they found a crose which Padilla had set up. Proceeding to Quivira, the natives there counseled them not to proceed farther. The Indians gave them an account of the death of Fray Padilla, and said that if he had taken their advice he would not have been killed.

¹Antonie de Espejo, in the Relacion of his visit to New Mexico in 1582 (Pachece y Cardenas, Documentos de Indiae, vol. xv, p. 180), states that at Zuüi-Cibola, "hallames tree indice cristianos que se digeron llamar Andrés de Cuyacan y Gaspar de México y Anton de Guadalajara, que digeron haber entrado con Francisco Vazquez, y reformándolos en la lengua mexicana que ya casi la tenian olvidada; destos supimos que habis llegado allí el diche Francisco Vazquez Coronado."



HOP! MAIDENS, SHOWING PRIMITIVE PUEBLO HAIRDRESSING

Chapter 5, of how the army left the settlements and marched to Culiacan, and of what happened on the way.

Leaving astern, as we might say, the settlements that had been discovered in the new land, of which, as I have said, the seven villages of Cibola were the first to be seen and the last that were left, the army started off, marching across the wilderness. The natives kept following the rear of the army for two or three days, to pick up any baggage or servants, for although they were still at peace and had always been loyal friends, when they saw that we were going to leave the country entirely, they were glad to get some of our people in their power, although I do not think that they wanted to injure them, from what I was told by some who were not willing to go back with them when they teased and asked them to. Altogether, they carried off several people besides those who had remained of their own accord, among whom good interpreters could be found today. The wilderness was crossed without opposition, and on the second day before reaching Chichilticalli Juan Gallego met the army, as he was coming from New Spain with reenforcements of men and necessary supplies for the army, expecting that he would find the army in the country of the Indian called Turk. When Juan Gallego saw that the army was returning, the first thing he said was not, "I am glad you are coming back," and he did not like it any better after he had talked with the general. After he had reached the army, or rather the quarters, there was quite a little movement among the gentlemen toward going back with the new force which had made no slight exertions in coming thus far, having encounters every day with the Indians of these regions who had risen in revolt, as will be related. There was talk of making a settlement somewhere in that region until the viceroy could receive an account of what had occurred. Those soldiers who had come from the new lands would not agree to anything except the return to New Spain, so that nothing came of the proposals made at the consultations, and although there was some opposition, they were finally quieted. Several of the mutineers who had deserted the town of Corazones came with Juan Gallego, who had given them his word as surety for their safety, and even if the general had wanted to punish them, his power was slight, for he had been disobeyed already and was not much respected. He began to be afraid again after this, and made himself sick, and kept a guard. In several places yells were heard and Indians seen, and some of the horses were wounded and killed, before Batuco was reached, where the friendly Indians from Corazones came to meet the army and see the general. They were always friendly and had treated all the Spaniards who passed through their country well, furnishing them with what food they needed, and men, if they needed these. Our men had always treated them well and repaid them for these things. During this journey the juice of the quince was proved to be a good protection against the poison of the

¹There were two settlements in Sonora bearing this name, one occupied by the Eudeve and the other by the Tegui division of the Opata. The former village is the one referred to by Castañeda.

natives, because at one place, several days before reaching Señora, the hostile Indians wounded a Spaniard called Mesa, and he did not die, although the wound of the fresh poison is fatal, and there was a delay of over two hours before curing him with the juice. The poison, however, had left its mark upon him. The skin rotted and fell off until it left the bones and sinews bare, with a horrible smell. The wound was in the wrist, and the poison had reached as far as the shoulder when he was cured. The skin on all this fell off.²

The army proceeded without taking any rest, because the provisions had begun to fail by this time. These districts were in rebellion, and so there were not any victuals where the soldiers could get them until they reached Petlatlan, although they made several forays into the cross country in search of provisions. Petlatlan is in the province of Culiacan, and on this account was at peace, although they had several surprises after this.³ The army rested here several days to get provisions. After leaving here they were able to travel more quickly than before, for the 30 leagues of the valley of Culiacan, where they were welcomed back again as people who came with their governor, who had suffered ill treatment.

Chapter 6, of how the general started from Culiacan to give the viceroy an account of the army with which he had been intrusted.

It seemed, indeed, as if the arrival in the valley of Culiacan had ended the labors of this journey, partly because the general was governor there and partly because it was inhabited by Christians. On this account some began to disregard their superiors and the authority which their captains had over them, and some captains even forgot the obedience due to their general. Each one played his own game, so that while the general was marching toward the town, which was still 10 leagues away, many of the men, or most of them, left him in order to rest in the valley, and some even proposed not to follow him. The general understood that he was not strong enough to compel them, although his position as governor gave him fresh authority. He determined to accomplish it by a better method, which was to order all the captains to provide food and meat from the stores of several villages that were under his control as governor. He pretended to be sick, keeping his bed, so that those who had any business with him could speak to him or he with

¹Mota Padilla, cap. xxxiii, 5, p. 166, says that at Sonora . . . ''murió un fulano Temiño, hermano de Baltasar Bañueloe, uno de los quatro mineros de Zacatecas; Luis Hernandez, Domingo Fernandez y otros.''

²Rudo Eneayo, p. 64: "Mago, en lengua Opata [of Sonora], ce un arbol pequeño, mui lozano de verde, y hermoso á la vieta; pero contiene una leche mortal que à corta incision de eu corteza hrota, con la que los Naturales enelen untar sus flechas; y por esto la llaman hierba de la flecha, pero ya pocos lo usan. Sirbe tamhien dicha leche para abrir tumores rebeldes, aunque no lo aconesjara, por en calidad venenoso." This indicates a suphorbiscas. Bandelier (Final Report, pt. i, p. 77) believes that no credit is to be given to the notion that the poison used by the Indians may have been enake poison. The Seri are the only Indians of northern Mexico who in recent times have been reported to use poisoned arrows.

^{**}Ternaux, p. 223: "On parvint ainei à Petatlan, qui dépend de la province de Cullacan. A cette époque, ce village était soumis. Mais quoique depuis il y ait eu plusieurs soulèvements, on y resta quelques jours pour se refaire."

HOPI GRINDING AND PAPER-BREAD MAKING (From photograph of a model in the National Museum)

them more freely, without hindrance or observation, and he kept sending for his particular friends in order to ask them to be sure to speak to the soldiers and encourage them to accompany him back to New Spain, and to tell them that he would request the viceroy, Don Antonio de Mendoza, to show them especial favor, and that he would do so himself for those who might wish to remain in his government. After this had been done, he started with his army at a very bad time, when the rains were beginning, for it was about Saint John's day, at which season it rains continuously. In the uninhabited country which they passed through as far as Compostela there are numerous very dangerous rivers, full of large and fierce alligators. While the army was halting at one of these rivers, a soldier who was crossing from one side to the other was seized, in sight of everybody, and carried off by an alligator without it being possible to help him. The general proceeded, leaving the men who did not want to follow him all along the way, and reached Mexico with less than 100 men. He made his report to the viceroy, Don Antonio de Mendoza, who did not receive him very graciously, although he gave him his discharge. His reputation was gone from this time on. He kept the government of New Galicia, which had been entrusted to him, for only a short time, when the viceroy took it himself, until the arrival of the court, or audiencia, which still governs it. And this was the end of those discoveries and of the expedition which was made to these new lands.1

It now remains for us to describe the way in which to enter the country by a more direct route, although there is never a short cut without hard work. It is always best to find out what those know who have prepared the way, who know what will be needed.2 This can be found elsewhere, and I will now tell where Quivira lies, what direction the army took, and the direction in which Greater India lies, which was what they pretended to be in search of, when the army started thither. Today, since Villalobos has discovered that this part of the coast of the South sea trends toward the west, it is clearly seen and acknowledged that, since we were in the north, we ought to have turned to the west instead of toward the east, as we did. With this, we will leave this subject and will proceed to finish this treatise. since there are several noteworthy things of which I must give an account, which I have left to be treated more extensively in the two following chapters.

^{&#}x27;Gomara, cap. cexiiii: "Quando llego a Mexico traya el oabello muy largo, y la barua trençada, y contaua estrañezas de las tierras, rios, y montañas, q a trauseso. Mucho peso a don Antonio de Mondoça, que se boluiessen, porque auia gastado mas de sesenta mil pesos de oro en la empresa, y aun deuia muchos dellos, y no trayan cosa ninguna de alla, ni muestra de plata, ni de oro, ni de otra riqueza. Muchos quisieron quedarse alla, mas Francisco Vazquez de Coronado, que rico, y rezien casado era con hermosa muger, no quiso, diziendo, que no se podrian sustentar, ni defender, en tan pobre tierra, y tan lexos del secorro. Caminaron mas de nonecientas leguas de largo esta jornada."

²Ternaux, p. 228: "il n'y ait pas de euccès à espérer sane peine; mais il vaut misux que ceux qui voudront tenter l'entreprise, soient informée d'avance des peines et des fatigues qu'ont éprouvées leure prédécesseurs."

Chapter 7, of the adventures of Captain Juan Gallego while he was bringing reenforcements through the revolted country.

One might well have complained when in the last chapter I passed in silence over the exploits of Captain Juan Gallego with his 20 companions. I will relate them in the present chapter, so that in times to come those who read about it or tell of it may have a reliable authority on whom to rely. I am not writing fables, like some of the things which we read about nowadays in the books of chivalry. If it were not that those stories contained enchantments, there are some things which our Spaniards have done in our own day in these parts, in their conquests and encounters with the Indians, which, for deeds worthy of admiration, surpass not only the books already mentioned, but also those which have been written about the twelve peers of France, because, if the deadly strength which the authors of those times attributed to their heroes and the brilliant and resplendent arms with which they adorned them, are fully considered, and compared with the small stature of the men of our time and the few and poor weapons which they have in these parts,1 the remarkable things which our people have undertaken and accomplished with such weapons are more to be wondered at today than those of which the ancients write, and just because, too, they fought with barbarous naked people, as ours have with Indians, among whom there are always men who are brave and valiant and very sure bowmen, for we have seen them pierce the wings while flying, and hit hares while running after them. I have said all this in order to show that some things which we consider fables may be true, because we see greater things every day in our own times, just as in future times people will greatly wonder at the deeds of Don Fernando Cortez, who dared to go into the midst of New Spain with 300 men against the vast number of people in Mexico, and who with 500 Spaniards succeeded in subduing it, and made himself lord over it in two years.

The deeds of Don Pedro de Alvarado in the conquest of Guatemala, and those of Montejo in Tabasco, the conquests of the mainland and of Pern, were all such as to make me remain silent concerning what I now wish to relate; but since I have promised to give an account of what happened on this journey, I want the things I am now going to relate to be known as well as those others of which I have spoken.

The captain Juan Gallego, then, reached the town of Culiacan with a very small force. There he collected as many as he could of those who had escaped from the town of Hearts, or, more correctly, from Suya, which made in all 22 men, and with these he marched through all of the settled country, across which he traveled 200 leagues with the country in a state of war and the people in rebellion, although they had formerly been friendly toward the Spaniards, having encounters with

¹The letters of Mendoza during the early part of his administration in Mexico repeatedly call attention to the lack of arms and ammunition among the Spaniards in the New World.

the enemy almost every day. He always marched with the advance guard, leaving two-thirds of his force behind with the baggage. six or seven Spaniards, and without any of the Indian allies whom he had with him, he forced his way into their villages, killing and destroying and setting them on fire, coming upon the enemy so suddenly and with such quickness and boldness that they did not have a chance to collect or even to do anything at all, until they became so afraid of him that there was not a town which dared wait for him, but they fled before him as from a powerful army; so much so, that for ten days, while he was passing through the settlements, they did not have an hour's rest. He did all this with his seven companions, so that when the rest of the force came up with the baggage there was nothing for them to do except to pillage, since the others had already killed and captured all the people they could lay their hands on and the rest had fled. They did not pause auywhere, so that although the villages ahead of him received some warning, they were upon them so quickly that they did not have a chance to collect. Especially in the region where the town of Hearts had been, he killed and hung a large number of people to punish them for their rebellion. He did not lose a companion during all this, nor was anyone wounded, except one soldier, who was wounded in the eyelid by an Indian who was almost dead, whom he was stripping. weapon broke the skin and, as it was poisoned, he would have had to die if he had not been saved by the quince juice; he lost his eye as it was. These deeds of theirs were such that I know those people will remember them as long as they live, and especially four or five friendly Indians who went with them from Corazones, who thought that they were so wonderful that they held them to be something divine rather than human. If he had not fallen in with our army as he did, they would have reached the country of the Indian called Turk, which they expected to march to, and they would have arrived there without danger on account of their good order and the skill with which he was leading them, and their knowledge and ample practice in war. Several of these men are still in this town of Culiacan, where I am now writing this account and narrative, where they, as well as I and the others who have remained in this province, have never lacked for labor in keeping this country quiet, in capturing rebels, and increasing in poverty and need, and more than ever at the present hour, because the country is poorer and more in debt than ever before.

Chapter 8, which describes some remarkable things that were seen on the plains, with a description of the bulls.

My silence was not without mystery and dissimulation when, in chapter 7 of the second part of this book, I spoke of the plains and of the things of which I will give a detailed account in this chapter, where all these things may be found together; for these things were remarkable and something not seen in other parts. I dare to write

of them because I am writing at a time when many men are still living who saw them and who will vouch for my account. Who could believe that 1,000 horses and 500 of our cows and more than 5,000 rams and ewes and more than 1,500 friendly Indians and servants, in traveling over those plains, would leave no more trace where they had passed than if nothing had been there—nothing—so that it was necessary to make piles of bones and cow dung now and then, so that the rear guard could follow the army. The grass never failed to become erect after it had been trodden down, and, although it was short, it was as fresh and straight as before.

Another thing was a heap of cow bones, a crossbow shot long, or a very little less, almost twice a man's height in places, and some 18 feet or more wide, which was found on the edge of a salt lake in the southern part, and this in a region where there are no people who could have made it. The only explanation of this which could be suggested was that the waves which the north winds must make in the lake had piled up the bones of the cattle which had died in the lake, when the old and weak ones who went into the water were unable to get out. The noticeable thing is the number of cattle that would be necessary to make such a pile of bones.

Now that I wish to describe the appearance of the bulls, it is to be noticed first that there was not one of the horses that did not take flight when he saw them first, for they have a narrow, short face, the brow two palms across from eye to eye, the eyes sticking out at the side, so that, when they are running, they can see who is following them. They have very long beards, like goats, and when they are running they throw their heads back with the beard dragging on the ground. There is a sort of girdle round the middle of the body.2 The hair is very woolly, like a sheep's, very fine, and in front of the girdle the hair is very long and rough like a lion's. They have a great hump, larger than a camel's. The horns are short and thick, so that they are not seen much above the hair. In May they change the hair in the middle of the body for a down, which makes perfect lions of them. They rub against the small trees in the little ravines to shed their hair, and they continue this until only the down is left, as a snake changes his skin. They have a short tail, with a bunch of hair at the end. When they run, they carry it erect like a scorpion. It is worth noticing that the little calves are red and just like ours, but they change their color and appearance with time and age.

Another strange thing was that all the bulls that were killed had their left ears slit, although these were whole when young. The reason for this was a puzzle that could not be guessed. The wool ought to

¹ Ternaux, p. 236: "l'ou trouva sur le bord oriental d'un des lacs salés qui sont vers le sud, un endroit qui avait environ une demi-portée de mousquet de longuour, et qui était entièrement couvort d'os de bisons jusqu'à la hauteur de deux toises sur trois de large, ce qui est surprenant dans uu pays désert, et où personne n'aurait pu ressembler ces os."

²Compare the Spanish. Ternaux, p. 237: "Ils ont sur la partie antérieure du corps un poil frisé semblable à la laine de moutone, il est très-fin sur la croupe, et hese comme la crinière du lion."

HOPI BASKET MAKER
(From photograph of a model in the Nationel Museum)

make good cloth on account of its fineness, although the color is not good, because it is the color of buriel.¹

Another thing worth noticing is that the bulls traveled without cows in such large numbers that nobody could have counted them, and so far away from the cows that it was more than 40 leagues from where we began to see the bulls to the place where we began to see the cows. The country they traveled over was so level and smooth that if one looked at them the sky could be seen between their legs, so that if some of them were at a distance they looked like smooth trunked pines whose tops joined, and if there was only one bull it looked as if there were four pines. When one was near them, it was impossible to see the ground on the other side of them. The reason for all this was that the country seemed as round as if a man should imagine himself in a three-pint measure, and could see the sky at the edge of it, about a crossbow shot from him, and even if a man only lay down on his back he lost sight of the ground.²

Fray Marcos heard about these animals when he was in southern Arizona, on his way toward Cibola-Zuñi: "Aquí . . . me truxeron un enero, tanto y medio mayor que de una gran vaca, y me dixeron ques de un animal, que tiene solo un enerno en la frente y queste cuerno es corbo hácia los pechos, y que de allí sale una punta derecha, en la cual dicen que tiene tanta fuerza, que ninguna cosa, por recia que sea, dexa de romper, si topa con ella; y dicen que hay muchos animales destos en aquella tierra; la color del cuero es á manera de cabron y el pelo tan largo como el dedo."—Pacheco y Cardenas, Documentos de Indias, vol. iii, p. 341.

Gomara, cap. cexv, gives the following description to accompany his picture of these cows (plate Lv, herein): "Son aquellos bneyes del tamaño, y color, que nuestros turos, pero mode tan grandes cuernos. Tienen vna gran giba sobre la cruz, y mas pelo de medio adelante, que de medio atras, y es lana. Tienen como clines sobre el espinazo, y mucho pelo, y muy largo de las rodillas abaxo. Cuelgan es por la fronte grandes gnadejas, y parece que tienen baruas, seguu los muchos pelos del gargnero, y varrillas. Tienen la cola muy larga los machos, y con vn fineco grande al cabo: assi que algo tienen de leon, y algo de camello. Hieren con los cuernos, corren, alcançan, y matan vn canallo, quando ellus se embrauecen, y enojan: finalmente es animal feo y fiero de rostro, y cuerpp. Huyê de los cauallos por su mala catadura, o por nunca los auer visto. No tienen sus dueños otra riqueza, ni hazienda, dellos comen, heuen, visten, calçan, y hazen mnchase cosas de los cueros, cassa, calçado, vestido y sogas: delos huessos, punçones: de los neruina, y peloe, hilo: de los cuernos, buches, y hexigas, vasos: de las boñigas, lumbre: y de las terneras, odres, en que traeu y tienen agua: bazen en fin tantas cosas dellos quantas han menester, o quantas las bastan para su binienda. Ay tambien otros animales, tan grandes como cavallos, que por tener cuernos, y lans fiua, los llaman carneros, y dizen, que cada cuerno pesa dos arrouas. Ay tambien grandes perros, que lidian con vn toro, y que lleusn dos arrouas de carga sobre salmas, quando vã a caça, o quando se mudan con el ganado, y hato."

Mota Padilla, cap. xxxiii, p. 164, says: "son satas vacas memores que las nuestras; su lana menuda y mas fina que la merina; por encima un poco morens, y entre si un pardillo agraciado, á la parte de atras ses la lana mass menuda; y de alli para la cabeza, crian unos guedejones grandes no tan finos; tienen cuernos pequeños, y en todo lo demas son de la heohura de las nuestras, aunque mas cenceñas: los toros son mayores, y sus pieles se curten dejándoles la lana, y eirven, por an snavidad, de mullidas camas; no se vió becerrilla alguna, y puede stribnires, ó á los muchos lobos que hay entre ellas, ó á tener otros parajes mas segnros en que queden las vacas con sus crias, y deben de mudarse por temporadas, ó porque falten las agnas de aquellas lagunas, ó porque conforme el sol se retira, les dañe la mutacion del temperamento, y por eso se advierten en aquellos llanos, trillados caminos ó veredas por donde entran y salen, y al mismo movimiento de las vacas, se mueven cnadrillas de indios. . . . y se dijo ser desabrida la carne de la bembra, y es providencia del Altísimo, para que los indios maten los machos y resorven las bembras para el multiplico."

^{&#}x27;The kereey, or coarse woolen cloth out of which the habits of the Franciscan friars were made. Hence the name, grey friars.

^{&#}x27;The earliest description of the American buffalo by a European is in Caheza de Vaca's Naufragios, fol. xxvii verso (ed. 1555): "Alcançã aqui vacas y yo las he visto tres vezes, y comido dellas: y pareaceme que seran del tamaño de las de España: tiene los cuernos paqueños como moriscas, y el pelo muy largo merino como vna hernis, vnas son pardillas y otras negras: y a mi parescer tieneu mejor y mas gruessa carne que de las de aca. De las que no son grandes bazen los indios mâtas para cubrirse, y de las mayores hazeu çapatos y rodelss: estas vienen de hazia el norte. . . mas de quatrociétas leguas: y en todo este camino por los valles por donde ellas viene baxan las gentes que por alli habitan y se mantieuen dellas, y meten en la tierra grande contidad de cueros."

I have not written about other things which were seen nor made any mention of them, because they were not of so much importance, although it does not seem right for me to remain silent concerning the fact that they venerate the sign of the cross in the region where the settlements have high houses. For at a spring which was in the plain near Acuco they had a cross two palms high and as thick as a finger, made of wood with a square twig for its crosspiece, and many little sticks decorated with feathers around it, and numerous withered flowers, which were the offerings. In a graveyard outside the village at Tutahaco there appeared to have been a recent burial. Near the head there was another cross made of two little sticks tied with cotton thread, and dry withered flowers. It certainly seems to me that in some way they must have received some light from the cross of Our Redeemer, Christ, and it may have come by way of India, from whence they proceeded.

Chapter 9, which treats of the direction which the army took, and of how another more direct way might be found, if anyone was to return to that country.

I very much wish that I possessed some knowledge of cosmography or geography, so as to render what I wish to say intelligible, and so that I could reckon up or measure the advantage those people who might go in search of that country would have if they went directly through the center of the country, instead of following the road the army took. However, with the help of the favor of the Lord, I will state it as well as I can, making it as plain as possible.

It is, I think, already understood that the Portuguese, Campo, was the soldier who escaped when Friar Juan de Padilla was killed at Quivira, and that he finally reached New Spain from Panuco, having traveled across the plains country until he came to cross the North Sea mountain chain, keeping the country that Don Hernando de Soto discovered all the time on his left hand, since he did not see the river of the Holy Spirit (Espiritu Santo) at all. After he had crossed the North Sea mountains, he found that he was in Panuco, so that if he had not tried to go to the North sea, he would have come out in the

¹Scattored through the papers of Dr J. Walter Fewkes on the Zuñi and Tusayan Indiane will be found many descriptions of the pahoe or prayer sticks and other forme used as offerings at the shrines, together with exact accounts of the manner of making the offerings.

² The northeastern province of New Spaid.

³The conception of the great inland plain stretching between the great lakes at the head of the St Lawrence and the Gulf of Mexico came to cosmographers very elowly. Almost all of the early maps show a dieposition to carry the mountains which follow the Atlantic coast along the Gulf coast as far as Texas, a result, doubtless, of the fact that all the expeditions which started inland from Florida found mountains. Coronado's journey to Quivira added but little to the detailed geographical knowledge of America. The name reached Europe, and it is found on the maps, along the fortieth parallel, almost everywhere from the Pacific coast to the neighborhood of a western tributary to the St Lawrence system. See the maps reproduced herein. Castañeda could have aided them considerably, but the map makers did not know of his book.

neighborhood of the border land, or the country of the Sacatecas, of which we now have some knowledge.

This way would be somewhat better and more direct for anyone going back there in search of Quivira, since some of those who came with the Portuguese are still in New Spain to serve as guides. Nevertheless, I think it would be best to go through the country of the Guachichules,2 keeping near the South Sea mountains all the time, for there are more settlements and a food supply, for it would be suicide to launch out on to the plains country, because it is so vast and is barren of anything to eat, although, it is true, there would not be much need of this after coming to the cows. This is only when one goes in search of Quivira, and of the villages which were described by the Indian called Turk, for the army of Francisco Vazquez Coronado went the very farthest way round to get there, since they started from Mexico and went 110 leagues to the west, and then 100 leagues to the northeast, and 250 to the north,3 and all this brought them as far as the ravines where the cows were, and after traveling 850 leagues they were not more than 400 leagues distant from Mexico by a direct route. If one desires to go to the country of Tiguex, so as to turn from there toward the west in search of the country of India, he ought to follow the road taken by the army, for there is no other, even if one wished to go by a different way, because the arm of the sea which reaches into this coast toward the north does not leave room for any. But what might be done is to have a fleet and cross this gulf and disembark in the neighborhood of the Island of Negroes 4 and enter the country from there, crossing the mountain chains in search of the country from which the people at Tiguex came, or other peoples of the same sort. As for entering from the country of Florida and from the North sea, it has already been observed that the many expeditions which have been undertaken from that side have been unfortunate and not very successful, because that part of the country is full of bogs and poisonous fruits, barren, and the very worst country that is warmed by the sun. But they might disembark after passing the river of the Holy Spirit, as Don Hernando de Soto did. Nevertheless, despite the fact that I underwent much labor, I still think that the way I went to that country is the best. There ought to be river courses, because the necessary supplies can be carried on these more easily in

¹Captain John Stevens' Dictionary says that this is "a northern province of North America, rich in silver mines, but ill provided with water, grain, and other substances; yet by reason of the mines there are seven or eight Spanish towns in it." Zacatecas is now one of the central states of the Mexican confederation, being south of Coshuila and southeast of Durango.

²Ternaux, p. 242, miscopied it Quachichiles.

²Ternaux, p. 243, reads: "pnis pendant six cent oinquante vers le nord, . . . De sorte qu'après avoir fait plus de huit cent cinquante lieues." . . . The substitution of six for two may possibly give a number which is nearer the actual distance traversed, but the fact is quite unimportant. The impression which the trip left ou Castaūeda is what should interest the historian or the reader.

^{&#}x27;The dictionary of Domingnez says: 'Isla de negros; ó isla del Almirantazgo, en el grande Océano equinoccial; grande isla de la América del Norte, cobre la costa oeste.' Apparently the location of this island gradually drifted westward with the increase of geographical knowledge, until it was finally located in the Philippine group.

large quantities. Horses are the most necessary things in the new countries, and they frighten the enemy most. . . Artillery is also much feared by those who do not know how to use it. A piece of heavy artillery would be very good for settlements like those which Francisco Vazquez Coronado discovered, in order to knock them down, because he had nothing but some small machines for slinging and nobody skillful enough to make a catapult or some other machine which would frighten them, which is very necessary.

I say, then, that with what we now know about the trend of the coast of the South sea, which has been followed by the ships which explored the western part, and what is known of the North sea toward Norway, the coast of which extends up from Florida, those who now go to discover the country which Francisco Vazquez entered, and reach the country of Cibola or of Tiguex, will know the direction in which they ought to go in order to discover the true direction of the country which the Marquis of the Valley, Dou Hernando Cortes, tried to find, following the direction of the gulf of the Firebrand (Tizon) river. This will suffice for the conclusion of our narrative. Everything else rests on the powerful Lord of all things, God Omnipotent, who knows how and when these lands will be discovered and for whom He has guarded this good fortune.

Laus Deo.

Finished copying, Saturday the 26th of October, 1596, in Seville.

PUEBLO POTTERY MAKING (From photograph of a model in the National Museum)

TRANSLATION OF THE LETTER FROM MENDOZA TO THE KING, APRIL 17, 1540.1

S. C. C. M.:

I wrote to Your Majesty from Compostela the last of February, giving you an account of my arrival there and of the departure of Francisco Vazquez with the force which I sent to pacify and settle in the newly discovered country, and of how the warden, Lope de Samaniego, was going as army master, both because he was a responsible person and a very good Christian, and because he has had experience in matters of this sort; as Your Majesty had desired to know. And the news which I have received since then is to the effect that after they had passed the uninhabited region of Culuacau and were approaching Chiametla, the warden went off with some horsemen to find provisions, and one of the soldiers who was with him, who had strayed from the force, called out that they were killing him. The warden hastened to his assistance, and they wounded him in the eye with an arrow, from which he died. In regard to the fortress,2 besides the fact that it is badly built and going to pieces, it seems to me that the cost of it is excessive, and that Your Majesty could do without the most of it, because there is one man who takes charge of the munitions and artillery, and an armorer to repair it, and a gunner, and as this is the way it was under the audiencia, before the fortresses were made conformable to what I have written to Your Majesty, we can get along without the rest, because that fortress was built on account of the brigantines, and not for any other purpose.3 And as the lagoon is so dry that it can do no good in this way for the present, I think that, for this reason, the cost is superfluous. I believe that it will have fallen in before a reply can come from Your Majesty.

Some days ago I wrote to Your Majesty that I had ordered Melchior Diaz, who was in the town of San Miguel de Culuacan, to take some horsemen and see if the account given by the father, Friar Marcos, agreed with what he could discover. He set out from Culuacan with fifteen horsemen, the 17th of November last. The 20th of this present

¹From the Spanish text in Pacheco y Cardenas, Documentos de Indias, vol. ii, p. 356. The letter mentioned in the opening sentence is not known to exist.

²Presumably the fortress of which Samaniego was warden.

²Buckingham Smith a Florida gives many documents relating to the damage done by French brigantines to the Spanish West Indies during 1540-41.

March I received a letter from him, which he sent me by Juan de Zaidyvar and three other horsemen. In this he says that after he left Culuacan and crossed the river of Petatlan he was everywhere very well received by the Indians. The way he did was to send a cross to the place where he was going to stop, because this was a sign which the Indians received with deep veneration, making a house out of mats in which to place it, and somewhat away from this they made a lodging for the Spaniards, and drove stakes where they could tie the horses, and supplied fodder for them, and abundance of corn wherever they had it. They say that they suffered from hunger in many places, because it had been a bad year. After going 100 leagues from Culnacan, he began to find the country cold, with severe frosts, and the farther he went on the colder it became, until he reached a point where some Indians whom he had with him were frozen, and two Spaniards were in great danger. Seeing this, he decided not to go any farther until the winter was over, and to send back, by those whom I mentioned, an account of what he had learned concerning Cibola and the country beyond, which is as follows, taken literally from his letter:

"I have given Your Lordship an account of what happened to me along the way; and seeing that it is impossible to cross the uninhabited region which stretches from here to Cibola, on account of the heavy snows and the cold, I will give Your Lordship an account of what I have learned about Cibola, which I have ascertained by asking many persons who have been there fifteen and twenty years; and I have secured this in many different ways, taking some Indians together and others separately, and on comparison they all seem to agree in what they say. After crossing this large wilderness, there are seven places, being a short day's march from one to another, all of which are together called Cibola. The houses are of stone and mud, coarsely worked. They are made in this way: One large wall, and at each end of this wall some rooms are built, partitioned off 20 feet square, according to the description they give, which are planked with square beams. Most of the houses are reached from the flat roofs, using their ladders to go to the streets. The houses have three and four stories. They declare that there are few having two stories. The stories are mostly half as high again as a man, except the first one, which is low, and only a little more than a man's height. One ladder is used to communicate with ten or twelve houses together. They make use of the low ones and live in the highest ones. In the lowest ones of all they have some loopholes made sideways, as in the fortresses of Spain. The Indians say that when these people are attacked, they station themselves in their houses and fight from there; and that when they go to make war, they carry shields and wear leather jackets, which are made of cows' hide, colored, and that they fight with arrows and with a sort of stone maul and with some other weapons made of sticks, which I have not been able to make out. They eat human flesh, and they keep those whom they capture in war as slaves. There are many fowls in the

country, tame. They have much corn and beans and melons [squashes]. In their houses they keep some hairy animals, like the large Spanish hounds, which they shear, and they make long colored wigs from the hair, like this one which I send to Your Lordship, which they wear, and they also put this same stuff in the cloth which they make.\(^1\) The men are of small stature [plate LXII]; the women are light colored and of good appearance, and they wear shirts or chemises which reach down to their feet. They wear their hair on each side done up in a sort of twist [plate LXIII], which leaves the ears outside, in which they hang many turquoises, as well as on their necks and on the wrists of their arms. The clothing of the men is a cloak, and over this the skin of a cow, like the one which Cabeza de Vaca and Dorantes brought, which Your Lordship saw; they wear caps\(^2\) on their heads; in summer they wear shoes made of painted or colored skin, and high buskins in winter.\(^3\)

They were also unable to tell me of any metal, nor did they say that they had it. They have turquoises in quantity, although not so many as the father provincial said. They have some little stone crystals, like this which I send to Your Lordship, of which Your Lordship has seen many here in New Spain. They cultivate the ground in the same way as in New Spain. They carry things on their heads, as in Mexico.

¹In hie paper on the Humau Bonee of the Hemenway Collection (Memoirs of the National Academy of Sciences, vi., p. 156 et eeq.), Dr Waehington Matthews discusses the poseible former existence of a variety of the llama in certain parts of the southwest.

The headbands are doubtless here referred to.

²The Spanish text for the foregoing paragraph is as follows: "Salidos deste despublado grande, eetán eiete lugares y habrá una jornada pequeña del nuo al otro, á los quales todos juntos llaman Civola; tienen las casas de piedra y barro, toscamente labradas, son desta manera hechas: una pared larga y desta pared á un cabo y á otro salen unas cámaras atajadas de veinte piés en cuadra, segnnd eeñalan, las cuales eetán maderadas de vigas por labrar; las más casas ee mandan por las azoteas con sue escaleras á las callee; enn las casae de tres y de cuatro altos; afirman haber pocas de doe altoe, los altos enn demás de estado y medio en alto, ecebto el primero quee bajo, que no terná eino algo más que un estado; mandánse diez ó doce caeae juntas por una escalera, de los bajos se sirven y en los más altos habitan; en el más bajo de todos tienen uuas sasteras hecbas al soslayo como en fortalezas en España. Dicen los indios que cnando les vienen á dar guerra, que se meten en sue caeas todoe y de allí pelean, y que cuando ellos van á hacer guerra, que llevan rodelas y unas cueras veetidas que son de vacas de colores, y que pelean con flechae y con unas macetas de piedra y con otras armae de palo que no be podido entender. Comen carne humana y los que prenden en la guerra tiénenloe por esclavos. Hay muchas gallinas en la tierra, mansas, tienen mucho maiz y frisoles y melones, tienen en sus casas unne animales bedijudos como grandes podencos de Castilla, los quales tresquilan, y del pelo hacen cabelleras de colores que se ponen, como esa que envio á V. S., y tambien en la ropa que hacen echan de lo miemo. Los hombres son de poqueña estatura; las mujeres son blancas y de buenos gestos, andan vestidas con nnas camisas que les llegan haeta loe piés, y loe cabellos parténselos á manera de lados con ciertas vueltas, que les quedan las orejas de fuera, en las cuales se cuelgan muchas turquesas y al cuello y en las muñecas de los brazos. El veetido de los hombres son mantas y encima eneros de vaca, como el que V. S. veria que llevó Cabeza de Vaca y Dorantee; en las cabezas ee pouen unas tocas; traen en verano zapatos de cuero pintados ó de color, y en el invierno borceguies altos.

[&]quot;De la misma manera, no me saben dar razon de metal ninguno, ni dicen que lo tengan; turquesas tienen en cantidad, aunque no tantas como el padre provincial dice; tienen unas pedrezuelas de christal como esa que envio á V. S., de las cuales V. S. habia visto hartas en esa Nueva España; labran las tierras á uso de la Nueva España; cárganse en la cabeza como en México; los hombres tejen la ropa ó hilan el algodon; comen sal de una laguna questá á dos jornadas de la provincia de Civola. Los indios bacen sus bailes y cantos con unas flautas que tienen sus puntos do ponen los dedos, haceu muchos cones, cantan juntamente con los que tañen, y los que cantan dan palmas á nuestro mado. Aún indio de los que llevó Estéban el Negro, questuvo allá cautivo, le ví tañer, que selo mostraron allá. y otros cantaban como digo, aunque no muy desenvueltos; dicen que se juntan cinco ó seis á tañer, y que son las flautas unas mayores que otras."

The men weave cloth and spin cotton. They have salt from a marshy lake, which is two days from the province of Cibola.1 The Indians have their dances and songs, with some flutes which have holes on which to put the fingers. They make much noise. They sing in unison with those who play, and those who sing clap their hands in our fashion. One of the Indians that accompanied the negro Esteban, who had been a captive there, saw the playing as they practiced it, and others singing as I have said, although not very vigorously. They say that five or six play together, and that some of the flutes are better than others.2 They say the country is good for corn and beans, and that they do not have any fruit trees, nor do they know what such a thing is.3 They have very good mountains. The country lacks water. They do not raise cotton, but bring it from Totonteac.4 They eat out of flat bowls, like the Mexicans. They raise considerable corn and beans and other similar things.5 They do not know what sea fish is, nor have they ever heard of it. I have not obtained any information about the cows, except that these are found beyond the province of Cibola. There is a great abundance of wild goats, of the color of bay horses; there are many of these here where I am, and although I have asked the Indians if those are like these, they tell me no. Of the seven settlements, they describe three of them as very large; four not so big. They describe them, as I understand, to be about three crossbow shots square for each place, and from what the Indians say, and their descriptions of the houses and their size, and as these are close together, and considering that there are people in each house, it ought to make a large multitude. Totonteac is declared to be seven short days from the province of Cibola, and of the same sort of houses and people, and they say that cotton grows there. I doubt this, because they tell me that it is a cold country. They say that there are twelve villages, every one of which is larger than the largest at Cibola. They also tell me that there is a village which is one day from Cibola, and that the two are at war.6 They have the same sort of houses and people and customs. They declare this to be greater than any of those described; I take it that there is a great multitude of people there. They are very well known, on account of having these houses and abundance of food and turquoises. I have not been able to learn more than what I have

The same salt lake from which the Zuñie obtain their salt supply today.

Compare with this hearest description of something almost unknown to the Spaniards, the thoroughly scientific descriptions of the Hopi dances and ceremonials recorded by Dr J. Walter Fewkes.

⁵The peaches, watermelons, cantaloupes, and grapes, now so extensively cultivated by the Pueblos,

were introduced early in the seventeenth century by the Spanish missionaries.

⁴At first glance it seems somewhat strange that although Zuni is considerably more than 100 miles south of Totonteac, or Tusayan, the people of the former villages did not cultivate cotton, but in this I am reminded by Mr Hodge that part of the Tusayan people are undoubtedly of southern origin and that in all probability they introduced cotton into that group of villages. The Pimas raised cotton as late as 1850. None of the Pueblos now cultivate the plant, the introduction of cheap fabrice by tradere having doubtless brought the industry to an end. See page 574.

[&]quot;Y otrae aimillae como chia" is the Spanish text.

Doubtless the pueblo of Marata (Makyata) mentioned by Marcos de Niza. This village was aituated near-the-salt-lake and had been deatroyed by the Zuñia some years before Niza visited New Mexico.

Mont 20 or 25 miles Al



PUEBLO SPINNING AND WEAVING (From photograph of a model in the National Museum)

related, although, as I have said, I have had with me Indians who have lived there fifteen and twenty years.

"The death of Esteban the negro took place in the way the father, Friar Marcos, described it to your lordship, and so I do not make a report of it here, except that the people at Cibola sent word to those of this village and in its neighborhood that if any Christians should come, they ought not to consider them as anything peculiar, and ought to kill them, because they were mortal—saying that they had learned this because they kept the bones of the one who had come there; and that, if they did not dare to do this, they should send word so that those (at Cibola) could come and do it. I can very easily believe that all this has taken place, and that there has been some communication between these places, because of the coolness with which they received us and the sour faces they have shown us."

Melchior Diaz says that the people whom he found along the way do not have any settlements at all, except in one valley which is 150 leagues from Culuacan, which is well settled and has houses with lofts, and that there are many people along the way, but that they are not good for anything except to make them Christians, as if this was of small account. May Your Majesty remember to provide for the service of God, and keep in mind the deaths and the loss of life and of provinces which has taken place in these Indies. And, moreover, up to this present day none of the things Your Majesty has commanded, which have been very holy and good, have been attended to, nor priests provided, either for that country or for this. For I assure Your Majesty that there is no trace of Christianity where they have not yet arrived, neither little nor much, and that the poor people are ready to receive the priests and come to them even when they flee from us like deer in the mountains. And I state this because I am an eyewitness, and I have seen it clearly during this trip. I have importuned Your Majesty for friars, and yet again I can not cease doing it much more, because unless this be done I can not accomplish that which I am bound to do.

After I reach Mexico, I will give Your Majesty an account of everything concerning these provinces, for while I should like to do it today, I can not, because I am very weak from a slow fever which I caught in Colima, which attacked me very severely, although it did not last more than six days. It has pleased Our Lord to make me well already, and I have traveled here to Jacona, where I am.

May Our Lord protect the Holy Catholic Cæsarian person of Your Majesty and aggrandize it with increase of better kingdoms and lordships, as we your servants desire.

From Jacona, April 17, 1540.

S. C. C. M.

Your Holy Majesty's humble servant, who salutes your royal feet and hands,

D. ANTONIO DE MENDOZA.

TRANSLATION OF THE LETTER FROM CORONADO TO MENDOZA, AUGUST 3, 1540.

THE ACCOUNT GIVEN BY FRANCISCO VAZQUEZ DE CORONADO, CAPTAIN-GENERAL OF THE FORCE WHICH WAS SENT IN THE NAME OF HIS MAJESTY TO THE NEWLY DISCOVERED COUNTRY, OF WHAT HAPPENED TO THE EXPEDITION AFTER APRIL 22 OF THE YEAR MDXL, WHEN HE STARTED FORWARD FROM CULIACAN, AND OF WHAT HE FOUND IN THE COUNTRY THROUGH WHICH HE PASSED.

Francisco Vazquez starts from Culiacan with his army, and after suffering various inconveniences on account of the badness of the way, reaches the Valley of Hearts, where he failed to find any corn, to procure which he sends to the valley called Señora. He receives an account of the important Valley of Hearts and of the people there, and of some lands lying along that coast.

On the 22d of the month of April last, I set out from the province of Culiacau with a part of the army, having made the arrangements of which I wrote to Your Lordship. Judging by the outcome, I feel sure that it was fortunate that I did not start the whole of the army on this undertaking, because the labors have been so very great and the lack of food such that I do not believe this undertaking could have been completed before the end of this year, and that there would be a great loss of life if it should be accomplished. For, as I wrote to Your Lordship, I spent eighty days in traveling to Culiacan, during which time I and the gentlemen of my company, who were horsemen, carried on our backs and on our horses a little food, in such wise that after leaving this place none of us carried any necessary effects weighing more than a pound. For all this, and although we took all possible care and forethought of the small supply of provisions which we carried, it gave out, And this is not to be wondered at, because the road is rough and long. and what with our harquebuses, which had to be carried up the mountains and hills and in the passage of the rivers, the greater part of the

¹Tranelated from the Italian vereion, in Ramueio's Viaggi, vol. iii, fol. 359 (ed. 1556). There is another English translation in Hakluyt's Voyages, vol. iii, p. 373 (ed. 1600). Hakluyt's translation is reprinted in Old South Leaflet, general series, No. 20. Mr Irving Babbitt, of the French department in Harvard University, has assisted in correcting some of the errors and omissions in Hakluyt's version. The proper names, excepting such as are properly translated, are spelled as in the Italian text.

²This etatement is prohably not correct. It may be due to a blunder by Ramnsio in translating from the original text. See note on page 382. Eighty days (see pp. 564, 572) would be nearly the time which Coronado probably spent on the journey from Culiacan to Cibola, and this interpretation would render the rest of the sentence much more intelligible.

corn was lost. And since I send Your Lordship a drawing of this route, I will say no more about it here.

Thirty leagues before reaching the place which the father provincial spoke so well of in his report, I sent Melchior Diaz forward with fifteen horsemen, ordering him to make but one day's journey out of two, so that he could examine everything there before I arrived. He traveled through some very rough mountains for four days, and did not find anything to live on, nor people, nor information about anything, except that he found two or three poor villages, with twenty or thirty huts apiece. From the people here he learned that there was nothing to be found in the country beyond except the mountains, which continued very rough. entirely uninhabited by people. And, because this was labor lost, I did not want to send Your Lordship an account of it. The whole company felt disturbed at this, that a thing so much praised, and about which the father had said so many things, should be found so very different; and they began to think that all the rest would be of the same sort. When I noticed this, I tried to encourage them as well as I could, telling them that Your Lordship had always thought that this part of the trip would be a waste of effort, and that we ought to devote our attention to those Seven Cities and the other provinces about which we had information—that these should be the end of our enterprise. resolution and purpose, we all marched cheerfully along a very bad way. where it was impossible to pass without making a new road or repairing the one that was there, which troubled the soldiers not a little, considering that everything which the friar had said was found to be quite the reverse; because, among other things which the father had said and declared, he said that the way would be plain and good, and that there would be only one small hill of about half a league. And the truth is. that there are mountains where, however well the path might be fixed, they could not be crossed without there being great danger of the horses falling over them. And it was so bad that a large number of the animals which Your Lordship sent as provision for the army were lost along this part of the way, on account of the roughness of the rocks. lambs and wethers lost their hoofs along the way, and I left the greater part of those which I brought from Culiacan at the river of Lachimi,2 because they were unable to travel, and so that they might proceed more slowly. Four horsemen remained with them, who have just arrived. They have not brought more than 24 lambs and 4 wethers; the rest died from the toil, although they did not travel more than two leagues daily. I reached the Valley of Hearts at last, on the 26th day of the month of May, and rested there a number of days. Between Culiacan and this place I could sustain myself only by means of a large supply of corn bread, because I had to leave all the corn, as it was not yet ripe. In this Valley of Hearts we found more people than in any part of the country

¹The valley into which Friar Marcos did not dare to onter. See the Historical Introduction, p. 362. ²Doubtless the Yaquim or Yaqui river.

which we had left behind, and a large extent of tilled ground. There was no corn for food among them, but as I heard that there was some in another valley called Señora, which I did not wish to disturb by force, I sent Melchior Diaz with goods to exchange for it, so as to give this to the friendly Indians whom we brought with us, and to some who had lost their animals along the way and had not been able to carry the food which they had taken from Culiacan. By the favor of Our Lord, some little corn was obtained by this trading, which relieved the friendly Indians and some Spaniards. Ten or twelve of the horses had died of overwork by the time that we reached this Valley of Hearts, because they were unable to stand the strain of carrying heavy burdens and eating little. Some of our negroes and some of the Indians also died here, which was not a slight loss for the rest of the expedition. They told me that the Valley of Hearts is a long five-days' journey from the western sea. I sent to summon Indians from the coast in order to learn about their condition, and while I was waiting for these the horses rested. I stayed there four days, during which the Indians came from the sea, who told me that there were seven or eight islands two days' journey from that seacoast, directly opposite, well populated with people, but poorly supplied with food, and the people were savages. They told me they had seen a ship pass not very far from the land. I do not know whether to think that it was the one which was sent to discover the country, or perhaps some Portuguese.2

They come to Chichilticale; after having taken two days' rest, they enter a country containing very little food and hard to travel for 30 leagues, beyond which the country becomes pleasant, and there is a river called the River of the Flax (del Lino); they fight against the Indians, being attacked by these; and having by their victory secured the city, they relieve themselves of the pangs of their hunger.

I set out from the Hearts and kept near the seacoast as well as I could judge, but in fact I found myself continually farther off, so that when I reached Chichilticale I found that I was fifteen days' journey distant from the sea,3 although the father provincial had said that it was only 5 leagues distant and that he had seen it. We all became very distrustful, and felt great anxiety and dismay to see that everything was the reverse of what he had told Your Lordship. The Indians of Chichilticale say that when they go to the sea for fish, or for anything else that they need, they go across the country, and that it takes them

¹These were doubtless the Seri, of Yuman stook, who occupied a strip of the Gulf coast between latitude 28° and 29° and the islands Angel de la Gusrdia and Tiburon. The latter island, as well as the coast of the adjacent mainland, is still inhabited by this tribe.

^{&#}x27;As Indian news goes, there is no reason why this may not have been one of Ullos's ships, which sailed along this coast during the previous summer. It can hardly have been a ship of Alarcon's fleet.

^{*}Ramusio: "mi ritrousuo lunge dal mare quindici giornate." Hakluyt (ed. 1600): "I found my selfe teune dayes iourney from the Ses."

THE TEWA PUEBLO OF P'O-WHO-GI OR SAN ILDEFONSO

ten days; and this information which I have received from the Indians appears to me to be true. The sea turns toward the west directly opposite the Hearts for 10 or 12 leagues, where I learned that the ships of Your Lordship had been seen, which had gone in search of the port of Chichilticale, which the father said was on the thirty-fifth degree. God knows what I have suffered, because I fear that they may have met with some mishap. If they follow the coast, as they said they would, as long as the food lasts which they took with them, of which I left them a supply in Culiacan, and if they have not been overtaken by some misfortune. I maintain my trust in God that they have already discovered something good, for which the delay which they have made may be pardoned. I rested for two days at Chichilticale, and there was good reason for staying longer, because we found that the horses were becoming so tired; but there was no chance to rest longer, because the food was giving out. I entered the borders of the wilderness region on Saint John's eve, and, for a change from our past labors, we found no grass during the first days, but a worse way through mountains and more dangerous passages than we had experienced previously. The horses were so tired that they were not equal to it, so that in this last desert we lost more horses than before; and some Indian allies and a Spaniard called Spinosa, besides two negroes, died from eating some herbs because the food had given out. I sent the army-master, Don Garcia Lopez de Cardenas, with 15 horsemen, a day's march ahead of me, in order to explore the country and prepare the way, which he accomplished like the man that he is, and agreeably to the confidence which Your Lordship has had in him. I am the more certain that he did so, because, as I have said, the way is very bad for at least 30 leagues and more, through impassable mountains. But when we had passed these 30 leagues, we found fresh rivers and grass like that of Castile, and especially one sort like what we call Scaramoio; many nut and mulberry trees, but the leaves of the nut trees are different from those of Spain. There was a considerable amount of flax near the banks of one river, which was called on this account El Rio del Liuo. No Indians were seen during the first day's march, after which four Indians came out with signs of peace, saying that they had been sent to that desert place to say that we were welcome, and that ou the next day the tribe would provide the whole force with food. The army-master gave them a cross, telling them to say to the people in their city that they need not fear, and that they should have their people stay in their own houses, because I was coming in the name of His Majesty to defend and help them. After this was done, Ferrando Alvarado came back to tell me that some Indians had met him peaceably, and that two of them were with the army-master waiting for me. I went to them forthwith and gave them some paternosters and some little cloaks, telling them to return to their city and say to the people there that they could stay quietly in their houses and that they need not fear. After this I ordered

the army master to go and see if there were any bad passages which the Indians might be able to defend, and to seize and hold any such until the next day, when I would come up. He went, and found a very bad place in our way where we might have received much harm. He immediately established himself there with the force which he was conducting. The Indians came that very night to occupy that place so as to defend it, and finding it taken, they assaulted our men. According to what I have been told, they attacked like valiant men, although in the end they had to retreat in flight, because the army-master was on the watch and kept his men in good order. The Indians sounded a little trumpet as a sign of retreat, and did not do any injury to the Spaniards. The army-master sent me notice of this the same night, so that on the next day I started with as good order as I could, for we were in such great need of food that I thought we should all die of hunger if we continued to be without provisions for another day, especially the Indians, since altogether we did not have two bushels of corn, and so I was obliged to hasten forward without delay. The Indians lighted their fires from point to point, and these were answered from a distance with as good understanding as we could have shown. Thus notice was given concerning how we went and where we had arrived. As soon as I came within sight of this city, I sent the army-master, Don Garcia Lopez, Friar Daniel and Friar Luis, and Ferrando Vermizzo, with some horsemen, a little way ahead, so that they might find the Indians and tell them that we were not coming to do them any harm, but to defend them in the name of our lord the Emperor. The summons, in the form which His Majesty commanded in his instructions, was made intelligible to the people of the country by an interpreter. But they, being a proud people, were little affected, because it seemed to them that we were few in number, and that they would not have any difficulty in conquering us. They pierced the gown of Friar Luis with an arrow. which, blessed be God, did him no harm. Meanwhile I arrived with all the rest of the horse and the footmen, and found a large body of the Indians on the plain, who began to shoot with their arrows. obedience to the orders of Your Lordship and of the marquis, 1 did not wish my company, who were begging me for permission, to attack them, telling them that they ought not to offend them, and that what the enemy was doing was nothing, and that so few people ought not to be insulted. On the other hand, when the Indians saw that we did not move, they took greater courage, and grew so bold that they came up almost to the heels of our horses to shoot their arrows. On this account I saw that it was no longer time to hesitate, and as the priests approved the action. I charged them. There was little to do, because they suddenly took to flight, part running toward the city, which was near and well fortified, and others toward the plain, wherever chance led them. Some Indians

^{&#}x27;It is possible that this is a blunder, in Ramusio's text, for "His Majesty." The Marquis, in New Spain, is always Cortes, for whom neither Mendoza nor Ceronado had any especial regard.

were killed, and others might have been slain if I could have allowed them to be pursued. But I saw that there would be little advantage in this, because the Indians who were outside were few, and those who had retired to the city were numerous, besides many who had remained there in the first place. As that was where the food was, of which we stood in such great need, I assembled my whole force and divided them as seemed to me best for the attack on the city, and surrounded it. The hunger which we suffered would not permit of any delay, and so I dismounted with some of these gentlemen and soldiers. I ordered the musketeers and crossbowmen to begin the attack and drive back the enemy from the defenses, so that they could not do us any injury. I assaulted the wall on one side, where I was told that there was a scaling ladder and that there was also a gate. But the crossbowmen broke all the strings of their crossbows and the musketeers could do nothing. because they had arrived so weak and feeble that they could scarcely stand on their feet. On this account the people who were on top were not prevented at all from defending themselves and doing us whatever injury they were able. Thus, for myself, they knocked me down to the ground twice with countless great stones which they threw down from above, and if I had not been protected by the very good headpiece which I wore, I think that the outcome would have been bad for me. They picked me up from the ground, however, with two small wounds in my face and an arrow in my foot, and with many bruises on my arms and legs. and in this condition I retired from the battle, very weak. I think that if Don Garcia Lopez de Cardenas had not come to my help, like a good cavalier, the second time that they knocked me to the ground, by placing his own body above mine, I should have been in much greater danger than I was. But, by the pleasure of God, these Indians surrendered, and their city was taken with the help of Our Lord, and a sufficient supply of corn was found there to relieve our necessities. The army-master and Don Pedro de Tovar and Ferrando de Alvarado and Paulo de Melgosa, the infantry captain, sustained some bruises, although none of them were wounded. Agoniez Quarez was hit in the arm by an arrow, and one Torres, who lived in Panuco, in the face by another, and two other footmen received slight arrow wounds. They all directed their attack against me because my armor was gilded and glittered, and on this account I was hurt more than the rest, and not because I had done more or was farther in advance than the others; for all these gentlemen and soldiers bore themselves well, as was expected of them. I praise God that I am now well, although somewhat sore from the stones. or three other soldiers were hurt in the battle which we had on the plain, and three horses were killed—one that of Don Lopez and another that of Vigliega and the third that of Don Alfonso Manrich—and seven or eight other horses were wounded; but the men, as well as the horses, have now recovered and are well.


Of the situation and condition of the Seven Cities called the kingdom of Cevola, and the sort of people and their customs, and of the animals which are found there.

It now remains for me to tell about this city and kingdom and province, of which the Father Provincial gave Your Lordship an account. In brief, I can assure you that in reality he has not told the truth in a single thing that he said, but everything is the reverse of what he said, except the name of the city and the large stone houses. For, although they are not decorated with turquoises, nor made of lime nor of good bricks, nevertheless they are very good houses, with three and four and five stories, where there are very good apartments and good rooms with corridors, and some very good rooms under ground and paved, which are made for winter, and are something like a sort of hot baths.2 The ladders which they have for their houses are all movable and portable, which are taken up and placed wherever they please. They are made of two pieces of wood, with rounds like ours. [See plates LVIII, LVIX.] The Seven Cities are seven little villages, all having the kind of houses I have described. They are all within a radius of 5 leagues. They are all called the kingdom of Cevola, and each has its own name and no single one is called Cevola, but all together are called Cevola. This one which I have called a city I have named Granada, partly because it has some similarity to it,3 as well as out of regard for Your Lordship. In this place where I am now lodged there are perhaps 200 houses, all surrounded by a wall, and it seems to me that with the other houses, which are not so surrounded, there might be altogether 500 families. There is another town near by, which is one of the seven, but somewhat larger than this, and another of the same size as this, and the other four are somewhat smaller. I send them all to Your Lordship, painted with the route. The skin on which the painting is made was found here with other skins. The people of the towns seem to me to be of ordinary size and intelligent, although I do not think that they have the judgment and intelligence which they ought to have to build these houses in the way in which they have, for most of them are entirely naked except the covering of their privy parts, and they have painted mantles like the one which I send to Your Lordship. They do not raise cotton, because the country is very cold, but they wear mantles, as may be seen by the exhibit which I send. It is also true that some cotton thread was found in their houses. They wear the hair on their heads like the Mexicans. They all have good figures, and are well bred. I think that they have a quantity of turquoises. which they had removed with the rest of their goods, except the corn, when I arrived, because I did not find any women here nor any men

^{&#}x27;Hakluyt: . . . "very excellent good houses of three or foure or flue lofts high, wherein are good lodgings and faire chambers with lathers in stead of staires."

²The kivss or ceremonial chambers.

³See the footnote on page 564 in regard to the similarity of uames. The note was written without reference to the above passage.



under 15 years or over 60, except two or three old men who remained in command of all the other men and the warriors. Two points of emerald and some little broken stones which approach the color of rather poor garnets1 were found in a paper, besides other stone crystals, which I gave to one of my servants to keep until they could be sent to Your Lordship. He has lost them, as they tell me. We found fowls, but only a few, and yet there are some. The Indians tell me that they do not eat these in any of the seven villages, but that they keep them merely for the sake of procuring the feathers.2 I do not believe this, because they are very good, and better than those of Mexico. The climate of this country and the temperature of the air is almost like that of Mexico, because it is sometimes hot and sometimes it rains. I have not yet seen it rain, however, except once when there fell a little shower with wind, such as often falls in Spain. The snow and the cold are usually very great, according to what the natives of the country all say. This may very probably be so, both because of the nature of the country and the sort of houses they build and the skins and other things which these people have to protect them from the cold. There are no kinds of fruit or fruit trees. The country is all level, and is nowhere shut in by high mountains, although there are some hills and rough passages.3 There are not many birds, probably because of × the cold, and because there are no mountains near. There are no trees fit for firewood here, because they can bring enough for their needs from a clump of very small cedars 4 leagues distant. Very good grass is found a quarter of a league away, where there is pasturage for our horses as well as mowing for hay, of which we had great need, because our horses were so weak and feeble when they arrived. The food which they eat in this country is corn, of which they have a great abundance, and beans and venison, which they probably eat (although they say that they do not), because we found many skins of deer and hares and * rabbits. They make the best corn cakes I have ever seen anywhere. and this is what everybody ordinarily eats. They have the very best arrangement and machinery for grinding that was ever seen [plate LXIV]. One of these Indian women here will grind as much as four of the Mexicans. They have very good salt in crystals, which they bring from a lake a day's journey distant from here. No information can be obtained among them about the North sea or that on the west, nor do I know how to tell Your Lordship which we are nearest to. I should judge that it is nearer to the western, and 150 leagues is the nearest that it seems to me it can be thither. The North sea ought to be much farther away. Your Lordship may thus see how very wide the country is. They have

¹Many garnete are found on the ent-hills throughout the region, especially in the Navajo country.

²The natives doubtlese told the truth. Eagle and turkey feathers are still highly prized by them for use in their ceremonies.

²It should be noted that Coronado clearly distinguishes between hills or mesas and mountains. Zuni valley is hemmed in by heights varying from 500 to 1,000 feet.

⁴Thie accorde perfectly with the condition of the vegetation in Zuñi valley at the present time.

many animals—bears, tigers, lions, porcupines, and some sheep as big as a horse, with very large horns and little tails. I have seen some of their horns the size of which was something to marvel at. There are also wild goats, whose heads I have seen, and the paws of the bears and the skins of the wild boars. For game they have deer, leopards, and very large deer, and every one thinks that some of them are larger than that animal which Your Lordship favored me with, which belonged to Juan Melaz. They inhabit some plains eight days journey toward the north. They have some of their skins here very well dressed, and they prepare and paint them where they kill the cows, according to what they tell me.

Of the nature and situation of the kingdoms of Totonteac, Marata, and Acus, wholly different from the account of Friar Marcos. The conference which they had with the Indians of the city of Granada, which they had captured, who had been forewarned of the coming of Christians into their country fifty years before. The account which was obtained from them concerning seven other cities, of which Tucano is the chief, and how he sent to discover them. A present sent to Mendoza of various things found in this country by Vazquez Coronado.

These Indians say that the kingdom of Totonteac, which the father provincial praised so much, saying that it was something marvelous, and of such a very great size, and that cloth was made there, is a lake, on the edge of which there are five or six houses.3 There used to be some others, but these have been destroyed by war. The ' ingdom of Marata can not be found, nor do these Indians know anyhing about it. The kingdom of Acus is a single small city, where they raise cotton, and this is called Acucu.4 I say that this is the country. because Acus, with or without the aspiration, is not a word in this region; and because it seems to me that Acucu may be derived from Acus. I say that it is this town which has been converted into the kingdom of Acus. They tell me that there are some other small ones not far from this settlement, which are situated on a river which I have seen and of which the Indians have told me. God knows that I wish I had better news to write to Your Lordship, but I must give you the truth, and, as I wrote you from Culiacan, I must advise you of the good as well as of the bad. But you may be assured that if there had been all the riches and treasures of the world, I could not have done more in His Majesty's service and in that of Your Lordship than I have done, in coming here where you commanded me to go, carrying, both my companions and myself, our food on our backs for 300 leagues, and

¹See the translation of Castañeda's narrative, p. 487.

²Doubtless a elip of Ramusio's pen for cowe, i. e., buffalos.

²Coronado doubtless misinterpreted what the natives intended to communicate. The "hot lake" was in all probability the salt lake alluded to on page 550, near which Marata was situated. Toton-teac was of course Tusayan, or "Tucano."

⁴This is a form of the Zuni name for Acoma-Hakukia.

traveling on foot many days, making our way over hills and rough mountains, besides other labors which I refrain from mentioning. Nor do I think of stopping until my death, if it serves His Majesty or Your Lordship to have it so.

Three days after I captured this city, some of the Indians who lived here came to offer to make peace. They brought me some turquoises and poor mantles, and I received them in His Majesty's name with as good a speech as I could, making them understand the purpose of my coming to this country, which is, in the name of His Majesty and by the commands of Your Lordship, that they and all others in this province should become Christians and should know the true God for their Lord, and His Majesty for their king and earthly lord. After this they returned to their houses and suddenly, the next day, they packed up their goods and property, their women and children, and fled to the hills, leaving their towns deserted, with only some few remaining in them. Seeing this, I went to the town which I said was larger than this, eight or ten days later, when I had recovered from my wounds. I found a few of them there, whom I told that they ought not to feel any fear, and I asked them to summon their lord to me. By what I can find out or observe, however, none of these towns have any, since I have not seen any principal house by which any superiority over others could be shown.1 Afterward, an old man, who said he was their lord, came with a mantle made of many pieces, with whom I argued as long as he stayed with me. He said that he would come to see me with the rest of the chiefs of the country, three days later, in order to arrange the relations which should exist between us. He did so, and they brought me some little ragged mantles and some turquoises. A said that they ought to come down from their strongholds and return to their houses with their wives and children, and that they should become Christians, and recognize His Majesty as their king and lord. But they still remain in their strongholds, with their wives and all their property. I commanded them to have a cloth painted for me, with all the animals that they know in that country, and although they are poor painters, they quickly painted two for me, one of the animals and the other of the birds and fishes. They say that they will bring their children so that our priests may instruct them, and that they desire to know our law. They declare that it was foretold among them more than fifty years ago that a people such as we are should come, and the direction they should come from, and that the whole country would be conquered. So far as I can find out, the water is what these Indians worship, because they say that it makes the corn grow and sustains their life, and that the only other reason they know is because their ancestors did so.2 I have tried in every way to find out from the natives of these settlements whether they know of any other peoples


¹Ae clear a description of the form of tribal government among the Pueblo Indiane as is anywhere to be found is in Bandelier's story, The Delight Makers. Mr Bandelier has been most successful in his effort to picture the actions and spirit of Indian life.

²Dr J. Walter Fewkes has conclusively shown that the enake dance, probably the most dramatic of Indian ceremonials, is essentially a prayer for rain. Coming as 1t does just as the natural rainy season approaches, the prayer is almost invariably answered.

or provinces or cities. They tell me about seven cities which are at a considerable distance, which are like these, except that the houses there are not like these, but are made of earth |adobe|, and small, and that they raise much cotton there. The first of these four places about which they know is called, they say, Tucano. They could not tell me much about the others. I do not believe that they tell me the truth, because they think that I shall soon have to depart from them and return home. But they will quickly find that they are deceived in this. I sent Don Pedro de Tobar there, with his company and some other horsemen, to see it. I would not have dispatched this packet to Your Lordship until I had learned what he found there, if I thought that I should have any news from him within twelve or fifteen days. However, as he will remain away at least thirty, and, considering that this information is of little importance and that the cold and the rains are approaching, it seemed to me that I ought to do as Your Lordship commanded me in your instructions, which is, that as soon as I arrived here, I should advise you thereof, and this I do, by sending you the plain narrative of what I have seen, which is bad enough, as you may perceive. I have determined to send throughout all the surrounding regions, in order to find out whether there is anything, and to suffer every extremity before I give up this enterprise, and to serve His Majesty, if I can find any way in which to do it, and not to lack in diligence until Your Lordship directs me as to what I ought to do. We have great need of pasture, and you should know, also, that among all those who are here there is not one pound of raisins, nor sugar, nor oil, nor wine, except barely half a quart, which is saved to say mass. since everything is consumed, and part was lost on the way. Now, you can provide us with what appears best; but if you are thinking of sending us cattle, you should know that it will be necessary for them to spend at least a year on the road, because they can not come in any other way, nor any quicker. I would have liked to send to Your Lordship. with this dispatch, many samples of the things which they have in this country, but the trip is so long and rough that it is difficult for me to do so. However, I send you twelve small mantles, such as the people of this country ordinarily wear, and a garment which seems to me to be very well made. I kept it because it seemed to me to be of very good workmanship, and because I do not think that anyone has ever seen in these Indies any work done with a needle, unless it were done since the Spaniards settled here. And I also send two cloths painted with the animals which they have in this country, although, as I said, the painting is very poorly done, because the artist did not spend more than one day in painting it. I have seen other paintings on the walls of these houses which have much better proportion and are done much better.

I send you a cow skin, some turquoises, and two earrings of the same, and fifteen of the Indian combs, and some plates decorated with these turquoises, and two baskets made of wicker, of which the Indians have a large supply. I also send two rolls, such as the women usually wear on their heads when they bring water from the spring, the

¹ Possibly those used in weaving.



RUINS OF SPANISH CHURCH ABOVE JEMEZ

same way that they do in Spain. One of these Indian women, with one of these rolls on her head, will carry a jar of water up a ladder without touching it with her hands. And, lastly, I send you samples of the weapons with which the natives of this country fight, a shield, a hammer, and a bow with some arrows, among which there are two with bone points, the like of which have never been seen, according to what these conquerors say. As far as I can judge, it does not appear to me that there is any hope of getting gold or silver, but I trust in God that, if there is any, we shall get our share of it, and it shall not escape us through any lack of diligence in the search. I am unable to give Your Lordship any certain information about the dress of the women, because the Indians keep them guarded so carefully that I have not seen any, except two old women. These had on two long skirts reaching down to their feet and open in front, and a girdle, and they are tied together with some cotton strings. I asked the Indians to give me one of those which they wore, to send to you, since they were not willing to show me the women. They brought me two mantles, which are these that I send, almost painted over. They have two tassels, like the women of Spain, which hang somewhat over their shoulders. The death of the negro is perfectly certain, because many of the things which he wore have been found, and the Indians say that they killed him here because the Indians of Chichilticale said that he was a bad man, and not like the Christians, because the Christians never kill women, and he killed them, and because he assaulted their women, whom the Indians love better than themselves. Therefore they determined to kill him, but they did not do it in the way that was reported, because they did not kill any of the others who came with him, nor did they kill the lad from the province of Petatlan, who was with him, but they took him and kept him in safe custody until now. When I tried to secure him, they made excuses for not giving him to me, for two or three days, saying that he was dead, and at other times that the Indians of Acucu had taken him away. But when I finally told them that I should be very angry if they did not give him to me, they gave him to me. He is an interpreter; for although he can not talk much, he understands very well. Some gold and silver has been found in this place, which those who know about minerals say is not bad. I have not yet been able to learn from these people where they got it. I perceive that they refuse to tell me the truth in everything, because they think that I shall have to depart from here in a short time, as I have said. But I trust in God that they will not be able to avoid answering much longer. I beg Your Lordship to make a report of the success of this expedition to His Majesty, because there is nothing more than what I have already said. I shall not do so until it shall please God to grant that we find what Our Lord God protect and keep your most illustrious we desire. From the province of Cevola, and this city of Granada, Lordship. the 3d of August, 1540. Francisco Vazquez de Coronado kisses the hand of your most illustrious Lordship.

¹This whole sentence is omitted by Hakluyt. The conquerors, in the literature of New Spain, are almost always those who shared with Cortes in the lahors and the glory of the Spanish conquest of Mexico.

TRANSLATION OF THE TRASLADO DE LAS NUEVAS

COPY OF THE REPORTS AND DESCRIPTIONS THAT HAVE BEEN RECEIVED REGARDING THE DISCOVERY OF A CITY WHICH IS CALLED CIBOLA, SITUATED IN THE NEW COUNTRY.

His grace left the larger part of his army in the valley of Culiacan, and with only 75 companions on horseback and 30 footmen, he set out for here Thursday, April 22. The army which remained there was to start about the end of the month of May, because they could not find any sort of sustenance for the whole of the way that they had to go, as far as this province of Cibola, which is 350 long leagues, and on this account he did not dare to put the whole army on the road. for the men he took with him, he ordered them to make provision for eighty days, which was carried on horses, each having one for himself and his followers. With very great danger of suffering hunger, and not less labor, since they had to open the way, and every day discovered waterways and rivers with bad crossings, they stood it after a fashion, and on the whole journey as far as this province there was not a peck of corn.² He reached this province on Wednesday, the 7th of July last, with all the men whom he led from the valley very well, praise be to Our Lord, except one Spaniard who died of hunger four days from here and some negroes and Indians who also died of hunger and thirst. The Spaniard was one of those on foot, and was named Espinosa. this way his grace spent seventy seven days on the road before reaching here, during which God knows in what sort of a way we lived, and whether we could have eaten much more than we ate the day that his grace reached this city of Granada, for so it has been named out of regard for the viceroy, and because they say it resembles the Albaicin.3 The force he led was not received the way it should have been, because they all arrived very tired from the great labor of the journey. This, and the loading and unloading like so many muleteers, and not eating as much as they should have, left them more in need of resting several days than of fighting, although there was not a man in the army who would not have done his best in everything if the horses, who suffered the same as their masters, could have helped them.

The city was deserted by men over sixty years and under twenty, and by women and children. All who were there were the fighting

¹Translated from Pacheco y Cardenas, Documentos de Indias, vol. xix, p. 529. This document is anonymous, but it is evidently a copy of a letter from some trusted companion, written from Granada-Hawikuh, about the time of Coronado's letter of August 3, 1540. In the title to the document as printed, the date is given as 1531, but there can be no doubt that it is an account of Coronado's journey.

²The printed Spanish text reads: "que como veniao abriendo y descobriendo, cada dia, camino, los arcebucos y rios, y malos pasos, se llevaban en parte." . . .

³ A part of Granada, near the Alhambra. There is a curious similarity in the names Alhaicin and Hawikuh, the latter being the native name of Coronado's Granada.

men who remained to defend the city, and many of them came out, about a crossbow shot, uttering loud threats. The general himself went forward with two priests and the army-master, to urge them to surrender, as is the custom in new countries. The reply that he received was from many arrows which they let fly, and they wounded Hernando Bermejo's horse and pierced the loose flap of the frock of father Friar Luis, the former companion of the Lord Bishop of Mexico. When this was seen, taking as their advocate the Holy Saint James, he rushed upon them with all his force, which he had kept in very good order, and although the Indians turned their backs and tried to reach the city, they were overtaken and many of them killed before they could reach it. They killed three horses and wounded seven or eight.

When my lord the general reached the city, he saw that it was surrounded by stone walls, and the houses very high, four and five and even six stories apiece, with their flat roofs and balconies. As the Indians had made themselves secure within it, and would not let anyone come near without shooting arrows at him, and as we could not obtain anything to eat unless we captured it, his grace decided to enter the city on foot and to surround it by men on horseback, so that the Indians who were inside could not get away. As he was distinguished among them all by his gilt arms and a plume on his headpiece, all the Indians aimed at him, because he was noticeable among all, and they knocked him down to the ground twice by chance stones thrown from the flat roofs, and stunned him in spite of his headpiece, and if this had not been so good, I doubt if he would have come out alive from that enterprise, and besides all this-praised be Our Lord that he came out on his own feet—they hit him many times with stones on his head and shoulders and legs, and he received two small wounds on his face and an arrow wound in the right foot; but despite all this his grace is as sound and well as the day he left that city. And you' may assure my lord of all this, and also that on the 19th of July last he went 4 leagues from this city to see a rock where they told him that the Indians of this province had fortified themselves,3 and he returned the same day, so that he went 8 leagues in going and returning. I think I have given you an account of everything, for it is right that I should be the authority for you and his lordship, to assure you that everything is going well with the general my lord, and without any hesitation I can assure you that he is as well and sound as the day he left the city. He is located within the city, for when the Indians saw that his grace was determined to enter the city, then they abandoned it, since they let them go with their lives. We found in it what we needed more than gold and silver, and that was much corn and beans and fowls, better than those of New Spain, and salt, the best and whitest that I have seen in all my life.

¹ Uttering the war cry of Santiago.

² The printed manuscript is V. M., which signifies Your Majesty.

² Doubtless Thunder mountain.

RELACIÓN POSTRERA DE SIVOLA¹

ESTA ES LA RELACIÓN POSTRERA DE SÍVOLA, Y DE MÁS DE CUATRO-CIENTAS LEGUAS ADELANTE.

Desde Culhuacán á Sívola hay más de trescientas leguas; poco del camino poblado: hay muy poca gente: es tierra estéril: hay muy malos caminos: la gente anda del todo desnuda, salvo las mujeres, que de la cintura abajo traen cueros de venados adobados, blancos, á manera de faldíllas hasta los pies. Las casas que tienen son de petlatles hechos de cañas: son las casas redondas y pequeñas, que apenas cabe un hombre en pie dentro. Donde están congregados y donde siembran es tierra arenosa: cogen maiz, aunque poco, y frisoles y calabazas, y también se mantienen de caza, conejos, liebres y venados. No tienen sacrificios. Esto es desde Culhuacan á Síbola.

Sívola es un pueblo de hasta ducientas casas: son á dos y tres y cuatro y cinco sobrados: tienen las paredes de un palmo de ancho: los palos de la maderación son tan gruesos como por la muñeca, y redondos; por tablazón tienen cañas muy menudas con sus hojas, y encima tierra presada: las paredes son de tierra y barro: las puertas de las casas son de la manera de escotillones de navíos: están las casas juntas, asidas unas con otras: tienen delante de las casas unas estufas de barro de tierra donde se guarecen en el invierno del frio, porque le hace muy grande, que nieva seis meses del año. De esta gente algunos traen mantas de algodón y de maguey, y cueros de venados adobados, y traen zapatos de los mismos cueros, hasta encima de las rodillas. También hacen mantas de pellejos de liebres y de conejos, con que se cubren. Andan las mujeres vestidas de mantas de maguey hasta los pies: andan ceñidas: traen los cabellos cogidos encima de las orejas, como rodajas: cogen maíz y frisoles y calabazas, lo que les basta para su mantenimiento. porque es poca gente. La tierra donde siembran es toda arena; son las aguas salobres: es tierra muy seca: tienen algunas gallinas, aunque pocas; no saben qué cosa es pescado. Son siete pueblos en esta provincia de Sivola en espacio de cinco leguas: el mayor será de ducientas casas, y otros dos, de á ducientas, y los otros á sesenta y á cincuenta y á treinta casas.

Desde Sívola al rio y provincia de Tibex hay sesenta leguas: el primer pueblo es cuarenta leguas de Sivola: llámase Acuco. Este pueblo está encima de un peñol muy fuerte: será de duzientas casas, asentado á la

¹The source of this document is stated in the bibliographic nete, p. 413. This appears to be a transcript frem letters written, probably at Tiguex on the Rio Grande, during the late summer or early fall of 1541.

manera de Sívola que es otra lengua. Desde allí al rio de Tiguex hay veinte leguas. El rio es cuasi tan ancho como el de Sevilla, aunque no es tan hondo: va por tierra llana: es buen agua: tiene algún pescado: nace al norte. El que esto dice vió doce pueblos en cierto compás del río: otros vieron más: dicen el río arriba: abajo todos son pueblos pequeños, salvo dos que ternán á ducientas casas: estas casas con las paredes como á mauera de tapías de tierra é arena, muy recias: sou tan anchas como un palmo de una mano. Son las casas de á dos y tres terrados: tienen la maderación como en Sivola. Es tierra muy fria: tiene sus estufas como en Sivola; y hiélase tanto el río, que pasan bestias cargadas por él, y pudieran pasar carretas. Cogen maiz lo que han menester, y frisoles y calabazas: tieuen algunas gallinas, las cuales guardan para hacer mantas de la pluma. Cogen algodón, aunque poco: traen mantas de ello, y zapatos de cuero como en Sívola. Es gente que defiende bien su capa, y desde sus casas, que no curan de salir fuera. Es tierra toda arenosa.

Desde la provincia y río de Tiguex, á cuatro jornadas toparon cuatro pueblos. El primero terná treinta casas. El segundo es pueblo grande destruido de sus guerras: tenía hasta treinta y cinco casas pobladas: el tercero [sic] hasta Estos tres son de la manera de los del río en todo. El cuarto es un pueblo grande, el cual está entre unos montes: llámase Cicuic: tenía hasta cincuenta casas con tantos terrados como los de Sívola: son las paredes de tierra y barro como las de Sívola. Tienen harto maiz y frisoles y calabazas y algunas gallinas. A cuatro jornadas de este pueblo toparon una tierra llana como la mar, en los cuales llanos hay tanta multitud de vacas, que no tienen número. Estas vacas son como las de Castilla, y algunas mayores que tienen en la cruz una corva pequeña, y son más bermejas, que tiran á negro: cuélgales una lana más larga que un palmo entre los cuernos y orejas y barba, y por la papada abajo y por las espaldas, como crines, y de las rodillas abajo todo lo más es de lana muy pequeñita, á manera de merino: tienen muy buena carne y tierna, y mucho sebo. Andando muchos días por estos llanos, toparon con una rauchería de hasta duzientas casas con gente: eran las casas de los cueros de las vacas adobados, blancas, á manera de pabellones ó tiendas de campo. mantenimiento ó sustentamiento de estos indios es todo de las vacas, porque ni siembran ni cogen maiz: de los cueros hacen sus casas, de los cueros visten y calzan, de los cueros hacen sogas y también de la lana: de los niervos hacen hilo con que cosen sus vestiduras y también las casas: de los huesos hacen alesnas: las boñigas les sirven de leña; porque no hay otra en aquella tierra: los buches les sirven de jarros y vasijas con que beben: de la carne se mantienen: cómenla medio asada é un poco caliente encima de las boñigas, la otra cruda, y tomándola con los dientes, tiran con la una mano, y en la otra tienen un navajon de pedernal y cortan el bocado; ansí lo tragan como aves medio mascado: comen el sebo crudo, sin calentallo: beben la sangre, ansí como

sale de las vacas, y otras veces después de salida, fria y cruda: no tienen otro mantenimiento. Esta gente tiene perros como los de esta tierra, salvo que son algo mayores, los cuales perros cargan como á bestias, y las hacen sus enjalmas como albardillas, y las cinchan con sus correas, y andan matados como bestias, en las cruces. Cuando van á caza cárganlos de mantenimientos; y cuando se mueven estos indios, porque no están de asiento en una parte, que se andan donde andan las vacas para se mantener, estos perros les llevan las casas, y llevan los palos de las casas arrastrando, atados á las albardillas, allende de la carga que llevan encima: podrá ser la carga, según el perro, arroba y media y dos. Hay de este Síbola á estos llanos adonde llegaron, treinta leguas, y aun más. Los llanos proceden adelante, ni se sabe qué tanto. El capitán Francisco Vázquez fué por los llanos adelante con treinta de á caballo, y Fr. Juan de Padilla con él: toda la demás gente se volvieron á la población del río, para esperar á Francisco Vázquez, porque ansi se lo mandó: no se sabe sí es vuelto &c.

Es la tierra tan llana, que se pierden los hombres apartándose media legua, como se perdió uno á caballo, que nunca más pareció, y dos caballos ensillados y enfrenados que nunca más parecieron. No queda rastro ninguno por donde van, y á esta causa tenían necesidad de amojonar el camino por donde iban, para volver, con boñigas de vacas, que no había piedras ni otra cosa.

Marco Polo, veneciano, en su tratado, en el cap. xv, trata y díce que [ha visto?] las mesmas vacas, y de la mesma manera en la corcova; y en el mesmo capitulo dice que también hay carneros tamaños como caballos.

Nicolás, veneciano, dió relación á Micer Pogio, florentino, en el libro segundo, cerca del fin, dice como en la Etiopia hay bueyes con corcova, como camellos, y tienen los cuernos largos de tres codos, y echan los cuernos encima sobre el espinazo, y hace un cuerno de estos un cántaro de vino.

Marco Polo, en el capítulo ciento y treinta y cuatro dice que en la tierra de los tártaros, hácia el norte, se hallan canes tan grandes ó poco menos que asnos; á los cuales echan uno como carro y entran con ellos en una tierra muy lodosa, toda cenagales, que otros animales no podrian entrar ni salir sin se anegar, y por eso llevan perros.


[Scripsi et contuli, México, Marzo 11, 1893.

Joaq". Garcia Icazbalceta.

TRANSLATION

THIS IS THE LATEST ACCOUNT OF CIBOLA, AND OF MORE THAN FOUR HUNDRED LEAGUES BEYOND.

It is more than 300 leagues from Culiacan to Cibola, uninhabited most of the way. There are very few people there; the country is sterile; the roads are very bad. The people go around entirely naked,



except the women, who wear white tanned deer skins from the waist down, something like little skirts, reaching to the feet. Their houses are of mats made of reeds; the houses are round and small, so that there is hardly room inside for a man on his feet. The country is sandy where they live near together and where they plant. They raise corn, but not very much, and beans and melons, and they also live on game—rabbits, hares, and deer. They do not have sacrifices. This is between Culiacan and Cibola.

Cibola is a village of about 200 houses. They have two and three and four and five stories. The walls are about a handbreadth thick: the sticks of timber are as large as the wrist, and round; for boards, they have very small bushes, with their leaves on, covered with a sort of greenish-colored mud; the walls are of dirt and mud, the doors of the houses are like the hatchways of ships. The houses are close together, each joined to the others. Outside of the houses they have some hothouses (or estufas) of dirt mud, where they take refuge from the cold in the winter-because this is very great, since it snows six months in the year. Some of these people wear cloaks of cotton and of the maguey (or Mexican aloe) and of tanned deer skin, and they wear shoes made of these skins, reaching up to the knees. They also make cloaks of the skins of hares and rabbits, with which they cover themselves. The women wear cloaks of the maguey, reaching down to the feet, with girdles; they wear their hair gathered about the ears like little wheels. They raise corn and beans and melons, which is all they need to live on, because it is a small tribe. The land where they plant is entirely sandy; the water is brackish; the country is very dry. They have some fowls, although not many. They do not know what sort of a thing fish is.* There are seven villages in this province of Cibola within a space of 5 leagues; the largest may have about 200 houses and two others about 200, and the others somewhere between 60 or 50 and 30 houses.

It is 60 leagues from Cibola to the river and province of Tibex [Tiguex]. The first village is 40 leagues from Cibola, and is called Acuco. This village is on top of a very strong rock; it has about 200 bouses, built in the same way as at Cibola, where they speak another language. It is 20 leagues from here to the river of Tiguex. The river is almost as wide as that of Seville, although not so deep; it flows through a level country; the water is good; it contains some fish; it rises in the north. He who relates this, saw twelve villages within a certain distance of the river; others saw more, they say, up the river. Below, all the villages are small, except two that have about 200 houses. The walls of these houses are something like mud walls of dirt and sand, very rough; they are as thick as the breadth of a hand. The houses have two and three stories; the construction is like those at Cibola. The country is very cold. They have hot-houses, as in Cibola. and the river freezes so thick that loaded animals cross it, and it would be possible for carts to do so. They raise as much corn as they need. and beans and melons. They have some fowls, which they keep so as to make cloaks of their feathers. They raise cotton, although not much; they wear cloaks made of this, and shoes of hide, as at Cibola. These people defend themselves very well, and from within their houses, since they do not care to come out. The country is all sandy.

Four days' journey from the province and river of Tiguex four villages are found. The first has 30 houses; the second is a large village destroyed in their wars, and has about 35 houses occupied; the third These three are like those at the river in every way. The fourth is a large village which is among some mountains. It is called Cicuic, and has about 50 houses, with as many stories as those at Cibola. The walls are of dirt and mud like those at Cibola. It has plenty of corn, beans and melons, and some fowls. Four days from this village they came to a country as level as the sea, and in these plains there was such a multitude of cows that they are numberless. These cows are like those of Castile, and somewhat larger, as they have a little hump on the withers, and they are more reddish, approaching black; their hair, more than a span long, hangs down around their horns and ears and chin, and along the neck and shoulders like manes, and down from the knees; all the rest is a very fine wool, like merino; they have very good, tender meat, and much fat. Having proceeded many days through these plains, they came to a settlement of about 200 inhabited houses. The houses were made of the skins of the cows, tanned white, like pavilions or army tents. The maintenance or sustenance of these Indians comes entirely from the cows, because they neither sow nor reap corn. With the skins they make their houses, with the skins they clothe and shoe themselves, of the skins they make rope, and also of the wool; from the sinews they make thread, with which they sew their clothes and also their houses; from the bones they make awls; the dung serves them for wood, because there is nothing else in that country; the stomachs serve them for pitchers and vessels from which they drink; they live on the flesh; they sometimes eat it half roasted and warmed over the dung, at other times raw; seizing it with their fingers. they pull it out with one hand and with a flint knife in the other they cut off mouthfuls, and thus swallow it half chewed; they eat the fat raw, without warming it; they drink the blood just as it leaves the cows, and at other times after it has run out, cold and raw; they have no other means of livelihood. These people have dogs like those in this country, except that they are somewhat larger, and they load these dogs like beasts of burden, and make saddles for them like our pack saddles, and they fasten them with their leather thongs, and these make their backs sore on the withers like pack animals. When they go hunting, they load these with their necessities, and when they move-for these Indians are not settled in one place, since they travel wherever the cows move, to support themselves—these dogs carry their houses, and they have the sticks of their houses dragging along tied on to the

THE KERES PUEBLO OF COCHITÍ

pack-saddles, besides the load which they carry on top, and the load may be, according to the dog, from 35 to 50 pounds. It is 30 leagues, or even more, from <u>Cibola</u> to these plains where they went. The plains stretch away beyond, nobody knows how far. The captain, Francisco Vazquez, went farther across the plains, with 30 horsemen, and Friar Juan de Padilla with him; all the rest of the force returned to the settlement at the river to wait for Francisco Vazquez, because this was his command. It is not known whether he has returned.

The country is so level that men became lost when they went off half a league. One horseman was lost, who never reappeared, and two horses, all saddled and bridled, which they never saw again. No track was left of where they went, and on this account it was necessary to mark the road by which they went with cow dung, so as to return, since there were no stones or anything else.

Marco Polo, the Venetian, in his treatise, in chapter 15, relates and says that (he saw) the same cows, with the same sort of hump; and in the same chapter he says that there are sheep as big as horses.

Nicholas, the Venetian, gave an account to Micer Pogio, the Florentine, in his second book, toward the end, which says that in Ethiopia there are oxen with a hump, like camels, and they have horns 3 cubits long, and they carry their horns up over their backs, and one of these horns makes a wine pitcher.

Marco Polo, in chapter 134, says that in the country of the Tartars, toward the north, they have dogs as large or little smaller than asses. They harness these into a sort of cart and with these enter a very miry country, all a quagmire, where other animals can not enter and come out without getting submerged, and on this account they take dogs.

TRANSLATION OF THE RELACION DEL SUCESO¹

ACCOUNT OF WHAT HAPPENED ON THE JOURNEY WHICH FRANCISCO VAZQUEZ MADE TO DISCOVER CIBOLA.


When the army reached the valley of Culiacan, Francisco Vazquez divided the army on account of the bad news which was received regarding Cibola, and because the food supply along the way was small, according to the report of Melchor Diaz, who had just come back from seeing it. He himself took 80 horsemen and 25 foot soldiers, and a small part of the artillery, and set out from Culiacan, leaving Don Tristan de Arellano with the rest of the force, with orders to set out twenty days later, and when he reached the Valley of Hearts (Corazones) to wait there for a letter from him, which would be sent after he had reached Cibola, and had seen what was there; and this was done. The Valley of Hearts is 150 leagues from the valley of Culiacan, and the same distance from Cibola.²

This whole distance, up to about 50 leagues before reaching Cibola, is inhabited, although it is away from the road in some places. The population is all of the same sort of people, since the houses are all of palm mats, and some of them have low lofts. They all have corn, although not much, and in some places very little. They have melons and beans. The best settlement of all is a valley called Señora, which is 10 leagues beyond the Hearts, where a town was afterward settled. There is some cotton among these, but deer skins are what most of them use for clothes.

Francisco Vazquez passed by all these on account of the small crops. There was no corn the whole way, except at this valley of Señora, where they collected a little, and besides this he had what he took from Culiacan, where he provided himself for eighty days. In seventy-three days we reached Cibola, although after hard labor and the loss of many horses and the death of several Indians, and after we saw it these were all doubled, although we did find corn enough. We found the natives peaceful for the whole way.

¹The Spanish text of this document is printed in Buckingham Smith's Florida, p. 147, from a copy made by Muñoz, and also in Pacheco y Cardenas, Documentos de Indias, vol. xiv, p. 318, from a copy found in the Archives of the Indies at Seville. The important variations in the texts are noted in the footnotes. See page 398 in regard to the value of this anonymous document. No date is given in the document, but there can be no doubt that it refers to Coronado's expedition. In the heading to the document in the Pacheco y Cardonas Coleccion, the date is given as 1531, and it is placed under that year in the chronologic index of the Coleccion. This translation, as well as that of the letter to Charles V, which follows, has already been printed in American History Leaflet, No. 13.

² The spelling of Cibola and Culiacan is that of the Pacheco y Cardenae copy. Buckingham Smith prints Civola and Culuacan.



BUREAU OF ETHNOLOGY

The day we reached the first village part of them came out to fight us, and the rest stayed in the village and fortified themselves. It was not possible to make peace with these, although we tried hard enough, so it was necessary to attack them and kill some of them. The rest then drew back to the village, which was then surrounded and attacked. We had to withdraw, on account of the great damage they did us from the flat roofs, and we began to assault them from a distance with the artillery and muskets, and that afternoon they surrendered. Francisco Vazquez came out of it badly hurt by some stones, and I am certain, indeed, that he would have been there yet if it had not been for the army-master, D. Garcia Lopez de Cardenas, who rescued him. When the Indians surrendered, they abandoned the village and went to the other villages, and as they left the houses we made ourselves at home in them.

Father Friar Marcos understood, or gave to understand, that the region and neighborhood in which there are seven villages was a single village which he called Cibola, but the whole of this settled region is called Cibola. The villages have from 150 to 200 and 300 houses; some have the houses of the village all together, although in some villages they are divided into two or three sections, but for the most part they are all together, and their courtyards are within, and in these are their hot rooms for winter, and they have their summer ones outside the villages. The houses have two or three stories, the walls of stone and mud, and some have mud walls. The villages have for the most part the walls of the houses; the houses are too good for Indians, especially for these, since they are brutish and have no decency in anything except in their houses.

For food they have much corn and beans and melons, and some fowls, like those of Mexico, and they keep these more for their feathers than to eat, because they make long robes of them, since they do not have any cotton; and they wear cloaks of heniquen (a fibrous plant), and of the skins of deer, and sometimes of cows.

Their rites and sacrifices are somewhat idolatrous, but water is what they worship most, to which they offer small painted sticks and feathers and yellow powder made of flowers, and usually this offering is made to springs. Sometimes, also, they offer such turquoises as they have, although poor ones.

From the valley of Culiacan to Cibola it is 240 leagues in two directions. It is north to about the thirty-fourth-and-a-half degree, and from there to Cibola, which is nearly the thirty-seventh degree, toward the northeast.

Having talked with the natives of Cibola about what was beyond, they said that there were settlements toward the west. Francisco Vazquez then sent Don Pedro de Tobar to investigate, who found seven other villages, which were called the province of Tuzan; this is 35

Buckingham Smith prints Tovar and Tuçan.

leagues to the west. The villages are somewhat larger than those of Cibola, and in other respects, in food and everything, they are of the same sort, except that these raise cotton. While Don Pedro de Tobar had gone to see these, Francisco Vazquez dispatched messengers to the viceroy, with an account of what had happened up to this point.1 He also prepared instructions for these to take to Don Tristan, who as I have said, was at Hearts, for him to proceed to Cibola, and to leave a town established in the valley of Señora, which he did, and in it he left 80 horsemen of the men who had but one horse and the weakest men, and Melchor Diaz with them as captain and leader, because Francisco Vazquez had so arranged for it. He ordered him to go from there with half the force to explore toward the west; and he did so, and traveled 150 leagues, to the river which Hernando de Alarcon entered from the sea, which he called the Buenaguia. The settlements and people that are in this direction are mostly like those at the Hearts, except at the river and around it, where the people have much better figures and have more corn, although the houses in which they live are hovels, like pig pens, almost under ground, with a covering of straw, and made without any skill whatever. This river is reported to be large. They reached it 30 leagues from the coast, where, and as far again above. Alarcon had come up with his boats two months before they reached it. This river runs north and south there. Melchor Diaz passed on toward the west five or six days, from which he returned for the reason that he did not find any water or vegetation, but only many stretches of sand; and he had some fighting on his return to the river and its vicinity, because they wanted to take advantage of him while crossing the river. While returning Melchor Diaz died from an accident, by which he killed himself, throwing a lance at a dog.

After Don Pedro de Tobar returned and had given an account of those villages, he then dispatched Don Garcia Lopez de Cardenas, the army-master, by the same road Don Pedro had followed, to go beyond that province of Tuzan to the west, and he allowed him eighty days in which to go and return, for the journey and to make the discoveries. He was conducted beyond Tuzan by native guides, who said there were settlements beyond, although at a distance. Having gone 50 leagues west of Tuzan, and 80 from Cibola, he found the edge of a river down which it was impossible to find a path for a horse in any direction, or even for a man on foot, except in one very difficult place, where there was a descent for almost 2 leagues. The sides were such a steep rocky precipice that it was scarcely possible to see the river, which looks like a brook from above, although it is half as large again as that of Seville, according to what they say, so that although they sought for a passage with great diligence, none was found for a long distance, during which they were for several days in great need of water, which could not be found, and they could not approach that of the river, although they

¹ See the letter of August 3, 1540, p. 562.

could see it, and on this account Don Garcia Lopez was forced to return. This river comes from the northeast and turns toward the south-sonthwest at the place where they found it, so that it is without any doubt the one that Melchor Diaz reached.

Four days after Francisco Vazquez had dispatched Don Garcia Lopez to make this discovery, he dispatched Hernando de Alvarado to explore the route toward the east. He started off, and 30 leagues from Cibola found a rock with a village on top, the strongest position that ever was seen in the world, which was ealled Acuco¹ in their language, and father Friar Marcos called it the kingdom of Hacus. They came out to meet us peacefully, although it would have been easy to decline to do this and to have stayed on their rock, where we would not have been able to trouble them. They gave us cloaks of cotton, skins of deer and of cows, and turquoises, and fowls and other food which they had, which is the same as in Cibola.

Twenty leagues to the east of this rock we found a river which runs north and south,2 well settled; there are in all, small and large, 70 villages near it, a few more or less, the same sort as those at Cibola, except that they are almost all of well-made mud walls. neither more nor less. They raise cotton—I mean those who live near the river-the others not. There is much corn here. These people do not have markets. They are settled for 50 leagues along this river, north and south, and some villages are 15 or 20 leagues distant, in one direction and the other. This river rises where these settlements end at the north, on the slope of the mountains there, where there is a larger village different from the others, called Yuraba.3 It is settled in this fashion: It has 18 divisions; each one has a situation as if for two ground plots;4 the houses are very close together, and have five or six stories, three of them with mud walls and two or three with thin wooden walls, which become smaller as they go up, and each one has its little balcony outside of the mud walls, one above the other, all around, of wood. In this village, as it is in the mountains, they do not raise cotton nor breed fowls; they wear the skins of deer and cows entirely. It is the most populous village of all that country; we estimated there were 15,000 souls in it. There is one of the other kind of villages larger than all the rest, and very strong, which is called Cicuique.⁵ It has four and five stories, has eight large courtyards, each one with its balcony, and there are fine houses in it. They do not raise cotton nor keep fowls. because it is 15 leagues away from the river to the east, toward the plains where the cows are. After Alvarado had sent an account of this

¹The Acoms people call their pueblo Åko, while the name for themselves is Akómë, signifying "people of the white rock." The Zoni name of Acoma, as previously stated, is Hákukis; of the Acoma people, Hákukwe. Hacus was applied by Nizs to Hawikuh, not to Acoma—Hodge.

²The Rio Grande.

Evidently Tsos, the native name of which is Tustá, the Picuris name being Tuopá, according to Hodge.

⁴The Spanish text (p. 323) is: "Tiene diez é ocho barrios; cada uno tiene tanto sitio como dos solares, les casas muy juntas."

⁵ Identical with Castañeds's Cicuyc or Cicuye—the pueblo of Pecos.

1. . (3 1/0² .

river to Francisco Vazquez, he proceeded forward to these plains, and at the borders of these he found a little river which flows to the southwest, and after four days' march he found the cows, which are the most monstrous thing in the way of animals which has ever been seen or read about. He followed this river for 100 leagues, finding more cows every day. We provided ourselves with some of these, although at first, until we had had experience, at the risk of the horses. There is such a quantity of them that I do not know what to compare them with, except with the fish in the sea, because on this journey, as also on that which the whole army afterward made when it was going to Quivira, there were so many that many times when we started to pass through the midst of them and wanted to go through to the other side of them, we were not able to, because the country was covered with them. The flesh of these is as good as that of Castile, and some said it was even better.

The bulls are large and brave, although they do not attack very much; but they have wicked horns, and in a fight use them well, attacking fiercely; they killed several of our horses and wounded many. We found the pike to be the best weapon to use against them, and the musket for use when this misses.

When Hernando de Alvarado returned from these plains to the river which was called Tiguex, he found the army-master Don Garcia Lopez de Cardenas getting ready for the whole army, which was coming there. When it arrived, although all these people had met Hernando de Alvarado peacefully, part of them rebelled when all the force came. There were 12 villages near together, and one night they killed 40 of our horses and mules which were loose in the camp. They fortified themselves in their villages, and war was then declared against them. Don Garcia Lopez went to the first and took it and executed justice on many of them. When the rest saw this, they abandoned all except two of the villages, one of these the strongest one of all, around which the army was kept for two months. And although after we invested it, we entered it one day and occupied a part of the flat roof, we were forced to abandon this on account of the many wounds that were received and because it was so dangerous to maintain ourselves there, and although we again entered it soon afterward, in the end it was not possible to get it all, and so it was surrounded all this time. We finally captured it because of their thirst, and they held out so long because it snowed twice when they were just about to give themselves up. In the end we captured it, and many of them were killed because they tried to get away at night.

Francisco Vazquez obtained an account from some Indians who were found in this village of Cicuique, which, if it had been true, was of the richest thing that has been found in the Indies. The Indian who gave the news and the account came from a village called Harale, 300 leagues east of this river. He gave such a clear account of what he told, as if it was true and he had seen it, that it seemed plain afterward that it was the devil who was speaking in him. Francisco Vazquez and all of



A NAMBE INDIAN IN WAR COSTUME

die

us placed much confidence in him, although he was advised by several gentlemen not to move the whole army, but rather to send a captain to find out what was there. He did not wish to do this, but wanted to take every one, and even to send Don Pedro de Tobar to the Hearts for half the men who were in that village. So he started with the whole army, and proceeded 150 leagues, 100 to the east and 50 to the south,1 and the Indian failing to make good what he had said about there being a settlement there, and corn, with which to proceed farther, the other two guides were asked how that was, and one confessed that what the Indian said was a lie, except that there was a province which was called Quivira, and that there was corn and houses of straw there, but that they were very far off, because we had been led astray a distance from the road. Considering this, and the small supply of food that was left. Francisco Vazquez, after consulting with the captains, determined to proceed with 30 of the best men who were well equipped, and that the army should return to the river; and this was done at once. Two days before this, Don Garcia Lopez' horse had happened to fall with him, and he threw his arm out of joint, from which he suffered much, and so Don Tristan de Arellano returned to the river with the army. On this journey they had a very hard time, because almost all of them had nothing to eat except meat, and many suffered on this account. They killed a world of bulls and cows, for there were days when they brought 60 and 70 head into camp, and it was necessary to go hunting every day, and on this account, and from not eating any corn during all this time, the horses suffered much.

Francisco Vazquez set out across these plains in search of Quivira, more on account of the story which had been told us at the river than from the confidence which was placed in the guide here, and after proceeding many days by the needle (i. e., to the north) it pleased God that after thirty days' march we found the river Quivira, which is 30 leagues below the settlement. While going up the valley, we found people who were going hunting, who were natives of Quivira.

All that there is at Quivira is a very brutish people, without any decency whatever in their houses nor in anything. These are of straw, like the Tarascan settlements; in some villages there are as many as 200 houses; they have corn and beans and melons; they do not have cotton nor fowls, nor do they make bread which is cooked, except under the ashes. Francisco Vazquez went 25 leagues through these settlements, to where he obtained an account of what was beyond, and they said that the plains come to an end, and that down the river there are people who do not plant, but live wholly by hunting.

They also gave an account of two other large villages, one of which was called Tareque² and the other Arae, with straw houses at Tareque, and at Arae some of straw and some of skins. Copper was found here,

^{&#}x27;Southeast, in Buckingham Smith's Muñoz copy.

²Tuxeque, in the Muñoz copy.

and they said it came from a distance. From what the Indian had said, it is possible that this village of Arae contains more,1 from the clear description of it which he gave. We did not find any trace or news of it here. Francisco Vazquez returned from here to the river of Tiguex, where he found the army. We went back by a more direct route, because in going by the way we went we traveled 330 leagues, and it is not more than 200 by that by which we returned. Quivira is in the fortieth degree and the river in the thirty-sixth. It was so dangerous to travel or to go away from the eamp in these plains, that it is as if one was traveling on the sea, since the only roads are those of the cows, and they are so level and have no mountain or prominent landmark, that if one went out of sight of it, he was lost, and in this way we lost one man, and others who went hunting wandered around two or three days, lost. Two kinds of people travel around these plains with the cows; one is called Querechos and the others Teyas; they are very well built, and painted, and are enemies of each other. They have no other settlement or location than comes from traveling around with the cows. They kill all of these they wish, and tan the hides, with which they clothe themselves and make their tents, and they eat the flesh, sometimes even raw, and they also even drink the blood when thirsty. The tents they make are like field tents, and they set them up over some poles they have made for this purpose, which come together and are tied at the top, and when they go from one place to another they carry them on some dogs they have, of which they have many, and they load them with the tents and poles and other things, for the country is so level, as I said, that they can make use of these, because they carry the poles dragging along on the ground. The sun is what they worship most. The skin for the tents is cured on both sides. without the hair, and they have the skins of deer and cows left over.2 They exchange some cloak's with the natives of the river for corn.

After Francisco Vazquez reached the river, where he found the army, Don Pedro de Tobar came with half the people from the Hearts, and Don Garcia Lopez de Cardenas started off for Mexico, who, besides the fact that his arm was very bad, had permission from the viceroy on account of the death of his brother. Ten or twelve who were sick went with him, and not a man among them all who could fight. He reached the town of the Spaniards and found it burned and two Spaniards and many Indians and horses dead, and he returned to the river on this account, escaping from them by good fortune and great exertions. The cause of this misfortune was that after Don Pedro started and left 40 men there, half of these raised a mutiny and fled, and the Indians, who remembered the bad treatment they had received, attacked them one night and overpowered them because of their carelessness and weakness, and they fled to Culiacan. Francisco Vazquez fell while running

¹ Or mines, as Muñoz guesses.

² And jorked beef dried in the sun, in the Muñoz copy only.

³ Suya



A NAMBE WATER CARRIER

a horse about this time and was sick a long time, and after the winter was over he determined to come back, and although they may say something different, he did so, because he wanted to do this more than anything, and so we all came together as far as Culiacan, and each one went where he pleased from there, and Francisco Vazquez came here to Mexico to make his report to the viceroy, who was not at all pleased with his coming, although he pretended so at first. He was pleased that Father Friar Juan de Padilla had stayed there, who went to Quivira, and a Spaniard and a negro with him, and Friar Luis, a very holy lay brother, stayed in Cicuique. We spent two very cold winters at this river, with much snow and thick ice. The river froze one night and remained so for more than a month, so that loaded horses crossed on the ice. The reason these villages are settled in this fashion is supposed to be the great cold, although it is also partly the wars which they have with one another. And this is all that was seen and found out about all that country, which is very barren of fruits and groves. Quivira is a better country, having many huts and not being so cold, although it is more to the north.

TRANSLATION OF A LETTER FROM CORONADO TO THE KING, OCTOBER 20, 1541

LETTER FROM FRANCISCO VAZQUEZ CORONADO TO HIS MAJESTY, IN WHICH HE GIVES AN ACCOUNT OF THE DISCOVERY OF THE PROVINCE OF TIGUEX.


HOLY CATHOLIC CÆSARIAN MAJESTY: On April 20 of this year I wrote to Your Majesty from this province of Tiguex, in reply to a letter from Your Majesty dated in Madrid, June 11 a year ago. I gave a detailed account of this expedition, which the viceroy of New Spain ordered me to undertake in Your Majesty's name to this country which was discovered by Friar Marcos of Nice, the provincial of the order of Holy Saint Francis. I described it all, and the sort of force I have, as Your Majesty had ordered me to relate in my letters; and stated that while I was engaged in the conquest and pacification of the natives of this province, some Indians who were natives of other provinces beyond these had told me that in their country there were much larger villages and better houses than those of the natives of this country, and that they had lords who ruled them, who were served with dishes of gold, and other very magnificent things; and although, as I wrote Your Majesty, I did not believe it before I had set eyes on it, because it was the report of Indians and given for the most part by means of signs, vet as the report appeared to me to be very fine and that it was important that it should be investigated for Your Majesty's service, I determined to go and see it with the men I have here. I started from this province on the 23d of last April, for the place where the Indians wanted to guide me. After nine days' march I reached some plains, so vast that I did not find their limit anywhere that I went, although I traveled over them for more than 300 leagues. And I found such a quantity of cows in these, of the kind that I wrote Your Majesty about, which they have in this country, that it is impossible to number them. for while I was journeying through these plains, until I returned to where I first found them, there was not a day that I lost sight of them. And after seventeen days' march I came to a settlement of Indians who are called Querechos, who travel around with these cows, who do not plant, and who eat the raw flesh and drink the blood of the cows they kill, and they tan the skins of the cows, with which all the people

¹The text of this letter is printed in Pacheco y Cardenas, Documentos de Indias, vol. iii, p. 363, from a copy made by Muñoz, and also in the same collection, vol. xiii, p. 261, from a copy in the Archives of the Indies at Seville. There is a French translation in Ternaux, Cibola volume, p. 255. See the footnote to the preceding document.

of this country dress themselves here. They have little field tents made of the hides of the cows, tanned and greased, very well made, in which they live while they travel around near the cows, moving with these. They have dogs which they load, which carry their tents and poles and belongings. These people have the best figures of any that I have seen in the Indies. They could not give me any account of the country where the guides were taking me. I traveled five days more as the guides wished to lead me, until I reached some plains, with no more landmarks than as if we had been swallowed up in the sea, where they strayed about, because there was not a stone, nor a bit of rising ground, nor a tree, nor a shrub, nor anything to go by. There is much very fine pasture land, with good grass. And while we were lost in these plains, some horsemen who went off to hunt cows fell in with some Indians who also were out hunting, who are enemies of those that I had seen in the last settlement, and of another sort of people who are called Teyas; they have their bodies and faces all painted, are a large people like the others, of a very good build; they eat the raw flesh just like the Querechos, and live aud travel round with the cows in the same way as these. I obtained from these an account of the country where the guides were taking me, which was not like what they had told me, because these made out that the houses there were not built of stones, with stories, as my guides had described it, but of straw and skins, and a small supply of corn there. This news troubled me greatly, to find myself on these limitless plains, where I was in great need of water, and often had to drink it so poor that it was more mud than water. Here the guides confessed to me that they had not told the truth in regard to the size of the houses. because these were of straw, but that they had done so regarding the large number of inhabitants and the other things about their habits. The Tevas disagreed with this, and on account of this division between some of the Indians and the others, and also because many of the men I had with me had not eaten anything except meat for some days, because we had reached the end of the corn which we carried from this province, and because they made it out more than forty days' journey from where I fell in with the Teyas to the country where the guides were taking me, although I appreciated the trouble and danger there would be in the journey owing to the lack of water and corn, it seemed to me best, in order to see if there was anything there of service to Your Majesty, to go forward with only 30 horsemen until I should be able to see the country, so as to give Your Majesty a true account of what was to be found in it. I sent all the rest of the force I had with me to this province, with Don Tristan de Arellano in command, because it would have been impossible to prevent the loss of many men, if all had gone on, owing to the lack of water and because they also had to kill bulls and cows on which to sustain themselves. And with only the 30 horsemen whom I took for my escort, I traveled forty-two days after I left the force, living all this while solely on the flesh of the bulls and cows which we killed, at the cost of several of our horses which they killed,

because, as I wrote Your Majesty, they are very brave and fierce animals; and going many days without water, and cooking the food with cow dung, because there is not any kind of wood in all these plains, away from the gullies and rivers, which are very few.

It was the Lord's pleasure that, after having journeyed across these deserts seventy-seven days, I arrived at the province they call Quivira, to which the guides were conducting me, and where they had described to me houses of stone, with many stories; and not only are they not of stone, but of straw, but the people in them are as barbarous as all those whom I have seen and passed before this; they do not have cloaks, nor cotton of which to make these, but use the skins of the cattle they kill, which they tan, because they are settled among these on a very large river. They eat the raw flesh like the Querechos and Teyas: they are enemies of oue another, but are all of the same sort of people, and these at Quivira have the advantage in the houses they build and in planting corn. In this province of which the guides who brought me are natives, they received me peaceably, and although they told me when I set out for it that I could not succeed in seeing it all in two months, there are not more than 25 villages of straw houses there and in all the rest of the country that I saw and learned about, which gave their obedience to Your Majesty and placed themselves under your royal overlordship. The people here are large. I had several Indians measured, and found that they were 10 palms in height; the women are well proportioned and their features are more like Moorish women than Indians. The natives here gave me a piece of copper which a chief Indian wore hung around his neck: I sent it to the viceroy of New Spain, because I have not seen any other metal in these parts except this and some little copper bells which I sent him, and a bit of metal which looks like gold. I do not know where this came from, although I believe that the Indians who gave it to me obtained it from those whom I brought here in my service, because I can not find any other origin for it nor where it came from. diversity of languages which exists in this country and my not having anyone who understood them, because they speak their own language iu each village, has hindered me, because I have been forced to send captains and men in many directions to find out whether there was anything in this country which could be of service to Your Majesty. although I have searched with all diligence I have not found or heard of anything, unless it be these provinces, which are a very small affair. The province of Quivira is 950 leagues from Mexico. Where I reached it, it is in the fortieth degree. The country itself is the best I have ever seen for producing all the products of Spain, for besides the land itself being very fat and black and being very well watered by the rivulets and springs and rivers, I found prunes like those of Spain [or I found everything they have in Spain and nuts and very good sweet grapes and mulberries. I have treated the natives of this province, and all the others whom I found wherever I went, as well as was possible.



agreeably to what Your Majesty had commanded, and they have received no harm in any way from me or from those who went in my company. I remained twenty-five days in this province of Quivira, so as to see and explore the country and also to find out whether there was anything beyond which could be of service to Your Majesty, because the guides who had brought me had given me an account of other provinces beyond And what I am sure of is that there is not any gold nor any other metal in all that country, and the other things of which they had told me are nothing but little villages, and in many of these they do not plant anything and do not have any houses except of skins and sticks, and they wander around with the cows; so that the account they gave me was false, because they wanted to persuade me to go there with the whole force, believing that as the way was through such uninhabited deserts, and from the lack of water, they would get us where we and our horses would die of hunger. And the guides confessed this, and said they had done it by the advice and orders of the natives of these provinces. this, after having heard the account of what was beyond, which I have given above, I returned to these provinces to provide for the force I had sent back here and to give Your Majesty an account of what this country amounts to, because I wrote Your Majesty that I would do so when I went there. I have done all that I possibly could to serve Your Majesty and to discover a country where God Our Lord might be served and the royal patrimony of Your Majesty increased, as your loyal servant and vassal. For since I reached the province of Cibola, to which the viceroy of New Spain sent me in the name of Your Majesty, seeing that there were none of the things there of which Friar Marcos had told, I have managed to explore this country for 200 leagues and more around Cibola, and the best place I have found is this river of Tiguex where I am now, and the settlements here. It would not be possible to establish a settlement here, for besides being 400 leagues from the North sea and more than 200 from the South sea, with which it is impossible to have any sort of communication, the country is so cold, as I have written to Your Majesty, that apparently the winter could not possibly be spent here, because there is no wood, nor cloth with which to protect the men, except the skins which the natives wear and some small amount of cotton cloaks. I send the viceroy of New Spain an account of everything I have seen in the countries where I have been, and as Don Garcia Lopez de Cardenas is going to kiss Your Majesty's hauds, who has done much and has served Your Majesty very well on this expedition, and he will give Your Majesty an account of everything here, as one who has seen it himself, I give way to him. And may Our Lord protect the Holy Imperial Catholic person of Your Majesty, with increase of greater kingdoms and powers, as your loval From this province of Tiguex, Octoservants and vassals desire. ber 20, in the year 1541. Your Majesty's humble servant and vassal, who would kiss the royal feet and hands:

FRANCISCO VAZQUEZ CORONADO.

Coronado had apparently forgotten the atrocities committed by the Spaniards at Tiguex.

TRANSLATION OF THE NARRATIVE OF JARAMILLO


ACCOUNT GIVEN BY CAPTAIN JUAN JARAMILLO OF THE JOURNEY WHICH HE MADE TO THE NEW COUNTRY, ON WHICH FRANCISCO VAZQUEZ CORONADO WAS THE GENERAL.¹

We started from Mexico, going directly to Compostela, the whole way populated and at peace, the direction being west, and the distance 112 leagues. From there we went to Culiacan, perhaps about 80 leagues; the road is well known and much used, because there is a town inhabited by Spaniards in the said valley of Culiacan, under the government of Compostela. The 70 horsemen who went with the general went in a northwesterly direction from this town. He left his army here, because information had been obtained that the way was uninhabited and almost the whole of it without food. He went with the said horsemen to explore the route and prepare the way for those who were to follow. He pursued this direction, though with some twisting, until we crossed a mountain chain, where they knew about New Spain, more than 300 leagues distant. To this pass we gave the name of Chichilte Calli, because we learned that this was what it was called, from some Indians whom we left behind.

Leaving the said valley of Culiacan, he crossed a river called Pateatlan (or Peteatlan), which was about four days distant. We found these Indians peaceful, and they gave us some few things to eat. From here we went to another river called Cinaloa, which was about three days from the other. From here the general ordered ten of us horsemen to make double marches, lightly equipped, until we reached the stream of the Cedars (arroyo de los Cedros), and from there we were to enter a break in the mountains on the right of the road and see what there was in and about this. If more time should be needed for this than we gained on him, he would wait for us at the said Cedros stream. This was done, and all that we saw there was a few poor Indians in some settled valleys like farms or estates, with sterile soil. It was about five more days from the river to this stream. From there we went to the river called Yaquemi, which took about three days. We proceeded along a dry stream, and after three days more of marching, although the dry stream lasted only for a league, we reached another stream where there were some settled Indians, who had straw huts and storehouses of corn and beans and melons. Leaving here, we went to

The text of this narrative is found in Buckingham Smith'e Florida, p. 154, from a copy made by Mnūoz, and in Pacheco y Cardenas, Documentos de Indias, vol. xiv, p. 304, from the copy in the Archives of the Indies. A French translation is given in Ternanx-Compans' Cibola volume, p. 364.

584



THE SOUTH TOWN OF THE TIWA PUEBLO OF TAOS

the stream and village which is called Hearts (Corazones), the name which was given it by Dorantes and Cabeza de Vaca and Castillo and the negro Estebanillo, because they gave them a present of the hearts of animals and birds to eat.

About two days were spent in this village of the Hearts. There is an irrigation stream, and the country is warm. Their dwellings are huts made of a frame of poles, almost like an oven, only very much better, which they cover with mats. They have corn and beans and melons for food, which I believe never fail them. They dress in deerskins. This appeared to be a good place, and so orders were given the Spaniards who were behind to establish a village here, where they lived until almost the failure of the expedition. There was a poison here, the effect of which is, according to what was seen of it, the worst that could possibly be found; and from what we learned about it, it is the sap of a small tree like the mastick tree, or lentisk, and it grows in gravelly and sterile land. We went on from here, passing through a sort of gateway, to another valley very near this stream, which opens off from this same stream, which is called Señora. It is also irrigated, and the Indians are like the others and have the same sort of settlements and food. This valley continues for 6 or 7 leagues, a little more or less. At first these Indians were peaceful; and afterward not, but instead they and those whom they were able to summon thither were our worst enemies. They have a poison with which they killed several Christians. There are mountains on both sides of them, which are not very fertile. From here we went along near this said stream, crossing it where it makes a bend, to another Indian settlement called Ispa.2 It takes one day from the last of these others to this place. It is of the same sort as those we had passed. From here we went through deserted country for about four days to another river, which we heard called Nexpa, where some poor Indians came out to see the general, with presents of little value, with some stalks of roasted maguey and pitahayas. We went down this stream two days, and then left the stream, going toward the right to the foot of the mountain chain in two days' journey, where we heard news of what is called Chichiltic Calli. Crossing the mountains, we came to a deep and reedy river, where we found water and forage for the horses,

¹The Spanish text reade: "Habrá como dos jornadas (;) en este pnehlo de los Corazones. (es) Es un arroyo de riego y de tierra caliente, y tienen sus viviendas de unos ranchos que despues de armados los palos, casi á manera de hornos, aunque muy mayores, los enbren con unos petates. Tienen maiz y frieoles y calabazas para su comer, quo creo que no le falta. Vistense de cueros de venados, y aquí por ser este puesto al parecer cosa decente, se mandó poblar aquí una villa de los españoles que ihan traseros donde vivieron hasta casi que la jornada peresció. Aquí hay yerba y seguro (segund) lo que della se vió, y la operacion que hace es la más mala que se puede hallar, y de lo que tuvimos entendido ser, era de la leche de un árhol pequeño, á manera de lantisco en cuasci, (, E Nssce) en pizarrillas y tierra estéril." This quotation follows the Pacheco y Cardenas text. The important variations of Buckingham Smith's copy are inclosed within parentheses. The spelling of the two, in such matters as the use of b and v, x and j, and the punctuation, differ greatly.

^{&#}x27;See Bandelier's Gilded Man, p. 175. This is Castaneda's "Guagarispa" as mistakenly interpreted by Ternaux-Compans, the present Arispe, or, in the Indian dialect, Huc-aritz-pa. The words "Ispa, que" are not in the Pachece y Cardense copy.

From this river back at Nexpa, as I have said, it seems to me that the direction was nearly northeast. From here, I believe that we went in the same direction for three days to a river which we called Saint John (San Juan), because we reached it on his day. Leaving here, we went to another river, through a somewhat rough country, more toward the north, to a river which we called the Rafts (de las Balsas), because we had to cross on these, as it was rising. It seems to me that we spent two days between one river and the other, and I say this because it is so long since we went there that I may be wrong in some days, though not in the rest. From here we went to another river, which we called the Slough (de la Barranca.) It is two short days from one to the other, and the direction almost northeast. From here we went to another river, which we called the Cold river (el rio Frio), on account of its water being so, in one day's journey, and from here we went by a pine mountain, where we found, almost at the top of it, a cool spring and streamlet, which was another day's march. In the neighborhood of this stream a Spaniard, who was called Espinosa, died, besides two other persons, on account of poisonous plants which they ate, owing to the great need in which they were. From here we went to another river, which we called the Red river (Bermejo), two days' journey in the same direction, but less toward the northeast. Here we saw an Indian or two, who afterward appeared to belong to the first settlement of Cibola. From here we came in two days' journey to the said village, the first of Cibola. The houses have flat roofs and walls of stone and mud, and this was where they killed Steve (Estebanillo), the negro who had come with Dorantes from Florida and returned with Friar Marcos de Niza. In this province of Cibola there are five little villages besides this, all with flat roofs and of stone and mud, as I said. The country is cold, as is shown by their houses and hothouses (estufas). They have food enough for themselves, of corn and beans and melons. These villages are about a league or more apart from each other, within a circuit of perhaps 6 leagues. The country is somewhat sandy and not very salty (or barren of vegetation), and on the mountains the trees are for the most part evergreen. The clothing of the Indians is of deerskins, very carefully tanned, and they also prepare some tanned cowhides, with which they cover themselves, which are like shawls, and a great protection. They have square cloaks of cotton, some larger than others, about a yard and a half long. The Indians wear them thrown over the shoulder like a gipsy, and fastened with one end over the other, with a girdle, also of cotton. From this first village of Cibola, looking toward the northeast and a little less, on the left hand. there is a province called Tucayan, about five days off, which has seven flat-roof villages, with a food supply as good as or better than these, and

¹ The Spanish text is either "ino mui salada de yorva" (B. Smith), or "y no muy solada de yerva" (Pacheco y Cardenas). Doubtless the reference is to the alkali soil and vegetation.



THE TEWA PUEBLO OF K'HAPÓO OR SANTA CLARA

an even larger population; and they also have the skius of cows and of deer, and cloaks of cotton, as I described.

· All the waterways we found as far as this one at Cibola— and I do not know but what for a day or two beyond—the rivers and streams run into the South sea, and those from here on into the North sea.

From this first village of Cibola, as I have said, we went to another in the same province, which was about a short day's journey off, on the way to Tihuex. It is nine days, of such marches as we made, from this settlement of Cibola to the river of Tihuex. Halfway between, I do not know but it may be a day more or less, there is a village of earth aud dressed stone, in a very strong position, which is called Tutahaco.² All these Indians, except the first in the first village of Cibola, received us well. At the river of Tiluex there are 15 villages within a distance of about 20 leagues, all with flat-roof houses of earth, instead of stone, after the fashion of mud walls. There are other villages besides these on other streams which flow into this, and three of these are, for Indians, well worth seeing, especially one that is called Chia,3 and another Uraba,4 and another Cicuique.5 Uraba and Cicuique have many houses two stories high. All the rest, and these also, have corn and beans and melons, skins, and some long robes of feathers which they braid, joining the feathers with a sort of thread; and they also make them of a sort of plain weaving with which they make the cloaks with which they protect themselves. They all have hot rooms underground, which, although not very clean, are very warm.6 They raise and have a very little cotton, of which they make the cloaks which I have spoken of above. This river comes from the northwest and flows about southeast, which shows that it certainly flows into the North sea. Leaving this settlement7 and the said river, we passed two other villages whose names I do not know,8 and in four days came to Cieuique, which I have already mentioned. The direction of this is toward the northeast. From there we came to another river, which the Spaniards named after Cicuique, in three days; if I remember rightly, it seems to me that we went rather toward the northeast to reach this river where we crossed it, and after crossing this, we turned more to

¹The Spanieh text (p. 308) is: "el vestido de los indios es de cueros de venados, estremadísimo el adobo, alcanzan ya algunos eneros de vacas adobado con que se cohijan, que son á manera de bernias y de mucho abrigo; tienen mantas de algodon cuadradas; unas mayores que otras, como de vara y media en largo; las indias las traen puestas por el hombro á manera de gitanas y ceñidas una vuelta sobre otra por su cintura con una cinta del miemo algodon; estando en este pueblo primero de Cibola, el rostro el Nordeste; un poquito ménos está á la mano izquierda de él, cineo jornadas, una provincia que se dice Tucayan."

Acoma. See note on page 492.

Sia.

^{&#}x27;Identical with Taos—the Braba of Castañeda and the Yuraba of the Relacion del Suceso.


Pecos. In Pacheco y Cardenas this is spelled Tienique.

⁽All references to hot rooms or estufas are of course to be construed to mean the kivas or ceremonial chambers.

⁷Tiguex is here doubtless referred to.

One of the villages whose names Jaramillo did not know was probably the Ximena (Galisteo) of Castañeda.

the left hand, which would be more to the northeast, and began to enter the plains where the cows are, although we did not find them for some four or five days, after which we began to come across bulls, of which there are great numbers, and after going on in the same direction and meeting the bulls for two or three days, we began to find ourselves in the midst of very great numbers of cows, yearlings and bulls all in together. We found Indians among these first cows, who were, on this account, called Querechos by those in the flat roof houses. They do not live in houses, but have some sets of poles which they carry with them to make some huts at the places where they stop, which serve them for houses. They tie these poles together at the top and stick the bottoms into the ground, covering them with some cowskins which they carry around, and which, as I have said, serve them for houses. From what was learned of these Indians, all their human needs are supplied by these cows, for they are fed and clothed and shod from these. They are a people who wander around here and there, wherever seems to them best. We went on for eight or ten days in the same direction, along those streams which are among the cows. The Indian who guided us from here was the one that had given us the news about Quevira and Arache (or Arahei) and about its being a very rich country with much gold and other things. and he and the other one were from that country I mentioned, to which we were going, and we found these two Indians in the flat-roof villages. It seems that, as the said Indian wanted to go to his own country, he proceeded to tell us what we found was not true, and I do not know whether it was on this account or because he was counseled to take us into other regions by confusing us on the road, although there are none in all this region except those of the cows. We understood, however, that he was leading us away from the route we ought to follow and that he wanted to lead us on to those plains where he had led us, so that we would eat up the food, and both ourselves and our horses would become weak from the lack of this, because if we should go either backward or forward in this condition we could not make any resistance to whatever they might wish to do to us. From the time when, as I said, we entered the plans and from this settlement of Querechos, he led us off more to the east, until we came to be in extreme need from the lack of food, and as the other Indian, who was his companion and also from his country, saw that he was not taking us where we ought to go, since we had always followed the guidance of the Turk, for so he was called, instead of his, he threw himself down in the way, making a sign that although we cut off his head he ought not to go that way, nor was that our direction. I believe we had been traveling twenty days or more in this direction, at the end of which we found another settlement of Indians of the same sort and way of living as those behind, among whom there was an old blind man with a beard, who gave us to understand, by signs which he made,



THE TEWA PUEBLO OF OHKE OR SAN JUAN

that he had seen four others like us many days before, whom he had seen near there and rather more toward New Spain, and we so understood him, and presumed that it was Dorantes and Cabeza de Vaca and those whom I have mentioned. At this settlement the general, seeing our difficulties, ordered the captains, and the persons whose advice he was accustomed to take, to assemble, so that we might discuss with him what was best for all. It seemed to us that all the force should go back to the region we had come from, in search of food, so that they could regain their strength, and that 30 picked horsemen should go in search of what the Indian had told about; and we decided to do this. We all went forward one day to a stream which was down iu a ravine in the midst of good meadows, to agree on who should go ahead and how the rest should return. Here the Indian Isopete, as we had called the companion of the said Turk, was asked to tell us the truth, and to lead us to that country which we had come in search of. He said he would do it, and that it was not as the Turk had said, because those were certainly fine things which he had said and had given us to understand at Tihuex, about gold and how it was obtained, and the buildings, and the style of them, and their trade, and many other things told for the sake of prolixity, which had led us to go in search of them, with the advice of all who gave it and of the priests. He asked us to leave him afterward in that country, because it was his native country, as a reward for guiding us, and also, that the Turk might not go along with him, because he would quarrel and try to restrain him in everything that he wanted to do for our advantage; and the general promised him this, and said he would be with one of the thirty, and he went in this way. And when everything was ready for us to set out and for the others to remain, we pursued our way, the direction all the time after this being toward the north, for more than thirty days' march, although not long marches, not having to go without water on any one of them, and among cows all the time, some days in larger numbers than others, according to the water which we came across, so that on Saint Peter and Paul's day we reached a river which we found to be there below Quibira. When we reached the said river, the Indian recognized it and said that was it, and that it was below the settlements. We crossed it there and went up the other side on the north, the direction turning toward the northeast, and after marching three days we found some Indians who were going hunting, killing the cows to take the meat to their village, which was about three or four days still farther away from us. Here where we found the Indians and they saw us, they began to utter yells and appeared to fly, and some even had their wives there with them. The Indian Isopete began to call them in his language, and so they came to us without any signs of fear. When we and these Indians had halted here, the general made an example of the Indian Turk, whom we had brought along, keeping him all the time out of sight among the rear guard, and having arrived where the place was prepared, it was done in such a way that the other Indian, who was called Isopete, should not see it, so as to give him the satisfaction he had asked. Some satisfaction was experienced here on seeing the good appearance of the earth, and it is certainly such among the cows, and from there on. The general wrote a letter here to the governor of Harahey and Quibira, having understood that he was a Christian from the lost army of Florida, because what the Indian had said of their manner of government and their general character had made us believe this. So the Indians went to their houses, which were at the distance mentioned, and we also proceeded at our rate of marching until we reached the settlements, which we found along good river bottoms, although without much water, and good streams which flow into another, larger than the one I have mentioned. There were, if I recall correctly, six or seven settlements, at quite a distance from one another, among which we traveled for four or five days, since it was understood to be uninhabited between one stream and the other. We reached what they said was the end of Quibira, to which they took us, saying that the things there were of great importance.1 Here there was a river, with more water and more inhabitants than the others. Being asked if there was anything beyond, they said that there was nothing more of Quibira, but that there was Harahey, and that it was the same sort of a place, with settlements like these, and of about the same size. The general sent to summon the lord of those parts and the other Indians who they said resided in Harahey, and he came with about 200 men-all naked-with bows, and some sort of things on their heads, and their privy parts slightly covered. He was a big Indian, with a large body and limbs, and well proportioned. After he had heard the opinion of one and another about it, the general asked them what we ought to do, reminding us of how the army had been left and that the rest of us were there, so that it seemed to all of us that as it was already almost the opening of winter, for, if I remember rightly, it was after the middle of August, and because there was little to winter there for, and we were but very little prepared for it, and the uncertainty as to the success of the army that had been left, and because the winter might close the roads with snow and rivers which we could not cross, and also in order to see what had happened to the rest of the force left behind, it seemed to us all that his grace ought to go back in search of them, and when he had found out for certain how they were, to winter there and return to that country at the opening of spring, to conquer and cultivate it. Since, as I said, this was the last point which we reached, here the Turk saw that he had lied to us, and one night he called on all these people to attack us and kill us. We learned of it, and put him under guard and strangled him that night so that he never waked up. With the plan

In Buckingham Smith's copy occurs the phrase, "que decian ellos para significarnosio Teucarea." This is not in Pacheco y Cardenas.


mentioned, we turned back it may have been two or three days, where we provided ourselves with picked fruit and dried eorn for our return. The general raised a cross at this place, at the foot of which he made some letters with a chisel, which said that Francisco Vazquez de Coronado, general of that army, had arrived here.

This country presents a very fine appearance, than which I have not seen a better iu all our Spain nor Italy nor a part of France, nor, indeed, in the other countries where I have traveled in His Majesty's service, for it is not a very rough country, but is made up of hillocks and plains, and very fine appearing rivers and streams, which certainly satisfied me and made me sure that it will be very fruitful in all sorts of products. Indeed, there is profit in the cattle ready to the hand, from the quantity of them, which is as great as one could imag-We found a variety of Castilian prunes which are not all red, but some of them black and green; the tree and fruit is certainly like that of Castile, with a very excellent flavor. Among the cows we found flax, which springs up from the earth in clumps apart from one another, which are noticeable, as the cattle do not eat it, with their tops and blue flowers, and very perfect although small, resembling that of our own Spain (or and sumach like ours in Spain). There are grapes along some streams, of a fair flavor, not to be improved upon. houses which these Indians have were of straw, and most of them round, and the straw reached down to the ground like a wall, so that they did not have the symmetry or the style of these here; they have something like a chapel or sentry box outside and around these, with an entry, where the Indians appear seated or reclining. The Indian Isopete was left here where the cross was erected, and we took five or six of the Indians from these villages to lead and guide us to the flat-roof houses.² Thus they brought us back by the same road as far as where I said before that we came to a river called Saint Peter and Paul's, and here we left that by which we had come, and, taking the right hand, they led us along by watering places and among cows and by a good road, although there are none either one way or the other except those of the cows, as I have said. At last we came to where we recognized the country, where I said we found the first settlement,

¹Tha Spanish text (p. 315) of this description of the Kanaas-Nebraaka plains is: "Esta tierra tiene muy linds la apariencia, tal que no la he visto yo mejor . . . porque no es tierra muy doblada sino de lo más (de lomas) y llanos, y rios de muy linda apariencia y aguas, que cierto me contento y tengo preeunciou que será muy fructifera y de todos frutos. En los ganados ya está la esperencia (inspiriencia) en la mano por la muchedumbre que hay, que estanta cuanto quieran pensar: jallamos cirguelaa de Castilla, un génsro dellas que ni son del todo coloradas, sino ontre coloradas y algo negras y vardes. (.) El árbol y el fruto es cierto de Castilla, de muy gentil sabor; jallamos entre las vacas, lino, que produce la tierra, é brecitas (hebrecitas) arredradas unas de otras, que como el ganado no las come se quedan por allí con sus cabezuelas y fior azul, y aunque pequeño muy perfecto, natural del de nuestra. España (perfecto; zumaque natural . . .). En algunos arroyos, uvas de razonable sabor para no beneficiadas: las casas que estos indios tenían, erau de paxa y muchas dellas redondas, y la paxs llegaba hasta el suelo como pared que no tenta la proporcion y manera de las de acá; por de fuera y sucua desto, tenían una manera como capilla ó garita, con una entrada donde se asomaban los indios sentados ó echados."

²The pueblos of the Rio Grande.

where the Turk led us astray from the route we should have followed. Thus, leaving the rest aside, we reached Tiguex, where we found the rest of the army, and here the general fell while running his horse, by which he received a wound on his head which gave symptoms of turning out badly, and he conceived the idea of returning, which ten or twelve of us were unable to prevent by dissuading him from it. When this return had been ordered, the Franciscan friars who were with us—one of them a regular and the other a lay brother—who were called, the regular one Friar Juan de Padilla and the lay one Friar Luis de Escalona, were told to get ready, although they had permission from their provincial so that they could remain. Friar Luis wished to remain in these flat-roof houses, saying that he would raise crosses for those villagers with a chisel and adze they left him, and would baptize several poor creatures who could be led, on the point of death, so as to send them to heaven, for which he did not desire any other com. pany than a little slave of mine who was called Christopher, to be his consolation, and who he said would learn the language there quickly so as to help him; and he brought up so many things in favor of this that he could not be denied, and so nothing more has been heard from him. The knowledge that this friar would remain there was the reason that many Indians from hereabouts stayed there, and also two negroes, one of them mine, who was called Sebastian, and the other one of Melchor Perez, the son of the licentiate La Torre. This negro was married and had his wife and children. I also recall that several Indians remained behind in the Quivira region, besides a Tarascan belonging to my company, who was named Andrew. Friar Juan de Padilla preferred to return to Quivira, and persuaded them to give him those Indians whom I said we had brought as guides. They gave him these, and he also took a Portuguese and a free Spanish-speaking Indian, who was the interpreter, and who passed as a Franciscan friar, and a half-blood and two Indians from Capottan (or Capotean) or thereabouts, I believe. He had brought these up and took them in the habits of friars, and he took some sheep and mules and a horse and ornaments and other trifles. I do not know whether it was for the sake of these or for what reason, but it seems that they killed him, and those who did it were the lay servants, or these same Indians whom he took back from Tiguex. in return for the good deeds which he had done. When he was dead, the Portnguese whom I mentioned fled, and also one of the Indians that I said he took in the habits of friars, or both of them, I believe. I mention this because they came back to this country of New Spain by another way and a shorter route than the one of which I have told, and they came out in the valley of Panico. I have given Gonzalo Solis de Meras and Isidoro de Solis an account of this, because it seemed to me important, according to what I say I have understood, that



A NATIVE OF SAN JUAN

His Majesty ordered Your Lordship to find or discover a way so as to unite that land to this. It is perhaps also very likely that this Indian Sebastian, during the time he was in Quivira, learned about its territory and the country round about it, and also of the sea, and the road by which he came, and what there is to it, and how many days' journey before arriving there. So that I am sure that if Your Lordship acquires this Quivira on this account, I am certain that he can confidently bring many people from Spain to settle it according to the appearance and the character of the land.

14 ETH-38

TRANSLATION OF THE REPORT OF HERNANDO DE ALVARADO

ACCOUNT OF WHAT HERNANDO DE ALVARADO AND FRIAR JUAN DE PADILLA DISCOVERED GOING IN SEARCH OF THE SOUTH SEA.¹

We set out from Granada on Sunday, the day of the beheading of Saint John the Baptist, the 29th of August, in the year 1540, on the way to Coco.² After we had gone 2 leagues, we came to an ancient building like a fortress, and a league beyond this we found another, and yet another a little farther on, and beyond these we found an ancient city, very large, entirely destroyed, although a large part of the wall was standing, which was six times as tall as a man, the wall well made of good worked stone, with gates and gutters like a city in Castile. Half a league or more beyond this, we found another ruined city, the walls of which must have been very fine, built of very large granite blocks, as high as a man and from there up of very good quarried stone. Here two roads separate, one to Chia and the other to Coco; we took this latter, and reached that place, which is one of the strongest places that we have seen, because the city is on a very high rock, with such a rough ascent that we repented having gone up to the place. The houses have three or four stories; the people are the same sort as those of the province of Cibola; they have plenty of food, of corn and beans and fowls like those of New Spain. From here we went to a very good lake or marsh, where there are trees like those of Castile, and from there we went to a river, which we named Our Lady (Nuestra Señora), because we reached it the evening before her day in the month of September.3 We sent the cross by a guide to the villages in advance, and the next day people came from twelve villages, the chief men and the people in order, those of one village behind those of another, and they approached the tent to the sound of a pipe, and with an old man for spokesman. In this fashion they came into the tent and gave me the food and clothes and skins they had brought. and I gave them some trinkets, and with this they went off.

This river of Our Lady flows through a very wide open plain sowed with corn plants; there are several groves, and there are twelve vil-

¹The text of this report is printed in Buckingham Smith's Florida, p. 65, from the Muñoz copy, and in Pacheco y Cardenas, Documentos de Indias, vol. iii, p. 511. See note on page 391. A translation of this document was printed in the Boston Transcript for October 14, 1893.

²Acuce or Acoma. The route taken by Alvarado was not the same as that followed by Coronado, who went by way of Matsaki. Alvarado's course was the old Acoma trail which led directly eastward from Hawikuh or Ojo Caliento.

³Day of the nativity of the Blessed Virgin, September 8. This was the Tiguex or present Rio Grande.

lages. The houses are of earth, two stories high; the people have a good appearance, more like laborers than a warlike race; they have a large food supply of corn, beaus, melons, and fowl in great plenty; they clothe themselves with cotton and the skins of cows and dresses of the feathers of the fowls; they wear their hair short. Those who have the most authority among them are the old men; we regarded them as witches, because they say that they go up into the sky and other things of the same sort. In this province there are seven other villages, depopulated and destroyed by those Indians who paint their eyes, of whom the guides will tell Your Grace; they say that these live in the same region as the cows, and that they have corn and houses of straw.

Here the people from the outlying provinces came to make peace with me, and as Your Grace may see in this memorandum, there are 80 villages there of the same sort as I have described, and among them one which is located on some streams; it is divided into twenty divisions, which is something remarkable; the houses have three stories of mud walls and three others made of small wooden boards, and on the outside of the three stories with the mud wall they have three balconies; it seemed to us that there were nearly 15,000 persons in this village. The country is very cold; they do not raise fowls nor cotton; they worship the sun and water. We found mounds of dirt outside of the place, where they are buried.

In the places where crosses were raised, we saw them worship these. They made offerings to these of their powder and feathers, and some left the blankets they had on. They showed so much zeal that some climbed up on the others to grasp the arms of the cross, to place feathers and flowers there; and others bringing ladders, while some held them, went up to tie strings, so as to fasten the flowers and the feathers.

TESTIMONY CONCERNING THOSE WHO WENT ON THE EXPEDITION WITH FRANCISCO VAZQUEZ CORONADO¹

At Compostela, on February 21, 1540, Coronado presented a petition to the viceroy Mendoza, declaring that he had observed that certain persons who were not well disposed toward the expedition which was about to start for the newly discovered country had said that many of the inhabitants of the City of Mexico and of the other cities and towns of New Spain, and also of Compostela and other places in this province of New Galicia were going on the expedition at his request or because of inducements offered by him, as a result of which the City of Mexico and New Spain were left deserted, or almost so. Therefore, he asked the viceroy to order that information be obtained, in order that the truth might be known about the citizens of New Spain and of this province who were going to accompany him. He declared that there were very few of these, and that they were not going on account of any attraction or inducement offered by him, but of their own free will. and as there were few of them, there would not be any lack of people in New Spain. And as Gonzalo de Salazar, the factor or royal agent. and Pero Almidez Cherino, the veedor or royal inspector of His Majesty for New Spain, and other citizens of Mexico who knew all the facts and had the necessary information, were present there. Coronado asked His Grace to provide and order that which would best serve His Majesty's interests and the welfare and security of New Spain.

The viceroy instructed the licenciate Maldonado, oidor of the royal audiencia,² to procure this information. To facilitate the hearing he provided that the said factor and veedor and the regidores, and others who were there, should attend the review of the army, which was to be held on the following day. Nine of the desired witnesses were also commanded by Maldonado to attend the review and observe those whom they knew in the army.

On February 263 the licentiate Maldonado took the oaths of the witnesses in proper form, and they testified to the following effect:

Hernand Perez de Bocanegra, a citizen of Mexico, stated that he had been present on the preceding Sunday, at the review of the force which the viceroy was sending for the pacification of the country recently discovered by the father provincial, Fray Marcos de Niza, and that he

^{&#}x27;Translated freely and abridged from the depositions as printed in Pacheco y Cardenae, Documentos de Indias, vol. xiv, p. 373. See note on page 377. The statements of the preceding witnessees are usually repeated, in effect, in the testimony of those who follow.

²Judge of the highest court of the province.

⁸Thursday.



A NATIVE OF PECOS

had taken note of the force as the men passed before him; and at his request he had also been allowed to see the list of names of those who were enrolled in the army; and he declared that in all the said force he did not recognize any other citizens of Mexico who were going except Domingo Martin, a married man, whom he had sometimes seen living in Mexico, and provided him with messengers; and one Alonso Sanchez, who was going with his wife and a son, and who was formerly a shoemaker; and a young man, son of the bachiller Alonso Perez, who had come only a few days before from Salamanca, and who had been sent to the war by his father on account of his restlessness; and two or three other workmen or tradespeople whom he had seen at work in Mexico, although he did not know whether they were citizens there; and on his oath he did not see in the whole army anyone else who was a citizen of Mexico, although for about fourteen years he had been a citizen and inhabitant of that city, unless it was the captain-general, Francisco Vazquez de Coronado, and Lopez de Samaniego the army-master; and, moreover, he declared that he felt certain that those above mentioned were going of their own free will, like all the rest.

Antonio Serrano de Cardona, one of the magistrates of Mexico, who was present from beginning to end of the review of the preceding Sunday, testified in similar form. He said that Alonso Sanchez had formerly been a citizen of Mexico, but that for a long time his house had been empty and he had traveled as a trader, and that he was going in search of something to live on; and one Domingo Martin was also going, who formerly lived in Mexico, and whose residence he had not known likewise for a long time, nor did he think that he had one, because he had not seen him living in Mexico. He did not think it would have been possible for any citizens of Mexico to have been there whom he did not know, because he had lived in Mexico during the twenty years since he came to Mexico, and ever since the city was established by Christians, and besides, he had been a magistrate for fifteen years. And besides, all those whom he did see who were going, were the most contented of any men he had ever seen in this country starting off for conquests. After the force left the City of Mexico, he had been there, and had noticed that it was full of people and that there did not seem to be any scarcity on account of those who had started on this expedition.

Gonzalo de Salazar, His Majesty's factor for New Spain, and also a magistrate of the City of Mexico, declared that the only person on the expedition who possessed a repartimiento or estate in New Spain was the captain-general, Vazquez de Coronado, and that he had noticed one other citizen who did not have a repartimiento. He had not seen any other citizen of Mexico, nor of New Spain, although one of the greatest benefits that could have been done New Spain would have been to draw off the young and vicious people who were in that city and all over New Spain.

Pedro Almidez Cherino, His Majesty's veedor in New Spain, had, among other things, noted the horses and arms of those who were going, during the review. He had noticed Coronado and Samaniego, and Alonso Sanchez and his wife, whom he did not know to be a citizen, and Domingo Martin, who was away from Mexico during most All the rest of the force were people without settled of the year. residences, who had recently come to the country in search of a living. It seemed to him that it was a very fortunate thing for Mexico that the people who were going were about to do so because they had been injuring the citizens there. They had been for the most part vicious young gentlemen, who did not have anything to do in the city nor in the country. They were all going of their own free will, and were very ready to help pacify the new country, and it seemed to him that if the said country had not been discovered, almost all of these people would have gone back to Castile, or would have gone to Peru or other places in search of a living.

Servan Bejarano, who had been in business among the inhabitants of Mexico ever since he came to that city, added the information that he knew Alonso Sanchez to be a provision dealer, buying at wholesale and selling at retail, and that he was in very great need, having nothing on which to live, and that he was going to that country in search of a living. He was also very sure that it was a great advantage to Mexico and to its citizens to have many of the unmarried men go away, because they had no occupation there and were bad characters, and were for the most part gentlemen and persons who did not hold any property, nor any repartimientos of Indians, without any income, and lazy, and who would have been obliged to go to Peru or some other region.

Cristobal de Oñate had been in the country about sixteen years, a trifle more or less, and was now His Majesty's veedor for New Galicia. He knew the citizens of Mexico, and also declared that not a citizen of Compostela was going on the expedition. Two citizens of Guadalajara were going, one of whom was married to an Indian, and the other was single. As for the many young gentlemen and the others who were going, who lived in Mexico and in other parts of New Spain, it seemed to him that their departure was a benefit rather than a disadvantage, because they were leading vicious lives and had nothing with which to support themselves.

When these statements and depositions had all been duly received, signed, and attested, and had been shown to his most illustrious lordship, the viceroy, he ordered an authorized copy to be taken, which was made by Joan de Leon, clerk of Their Majesties' court and of the royal audiencia of New Spain, the 27th of February, 1540, witnessed by the secretary, Antonio de Almaguer, and sent to His Majesty, to be laid before the lords of the council, that they might provide and order that which should be most serviceable to their interests.

A LIST OF WORKS

USEFUL TO THE STUDENT OF THE CORONADO EXPEDITION

The following list contains the titles of the books and documents which have been The following list contains the titles of the books and documents which have been found useful during the preparation of the preceding memoir on the Coronado expedition of 1540-1542. The works cited have helped, in one way or another, toward the formation of the opinions expressed in the Historical Introduction, and in them may be found the authority for the statements made in the introduction and in the notes to the translations of the Spanish narratives. It is hoped that no source of information of prime importance has been overlooked. The comments on the verticus beeks accordant degenerates are and documents are even as a presented themselves in the the various books, essays, and documents are such as suggested themselves in the

the various books, essays, and documents are such as suggested themselves in the course of the examination of the works in question.

References are given to the location of the more important documents, so far as these are available in the various collections of printed documents. The value of these sources has been discussed in the preceding pages, and these opinions are not repeated in this list. The titles of the printed books are quoted from the editions which came nearest to the authors' manuscripts, so far as these editions could be consulted. Reference is made also to the most available later editions, and to the English and French translations of Spanish, Italian, and Latin works. With hardly an exception, the titles are quoted from the volumes themselves, as they were found in the Harvard College Library or in the John Carter Brown Library of Providence. The Lenox Library of New York supplied such volumes as were not to be found in Cambridge, Boston, or Providence. bridge, Boston, or Providence.

Dr Justin Winsor and Mr F. W. Hodge have rendered very material assistance in giving this list such completeness as it possesses. To Mr Hodge especially are due many of the titles which relate to the ethnological and archeological aspects of

the subject.

Abelin, Johann Phillip; pseud. Johann Ludwig Gottfriedt.

Newe Welt vnd Americanische Histo-rien.—Franckfurt, M. DC. LV. Page560. Beechreibung der grossen Land-schäft Cibola.

Alarcon, Hernando.

De lo que hizo por la mar Hernando de Alarcon, que con dos nauios andaua por la costa por orden del Visorrey don Antonio de Mendoça. Herrera, Dec. vi, lib. ix, cap. xiii.

- Relatione della Navigatione & scoperta che fece il Capitano Fernando Alarcone per ordine dello Illustriseimo Signor Don Antonio di Mendozza Vice Re della nuoua Spagna.

Ramusio, 111, fol. 363-370, edition of 1556;

v 111, fol. 303 verso, edition of 1606.

- The relation of the nauigation and discouery which Captaine Fernando Alarchon made by the order of the right honourable Lord Don Antonio de Mendoça vizeroy of New Spaine. Hakluşt, III, 425-439, edition of 1600. This translation is made from Ramusio's text.
- Relation de la navigation et de la découverte faite par le capitaine Fernando Alarcon. Par l'ordre de . . . don Antonio de Mendoza.

Ternaux, 1x (Cibola volume), 299-348. From Ramueio's text.

Alarcon, Hernando-Continued.

- Relacion del armada del Marqués del Valle, capitaneada de Francisco de Ulloa . . . y de la que el virey de Nueva España envió con un Alarcon. Doc. de España, tv. 218-219. A very brief, probably contemporary, mention of the discovery of Colorado river.

Alvarado, Hernando de.

Relacion de lo que Hernaudo de Alva-rado y Fray Joan de Badilla descu-brieron en demanda de la mar del

Sur.—Agosto de 1540.

Doc. de Indias, III, 511-513. B. Sioith's Florida, 65-66. Translated in the Boston Transcript, 14 Oct., 1893, and on page 594

Alvarado, Pedro de.

Asiento y capitulaciones, entre el virey de Nueva España, D. Antonio de Mendoza, y el adelantado, D. Pedro de Alvarado, para la prosecucion del des-cubrimiento de tierra nueva, hecho por Fr. Márcos de Niza.—Pueblo de Tiripitio de la Nueva España, 29 No-

viembre, 1540.

Doc. de Indias, III, 351-362.

same collection, XVI, 342-355. See page 353

Proceso de residencia contra Pedro de Alvarado, . . . sacadas de los antiguos codices mexicanos, y notas y noticias . . . por D. Jose Fernando

mat 12 ... "

Alvarado, Pedro de-Continued.

Ramirez. Lo publica paleografiado del MS. original el Lic. Ignacío L.

Kayon.—Mexico, 1847.
A collection of documents of conciderable interest; with faceimile illustrations and portrait.

- See Carta del Obispo de Guatemala.

Ardoino, Antonio.

Examen apologetico de la historica narracion de los naufragios, peregri-naciones, i milagros de Alvar Nuñez Cabeza de Baca, en las tierras de la Florida, i del Nuevo Mexico.—Mad-

rid, 1736.

Barcia, Historiadores Primitivos, I (VI), pp. 50. See note under Cabeza de Vaca

Ayllon, Lucas Vazquez de.

Testimonio de la capitulacion que hizo con el Rey, el Licenciado Lucas Vaz-quez de Ayllon, para descubrir la tierra que está á la parte del Norte Sur, de la Isla Española, 35 á 37 gra-dos.—Valladolid, 12 Junio, 1523.— Presentó en Madrid, 31 Marzo, 1541. Doc. de Indias, XIV, 503-515.

Bancroft, George.

History of the United States. Author's latest revision.—New York, 1883.

For Coronado see Vol. 1, 32-37. Written from the documents translated in Ternaux,

Bancroft, Hubert Howe.

History of the Pacific states of North Listory of the Pacific states of North America.—San Francisco, 1882–1890.

34 volumes. Vol. v. Mexico, 11, 1521–1800.
Vol. x. North Mexican States, 1531–1800.
Vol. xu, Arizona and New Mexico, 1530–1888; pages 1-73 are devoted to Cabeza de Vaca and Coronado. The range of Mr H.

H. Bancroft's extensive literary labore has seriously interfered with the accuracy in etatement and the coundness of judgment which are so essential to satisfactory historical writing. His volumes, however, contain an immense number of references, often mentioning documentary cources and manuscript materials which are as yet practically beyond the reach of other students.

Bandelier, Adolph Francis (Alphonse). Historical introduction to studies among the sedentary Indians of New Mexico.—Santa Fé, N. M., Sept. 19,

Papers of the Archæological Institute of America, American series, 1, Boston, 1881. 2d odition, 1883, pp. 1-33. Relatos especially to the Coronado expedition. Cited in the preceding pages as Bandelier's Introduc-tion.

A visit to the aboriginal ruins in the

valley of the Rio Pecos.

Papers of the Archeological Institute of America, American eeries, 1, 1881, pp. 37-133.
In the same volume as the preceding outry.

- Eiu Brief über Akoma.

Das Ausland, 1884, No. XIII, pp. 241-243.

Report of an archæological tour in

Mexico in 1881.

Papers of the Archæological Institute of America, American series, II, Boston, 1884.

- Report by A. F. Bandelier on his investigations in New Mexico in the Bandelier, Adolph Francis (Alphonse)-Continued.

spring and summer of 1882.—High-land, Ill., Aug. 15, 1882.

Bulletin of the Archeological Instituts of America, I, Boston, Jan., 1883, pp. 13-33.

The historical archives of the Hemenway southwestern archæological expedition.

Congrès International des Américanistes, 1888, pp. 450-459.—Berlin, 1890.

Contributions to the history of the southwestern portion of the United States.

States.

Papers of the Archæological Institute of America, Am. series, v, and The Hemenway Southwestern Archæological Expedition, Cambridge, 1890. Cited in the preceding pages as Bandelier's Contributions. An invaluable work, the result of caroful doounentary study and of much experience in field work in the southwest. It will always serve as the foundation of all satisfactory study of the history of the Spaniarde in that portion of the United States.

Nation, N. Y., 31 Oct. and 7 Nov., 1889. (Nos. 1270, 1271.) Letters dated Santa Fé, October 15, 1889.

The ruins of Casas Grandes.
 Nation, N. Y., 28 Aug. and 4 Sept., 1890 (Nos. 1313, 1314).
 Lettere dated Santa Fé, Aug. 1, 11, 1890.

The Delight Makers.—New York, 1890.

A story, in which Mr Bandelier has por-trayed, with considerable success, the ways of life and of thinking among the Indiane of the New Mexican pueblos, before the ad-vent of Europeans.

- Fray Juan de Padilla, the first Catholic missionary and martyr in east-ern Kansas. 1542. American Catholic Quarterly Review, Philadelphia, July, 1890, xv, 551-565.

An outline of the documentary history of the Zuñi tribe.

fory of the Zuni tribe.

Journal American Ethnology and Archæology, itt, Boston, 1892, pp. 1-115. This work remained in manuscript for some years before it was printed. It contains many extracts from the contemporary narratives, in translation; that of Castañeda being taken from Ternaux's version. See note on page 389.

Final report of investigations among

-Final report of investigations among the Indians of the southwestern United States, carried on mainly in the years from 1880 to 1885.

Papers of the Archeological Institute of America. Cambridge; Part I, 1890; Part II, 1892.

The most valuable of all of Bandelier's memoirs on southwestern history and ethnology. It bears the same relation to the work of the American ethnologist as his Contributions do to that of the historical student. student.

- The "Montezuma" of the pueblo In-

American Anthropologist, Washington, Oct., 1892, v, 319.

– The Gilded Man.—New York, 1893. This work contains much valuable material concerning the early history of the continuest, but should be used with care, as it was edited and published during the author's absence in Peru. Bandelier, Adolph Francis (Alphonse)-Continued.

– La découverte du Nouveau-Mexique par le moine franciscain frère Marcos de Nice en 1539.

Revue d'Ethnographie, v (1888), 31, 117, 193 (50 pages).

-The discovery of New Mexico by Fray Marcos of Nizza.

Magazine of Western History, IV, Cleve-land, Sept., 1886, pp. 659-870. The same ma-terial was used in the articles in the Revue d'Ethnographie.

-Alvar Nuñez Caheza de Vaca, the first overland traveler of European descent, and his journey from Florida to the Pacific coast—1528-1536.

Magazine of Western History, 1v, Cleveland, July, 1886, pp. 327-336.

Barcia, Andres Gonzales.

Historiadores primitivos de las Indias Occidentales, que juntó, traduxo en parte, y sacó á luz, ilustrados con erudítas notas, y copiosos indices, el ilustrissimo Señor D. Andres Gonzalez Barcia, del Consejo, y Camara de S. M. Divididos en tres tomos.—Madrid, año MDCCXLIX.

These three folio volumes are made up of

very satisfactory reprints of a number of the narratives of the early Spanish con-querors of America. The Naufragios and Comentarios of Caheza de Vaca are in the firet volume

Ensayo cronologico, para la historia general de la Florida . . . desde 1512 hasta 1722, escrito por Don Gabriel de Cardenas z Cano.—Madrid, CIOIOCCXXIII.

The name on the title page is an auagram for that of S-Gonzalez Barcia. Florida, in this work, comprises all of America north of Mexico. The Ensayo was published with the Florida del Ynea of 1723.

Baxter, Sylvester.

The father of the pueblos.

Harper's Magazine, LXV, June, 1882, pp.

– An aborigiual pilgrimage. *Gentury Magazine*, 11 (XXIV), Auguet, 1882, pp. 526-536.

The old new world. An account of the explorations of the Hemeuway southwestern archæological expedi-tion.—Salem, Mass., 1888. Reprinted from the Boston Herald, April 15, 1888.

Begert, or Baegert, Jacob.

Nachrichten von der Amerikanischen
Halbinsel Californien: mit einem zweyfachen Anhang falscher Nach-richten. Geschrieben von einem zweyfachen Anhang falscher Nachrichten. Geschrieben von einem Priester der Gesellschaft Jesu, welcher lang darinn diese letztere Jahr gelebet hat. Mit Erlaubnuss der Öberen.—Mannheim, 1773.

Translated and arranged for the Smithsonian Institution by Charles Rau, of New York City, in the Smithsonian Reports, 1863, pp. 352-369; 1884, pp. 378-399. Reprinted by Rau in Papers on Anthropological Subjects, pp. 1-40.

pp. 1-40.

Benavides, Alonso de.

Memorial que Fray Ivan de Santander de la Orden de san Francisco, presenta a Felipe Qvarto, hecho por el Padre Fray Alonso de Benauides, Custodio qve ha sido de las pronincias, y conuersiones del Nueno-Mexico. - Madrid, M. DC. XXX

Translations of this valuable work were published in French at Bruxelles, 1631, in Latin at Salzburg, 1634, and in German at Salzburg, prohably also in 1834.

Benzoni, Girolamo

La historia del Mondo Nvovo.--(Colo-

phon) Veuetia, MDLXV.

Besides early Latin, Dutch, and German translations of Benzoni, there is an old Frenchedition (Geneva, 1579). An English translation was published by the Haklnyt Society in 1857.

Blackmar, Frank Wilson.

Spanish institutions of the southwest. -

Baltimore, 1891.
Johns Hopkins University Studies in His-torical and Political Science, extra volume, x.

- Spanish colonization in the south-Johns Hopkins University Studies, VIII, April, 1890, pp. 121-193.

The conquest of New Spain.

Agora, Lawrence, Kane., beginning Jan.,
1896. This series of papers is not yet completed.

Botero, Giovanni.

La prima parte delle relationi vniversali di Giovanni Botero Benese.-Berga-

mo, MDXCIIII.

For Ceuola and Quivira, libro quarto (p. 277). The text was considerably altered and amplified in the successive early editions. In the 1603 Spanish edition, fol. 141.

Bourke, John Gregory.
Snake dance of the Moquis of Arizona.—
New York and London, 1884.

Cabeza de Vaca, Alvar Nuñez.

La relacion que dio Aluar nuñez cabeça de vaca de lo acaescido . .. en la armada donde yua por gonernador Păphilo de narbaez.—(Colophon)

Paphilo de narbaez.—(Colophon)
Zamora, 6 Octubre, 1542.

This was reprinted, with the addition of the Comentarios... del Rio dela Plata, at Valladolid in 1555. It was translated by Ramusio, III, fol. 310-330 (ed. 1556), and was paraphrased into English, from Ramusio, by Purchas, Pilgrimes, Part IV, lib. VIII. chep. I, pp. 1499-1528. There is a useful note regarding the first edition of the Naufrajos and its author, in Harrisse, Bibliotheca Americana Vetustissima, p. 382. The Naufrajos and Comentarios were reprinted at Madrid in 1736, preceded by the Examen Apologetico of Ardoino (see entry under his name), and it is this edition which was included in Barcia's collection of 1749, the 1736 title pages heing preserved.

Relacion del viaje de Pánfilo de Narvaez al Rio de las Palmas hasta la punta de la Florida, hecha por el

tesorero Cabeza de Vaca.

Doc. de Indias, XIV, 265-279. Instruccion para el factor, por el Rey, pp. 265-269. Apparently an early copy of a fragment of the Naufragios.

(:

Cabeza de Vaca, Alvar Nuñez—Cont'd.
— Relation et naufrages d'Alvar Nuñez

Caheça de Vaca—Paris, 1837.
This French translation of the Naufragios forms volume vil of Ternanx's Voyages. The Commentaires are contained in volume vi. The translation is from the 1555 edition.

Relation of Alvar Nuñez Cabeça de - Kelation of Alvar Nuñez Cabeça de Vaoa, translated from the Spanish by Buckingham Smith.—New York, 1871. This English translation was printed at Washington in 1851, and was reprinted at New York, with considerable additions and a short sketch of the translator, shortly after Mr Smith's death. Chapters xxx-xxxvi were reprinted in an Old South Leaf-let, general series, No. 39, Boston.

- Relation of what befel the persons who escaped from the disasters that attended the armament of Captain

attended the armament of Captain Pamphilo de Narvaez on the shores and in the countries of the North.

Historical Mag. (Sept.-Dec., 1867), XII, 141, 204, 267, 347. Translated and condensed from an account printed in Ovisdo's Historia General, Lib. XXXV, cap.i-vi, which was sent to the Real Andiencis of Sancto Domingo by the four survivors of the expedition. See Introduction, p. 349 ante.

- Capitulacion que se tomó con Alvar Nuñez Cabeza de Vaca.—Madrid, 18 Marzo, 1540.
Doc. de Indias, xxiii, 8-33.

Cabrillo, Juan Rodriguez. See Paez, Juan.

Camus, Armand Gaston.

Mémoirs sur la collection des grands et petits voyages (de Théodors de Bry).—Paris, Frimaire an XI (1802). For "Cornado," see p. 176.

Cartas de Indias. Publicalas por primera vez el Ministerio de Fomento.-Madrid, 1877.

This splendid volume contains 108 letters, 29 of which are reproduced in facsimile, written from various portions of Spanish America during the XVI century. The in-diges contain a large amount of information concerning the people and places meu-

Cartas de Religiosos de Nueva España.

1539-1594.—México, 1886.

Volume I of Icazbalceta's Nueva Colección. The 26 lottere which make up this volume throw much light on the early civil and sconomical as well as on the ecclesiastical history of New Spain. The second volume of the Nueva Colection, entitled Códice Franciscano Siglo XVI, contains 14 additional lettere.

Castañeda, Pedro de.

Relacion do la jornada de Cibola con-puesta por Pedro de Castañeda do Naçera donde se trata de todos aque-

Naçera donds se trata de todos aque-llos poblados y ritos, y costumbres, la cual fue el año de 1540.

Printed for tho first time in the Four-teenth Annual Report of the Bureau of Eth-nology, pp. 414-460, from the manuscript in the Lenox Lihrary in Now York. This narrative bas been kuown chiefly through the French translation printed in 1838 by Henri Ternaux-Compans, the title of which follows.

Castañeda, Pedro de-Continued.

- Relation du voyage de Cibola entre-pris en 1540; ou l'on traite de toutes les peuplades qui habitent cette contrée, de leurs mœurs et coutumes, par Pédro de Castañeda de Nagera. Ternaux, Cibola, 1-246.

Castaño de Sosa, Gaspar.

Memoria del descubrimiento que Gaspar Castaño de Sosa, hizo en el Nuevo México, sisndo teniente de gobernador y capitan general del Nuevo Reino

de Leon.

Doc. de Indias, vol. xv, pp. 191-261. The exploring party started 27th July, 1590, and this report was presented to the Council 10th November, 1592.

Cervántes Salazar, Francisco. México en 1554: Tres diálogos latinos que Francisco Cervántes Salazar escribió é imprimió en México eu dicho año. Los reimprime, con tra-

cicho año. Los reimprime, con traduccion castellana y notas, Joaquin Garoia Icazhalceta—México, 1875.
Invaluable for anyone who wishes to understand the early social and sconomic conditions of Spanish America. The bibliography at the end of the volume is not only of great value as a guide to the study of this history, but it is of interest as a partial catalog of the library of Sr Garcia Icazbalceta.

Chapin, Frederick Hastings.
The land of the cliff-dwellers.—Boston,

Congrès International des Américanistes. Compte-rendu de la première session.

ompte-rendii de la première session.

Nancy, 1875; . . . Actas de la Novena
Reunión, Huelva, 1892-Madrid, 1894.

Many of the papers presented at the
meetinge of the Congrès des Américanistes,
have heen of the very greatest interest to
the American ethnologist and to the historian of early Spanish America. Several of
the papers presented at Berlin in 1866 are
entered under the authors' names in the
present list.

Coronado, Francisco Vazquez.

Symmario di lettere del Capitsno Francesco Vazquez di coronado, scritte ad vn Secretario del Illustriss. Don

ad vn Soeretario del Illustriss. Don Antonio di Mendozza Vicere della nuoua Spagna, Date à Culnacan, MDXXXIX, alli otto di Marzo.

Ramusio, III, fol. 354, ed. 1556. Tranelated in Ternaux, Cibola, app. v, pp. 349-351. The special value of those Italiaa translations of Spanish documents, to which reference is made in the present list, is due to the fact that in very many cases where Ramusio used original documents for his work lateratudents have been unable to discover any trace of the mauuscript sources.

Copia dello lettere di Francesco Vazquez di Coronado, gouernatore della nuoua Galitia, al Signor Antonio di Mendozza, Vicere della nuoua Spagna, date iu san Miehiel di Culnacan, alli

otto di Marzo, MDXXXIX.

Ramusio, III, fol. 354 verso, ed. 1556.

Translated in Ternaux, Oibola, app. v, pp. 352-354.

Coronado, Francisco Vazquez-Contid.

- Relatione che mandò Francesco Vazquez di Coronado, Capitano Generale della gente che fu mandata in nome di Sua Maesta al paese nouamente scoperto, quel che successe nel viaggio dalli ventidua d'Aprile di questo anno MDXL, che parti da Culiacan per innanzi, & di quel che troud nel paese doue andaua.—Dalla prouincia di Cenola & da questa città di Gra-

nata il terzo di Agosto, 1540,
Ramusio, III, fol. 359 (verso)-363, ed. 1556.
This letter is translated on pages 552-563 of
the present volume. See note on page 386.
An earlier English translation by Hakluyt
has the following title:

The relation of Francis Vazquez de Coronado, Captaine generall of the people which were sent to the Countrey of Cibola newly discouered, which he sent to Don Antonio de which he sent to Don Antonio de Meudoça viceroy of Mexico, of . his voyage from the 22. of Aprill in the yeere 1540. which departed from Culiacan forward, and of such things as hee found in the Countrey which he passed. (August 3, 1540.) Hakluyt, III, 373-380 (ed. 1600), or III, 446 (ed. 1800). Reprinted in Old South Leaflet, gen. eeries, No. 20. Boeton.

- Carta de Francisco Vazquez Coronado al Emperador, dándole cuenta de la espedicion á la provincia de Qui-vira, y de la inexactitud de lo referido á Fr. Márcos de Niza, acerca de aquel

a Fr. Marcos de Niza, acerca de aquei pais.—Desta provincia de Tiguex, 20 Octubre, 1541.

Doc. de Indias, 111, 363-369, and also XIII, 261-268. Translated on pagee 580-583 of the present volume, and also in American His-tory Leaflet, No.13. There is a French trans-lation in Ternaux, Cibola, app. v, p. 355-363. See note on page 580 ante.

- Traelado de las nuevas y noticias que dieron cobre el descobrimiento de una cibdad, que llamaron de Cibola, situada en la tierra nueva.-Año de

1531 [1541].

Doc. de Indias. XIX, pp. 529-532. Translated on pages 564-565 of the present volume.

 Relacion del suceso de la jornada que Francisco Vazquez bizo en el descu-brimiento de Cibola.—Año de 1531 [1541].

B. Smith, Florida, 147-154; Doc. de Indias, xiv, 318-329. Translated on pages 572-579 of the present volume. See the notes to that translation. Also translated in American History Leaflet, No. 13.

Cortés, Hernan.

Copia y relacion de los gastos y espensas que . . Fernando Cortés hizo eu el armada de que fué por capitan Cristóbal Dolid al Cabo de las Se hizo á primero Higueras de Agosto de 1523.—Fecho en México, 9 Hebrero 1529.

Doc. de Indias, xu, 386-403. This document is printed again in the same volume, pp. 497-510.

Cortés, Hernan—Continued.

— Título de capitan general de la Nueva-España y Costa del Sur, expedido á favor de Hernan-Cortés por el Emperador Cárlos V.—Dada eu Barcelona, á 6 Julio, 1529.

Doc. de Indias, IV, 572-574, and also XII, - 384-386

- Título de marqués del Valle (de Guaxaca) otorgado á Hernando Cortés.—Barcelona, 6 Julio, 1529. Doc. de Indias, XII, 381-383
- Merced de ciertas tierras y solares en la Nucva Eepaña, hecha a Fernan Cor-tés, marqués del Valle, por el Empe-rador. Barcelona, 27 Julio, 1529. Doc. des Indias, XII, 376-378. It is printed also in Icazbalceta's Mexico, II, 28-29.
- Testimonio de una informacion hecha en México por el presidente y oydores de aquella audiencia, sobre el modo de contar los 23.000 indios, vasallos del Marqués del Valle, de que el Rey le habia hecho merced.—Temixtitan, 23 Febrero, 1531. Doc. de Indias, xvi, 548-555.

- Real provision sobre descubrimientos en el mar del Sur, y respuesta de Cortés á la notificacion que se le hizo de ella.—México, 19 Agosto, 1534; y respuesta, México, 26 Setiembre, 1534. Icazhalceta'e Mexico, 11, 31-40.
- Traelado de una provision de la Audiencia de México, dirigida á Hernan-Cortés, mandándole que no vaya á pacificar y poblar cierta isla del mar del Sur, insertando otra provision que con igual fecha se envió a Nuño de Guzmau, gobernador de la Nueva Galicia, para el mismo efecto, y diligencias hechas en apelacion do la misma.—Fecho en México, 2-26 Se-

tiembre, 1534. Doc. de Indias, XII, 417-429.

- Carta de Hernan Cortés al emperador, enviando un hijo suyo para servicio del príncipe.—Desta Nueva Spaña, diez de Hebrero, 1537. Doc. de Indias, 11, 568-569.
- Carta de Hernau Cortés, al Consejo Carta de Hernau Cortes, al Coneejo de Indias, pidiendo ayuda para continuar sus armadas, y recompensa para eus servicios, y dando algunas noticias sobre la constitucion de la propiedad de las tierras entre los indios.—México, 20 Setiembre, 1538.

 Doc. de Indias, III, 535-543.
- Carta de Hernan Cortés al Emperador.-De Madrid a xxvi de Junio de 1540.

Doc. Inéd. España, CIV, 491-492.

- Memorial que dió al Rey el Marqués del Valle en Madrid á 25 de junio de 1540 sobre agravios que le había hecho el Virey de Nueva España D. Antonio de Mendoza, estorbándole la prosecucion del descubrimiento de las costas é islas del mar del Sur que le perteneCortes. Hernan-Continued.

cia al mismo Marqués segun la ca-pitulacion hecha con S. M. el año de 1529, á cuyo efecto habia despachado ya cuatro armadas, y descubierto con ellas por sí y por sus capitanes mu-chas tierras é islas, de cuyos viajes y el suceso que tuvo hace una relacion sucinta.

Doc. Inéd. España, IV, 209-217.

- Memorial dado á la Magestad del Cesar D. Cárlos Quinto, Primero de España, por el Sr. D. Hernaudo Corestos reinos, en que hace presentes sus dilatados servicios en la conquista de Nueva España por los que pide las mercedes que contiene el mismo.

Doc. Inéd. España, 1v, 219-232. "No tisne fechs. . . despues de 1541."

- Peticion que dió Don Hernando Cor-tés contra Don Antonio de Mendoza, Virey, pidiendo residencia contre él. Icazbalceta, Mexico, 11, 62-71. About 1542-
- Historia de Nueva-España, escrita por Hernan Cortés, aumentada con otros documentos, y notas, por Don Francisco Antonio Lorenzana.—México, 1770.

xico, 1770.

See pags 325 and the map; "Domingo del Castillo Piloto me Fectten Mexico año . . . M. D. XLI." This volume contains the letters of Cortes to the Spanish King, for a bibliographic account of which see Sabin's Dictionary of American Books. These dispatches may also be conveniently consulted in volume 1 of Barcia, Historiadores.

The above cutries are chiefly such as are of interest for their bearing on the troubles between Cortes and Mendoza, which were very closely connected with the history of the Coronado expedition. The best guide to the study of the personal history and the conquests of Cortes is found in Winsor's America, 11, pages 397-430.

Cushing, Frank Hamilton.

Zuni fetiches.

Second Annual Report of the Bureau of Ethnology, 1880-81, pp. 9-45.

- A study of pueblo pottery as illus-Fourth Annual Report of the Bureau of Ethnology, 1882-83, pp. 467-521.

-Preliminary notes on the origin, working hypothesis and primary researches of the Hemenway south-

western archæological expedition.

Congrès International des Américanistes,
700 session, 1888, pp. 151-194. Berlin, 1890.

- Zuñi breadstuff.

The Millstone, Indianapolis, Jan., 1884, to Ang., 1885.

Outlines of Zu\(\bar{n}\)i creation myths.
 Thirteenth Annual Report of the Bureau of Ethnology, 1891-92, pp. 321-447.

Davila, Gil Gonzalez.

Teatro eclesiastico de la primitiva iglesia de las Indias Occidentales, vidas de svs arzobispos, obispos, y cosas Davila, Gil Gonzalez-Continued. memorables de svs sedes.-Madrid, M.DC.XLIX.

These two volumes are a valuable source of biographical and other ecclesiastical information, for much of which this is perhaps the only authority.

Davis, William Watts Hart.

The Spanish conquest of New Mexico .-

Doylestown, Pa., 1869.
The first 230 pages of this volume contain a very good outline of the narratives of the explorations of Cabeza de Vaca, Fray Marcos, and Coronado.

- The Spaniard in New Mexico.

Papers of the American Historical Association, III. 1889, pp. 164-176. A paper read hefore the association, at Boston, May 24, 1897 1887.

De Bry, Theodore, See Abelin.

Diaz del Castillo, Bernal

Historia verdadera do la conqvista de la Nveva España, escrita por vno de sus conquistadores.-Madrid,

This interesting work, which countersets many of the impressions given by the dispatcher of Cortes, was reprinted in 1632 and again in 1795, 1837, 1854, and in volume XXVI (Madrid, 1853) of the Bibl. de Autores Españoles. It was translated into English by Keating, London, 1800, reprinted at Salem, Mass., 1803; and by Lockbart, London, 1844.

Discurso y proposicion que se hace á Vuestra Magestad de lo tocante á los descubrimientos del Nuevo México por sus capítulos de puntos difereutes.

Doc. de Indias, XVI. 38-66.

Documentos de España.

Coleccion de documentos inéditos para la historia de España.-Madrid, 1842 (-1895).

1842 (-1895).

There are now (1895) 112 volumes in this series, and two or three volumes are usually added each year. A finding list of the titles relating to America, in volumes 1-Cx, prepared by G. P. Winship, was printed in the Bulletin of the Boston Public Library for (tetober, 1894. A similar list of titles in the Pacheco y Cardenas Coleccion is in preparation. Cited as Doc. Intd. España.

Documentos de Indias. See Pacheco-Cardenas.

Donaldson, Thomas.

Moqui Pueblo Indians of Arizona and

Odd Pueblo Indians of Arizona and Pueblo Indians of New Mexico.

Extra Census Bulletin, Washington, 1893. This "special expert" report on the numbers and the life of the southwestern village Indians contains a large number of reproductions from photographs showing the people and their homes, which render it of very considerable interest and usefulness. The text is not reliable.

Drake, Francis. See Fletcher, Francis.

Emory, William Hemsley.

Notes of a military reconnoissance from Fort Leavenworth, in Missouri, to San Diego, in California.—Washington, 1848.

Ex. Doc. 41, Thirtieth Congress, first ses-

Espejo, Antonio de.

Expediente y relacion del viaje que hizo Antonio de Espejo con catorce soldados y un religioso de la órden de San Francisco, llamado Fray Au-gustin Rodriguez; el cual debía de entender en la predicacion de aquella

Doc. de Indias, xv, 151-191. See also page 101 of the same volume.

- El viaie qve bizo Antonio de Espeio en el anuo de ochenta y tres: el qual con sus companneros descubrieron vna tierra en que hallaron quinze Prouincias todas llenas de pueblos, y de casas de quatro y cinco altos, a quien pusieron por nombre El nueuo Mexico.

Mexico.

Hakluyt, III. 383-389 (ed. 1600). The Spanish text is followed by an English translation, pp. 390-396. Asatisfactory monograph on the expedition of Espejo, with annotated translations of the original narretives, would he a most desirable addition to the literature of the southwest.

Evans, S. B.

Observations on the Aztecs and their probable relations to the Pueblo Indians of New Mexico.

Congrès International des Américanistes, 7mº ecseion, 1888, pp. 226-230. Berlin, 1890.

Fernández Duro, Cesáreo.

Don Diego de Peñalosa y su descubrimiento del reino de Quivira. Informe presentado á la Real Academia de la

Historia. — Madrid, 1882.

On page 123 the author accepts the date 1531 as that of an expedition under Coronado, from the title of the Relacion del Suceso, misprinted in volume xrv, 318, of the Doc. de Indias.

Ferrelo, Bartolome. See Paez, Juan.

Fewkes, Jesse Walter.

- A few summer ceremonials at Zuñi
 - Journal American Ethnology and Archæ-ology, 1, Boston, 1891, pp. 1-61.
- A few summer ceremonials at the Tusayan pueblos. Ibid., 11, Boeton, 1892, pp. 1–159.
- Reconnoissance of ruins in or near the Zuñi reservation.
- Thid., I, pp. 95-132; with map and plan.
- A report on the present condition of a ruin in Arizona called Casa Grande.

Ibid, II, pp. 179-193.

- The snake ceremouials at Walpi.

Journal American Ethnology and Archæ-

Journal American Ethnology and Arche-ology, IV, 1894.
With map, illustrations, and an excellent bihliography of this peculiar ceremonial, which Dr Fawkes has studied with much care, under most favorable circumstances.

care, under most favorable circumstances.

The four volumes of the Journal of American Ethnology and Archæology represent the main results of Dr Fewkes' studies at Zuñi and Tusayan, under the auepices of the Hemenway Southwestern Archæological Expedition, of which be was the head from 1889 to 1895. Besides the Journal, the Hemenway expedition resulted in a large collection of Pueblo pottery and ceremonial

Fewkes, Jesse Walter—Continued. articles, which are, in part, now displayed in the Peahody Mueeum at Cambridge, Massachusetts.

- The Wa-wac-ka-tei-na. A Tusayan

foot race.

Bulletin Essex Institute, XXIV, Nos. 7-9, Salem, July-Sept., 1802, pp. 113-133.

- · A-wá-to-bi: An archæological veri-fication of a Tusayan legend. American Anthropologist, Oct., 1893.
- The prebistoric culture of Tusayan. American Anthropologist, May, 1896
- A study of summer ceremonials at

A study of summer ceremonials at Zuñi and Moqui pueblos.

Bulletin Essex Institute, XXII, Nos. 7-9, Salem, July-Sept., 1890, pp. 89-113.

Consult, also, many other papere by this authority ou all that pertains to the ceremonial life of the Pueblo Indians, in the American Anthropologist, Weshington, and Journal of American Folk-Lore, Boston.

Fiske, John.

The discovery of America, with some account of ancient America and the Spanish conquest.—Cambridge, 1892.

Coronado and Cibola, 11, 500-510,

Fletcher, Francis.

The world encompassed by Sir Francis Drake. . . . Carefully collected out of the notes of Master Francis Fletcher preacher in this imploy-

ment.—London, 1628.

Reprinted in 1635 and 1652, and in 1854 by the *Hakluyt Society*, edited by W. S. W. Vaux.

Gallatin, Albert.

Ancient semi-civilization of New Mexico, Rio Gila, and its vicinity.

Transactions American Ethnological Society, 11, New York, 1848, pp. liii-xcvii.

Galvano, Antonio.

Tratado . . dos diuersos & desuayrados caminbos, . . . & assi de todos os descobrimentos antigos & modernos, que são feitos ate a era de mil & quinhentos & cincoenta.—(Colo-

A quinnent of a cincoents.—(Colophon, 1563.)

This work was reprinted at Lisboa in 1731.

An English translation was published by Hakluyt, London, 1601. The Portuguese and English texts were reprinted by the Hakluyt Society, edited by vice-admiral Bethune, London, 1862. For Coronado's expedition, see pages 226–229 of the 1862 edition.

Garcilaso de la Vega, el Ynca.

La Florida del Ynca. Historia del Adelantado de Soto . . . y de otros heroicos caualleros Españoles

ouros neroicos caualleros Españoles è Indios.—Lisbona, 1605.

For an English version, see Barnard Shipp's History of Hernando de Soto and Florida, Philadelphia, 1881. There were several early French editions. The Spanish was reprinted at Madrid in 1723, and again in 1803

· Primera parte de los commentarios reales, que tratan del origen de los Yncas, reyes que fveron del Perv, de sv idolatria, leyes, y gouierno en paz Garcilaso de la Vega, el Ynca—Cont'd. y en guerra: de sus vidas y conquis-tas, y de todo lo que fue aquel Impe-rio y su Republica, antes que los Españoles passarau a el.—Lisboa, M. DCIX.

 Historia general del Perv. Trata el descybrimiento del, y como lo ganaron los Españoles. Las guerras ciuiles que luuo entre Picarros, y Almagros, sobre la partija de la tierra. Castigo y leuantamiento de tiranos: y otros sucessos particulares que en la historia se contienen.—Cor-

que en la historia se contienen.—Cordoua, 1616.

La II parte de los commentarios reales del Perú. Segunda impresion; Madrid, 1721—23. The two parts were "rendred into English, by Sir Pavl Rycavt, Kt." London, 1688. A new translation, with notes by Clements R. Markham, was published by the Hakluyt Society, London, 1869 and 1871.

Gatschet, Albert Samuel.

Classification into seven linguistic stocks of western Indian dialects con-

tained in forty vocabularies.
U. S. Geol. Survey West of the 100th Meridian, VII, 399-485, Washington, 1879.

- Zwölf sprachen aus dem siidwesten Nordamerikas.—Weimar, 1876.

Girava, Hieronymo.

Dos libros de cosmographia compuestos nueuaniente por Hieronymo Giraua Tarragones, —en Milan, M. D. LVI. See p. 230 for Ciuola.

Gomara, Francisco Lopez de.

Primera y segunda parte de la historia general de las Indias con todo el descubrimiento y cosas notables que han acaecido dende que se ganarou ata el año de 1551. Con la coquista de Mexico y de la nueua España.—En Cara-

xico y de la nueua España.—En Caragoça, 1553 (1552).

Thore were at least fifteen editions of Gomara's three works printed during the years 1552 to 1555. Before the end of the century translations into French and Italian had been reprinted a corre of times. English translations of the Conquest of the Indies were printed in 1578 and 1596. For Coronado, see cap. CCXII-CCXV of the Historia de las Indias. Chaptere 214-215 wore translated by Hakluyi, 111, 380-382 (ed. 1600), or 111, 454 (ed. 1810).

Gottfriedt, Johann Ludwig. See Abelin, Johann Phillip.

Guatemala, Obispo de. Carta del Obispo de Guatemala á Su Magestad, en que ee refiere á lo que de México escribirán sobre la muerte del adelantado Alvarado, y habla de la gobernacion que se le encomendó y de los cargos de su mitra.—De San-tiago de Guatemala 20 Febrero, 1542. Doc. de Indias, XIII, 288-280.

Guzman, Diego.

Relacion de lo que yo Diego de Guzman he descobierto en la costa de la mar del Sur, por Su Magestad y por el ilustre señor Nuño de Guzmau, gobernaGuzman, Diego-Continued. dor de la Nueva Galicia.—Presentó en el Consejo de Iudiae, 16 Marzo 1540. Doc. de Indias, xv, 325-340. This expedi-tion was made during the autumn of 1533.

Guzman, Nuño de.

Provanza ad perpetuan, sohre lo de la villa de la Purificacion, de la gente que alli vino con mano armada.—En Madrid á 16 de Marzo de 1540 la presentó en el Consejo de las Indias de Su Magestad, Nuño de Guzman. Doc. de Indias, xv1, 539-547.

- Fragmentos del proceso de residen-cia instruido contra Nuño de Guzman, en averiguacion del tormento y muerte que mandó dar a Caltzontzin, rey de Mechoacan.

In Proceso. . Alvarado (ed. Ramirez y Rayon) pp. 185-278. The full title is entered under Alvarado.

Hakluyt, Richard.

The principal navigations, voiages, traffiques and discoueries of the English nation . . . Deuided into three seuerall volumes.—London,

1598.
The third volume (1600) contains the narratives which relate to Cibola, as well as those which refer to other portions of New Spain. There was an excellent reprint. London, 1809-1812, which contained all the pieces which were omitted in some of the earlier editions, with a fifth volume containing a number of rare pieces not easily available elsewhere. The changes made by the editor of the 1890 edition render it almost a new work. The title is as follows:

- The principal navigations, voyages, traffiques, and discoveries of the English nation. Collected by Rich-ard Hakluyt, preacher, and edited by Edmund Goldsmid.—Edinburg, 1885-

Sixteen volumes. Vol. XIV; America, part iii, pp. 59-137, contains the Cibola nar-

Hakluyt Society, London.

This most useful society began in 1847 the publication of a series of volumes containing careful, annotated translations or reprints of worke relating to the "navigations, voyages, traffics, and discoveries" of Europeans during the period of colonial expansion. The work has been continued without scrious interruption since that date. Ninety-seven volumes have been issued with the society's imprint, including the issues for 1895. Several of these are entered in the present liet under the names of the respective authors.

Hale, Edward Everett.

Corouado's discovery of the seven cities.

Proceedings American Antiquarian Society, Worcester, new series 1, 238-245, (April, 1881.) Includes a letter from Lieut John G. Bourke, arguing that the Cibola pueblos were the Moki villages of Tueayan, in Arizona.

Haynes, Henry Williamson.

Early explorations of New Mexico.
Wineor's Narrative and Critical History
of America, 11, 473-503.

Havnes, Henry Williamson-Continued. - What is the true site of "the seven cities of Cibola" visited by Coronado

in 1540?

Proceedings American Antiquarian Society, Worcester, new series, 1,421-435 (Oct., 1881).

1881).

The revival of interest in the early history of the southwestern United States has been, in no slight measure, due to the impetus given by Professor Haynes of Boston. He was most active in furthering the researches of Mr Bandelier, under the auspices of the Archæological Institute of America, and to his carsful editorial supervision a large part of the accuracy and the value of Mr Bandelier's printed reports and communications are due.

Herrera, Antonio de.

Historia general de los hechos de los

Castellanos en las islas y tierra firme del mar oceano. —Madrid, 1601-1615.

There is a French translation of three Decades of Herrera, printed between 1659 and 1671, and an English translation of the same three decades, by Captain John Stevene, London, 1725-26, and reissned in 1740, in which the arrangement of the work is altered. The most available and also the best edition of the Spanish is the admirable reprint issued at Madrid by Barcia, in 1730. Some titles are dated as early as 1726, being altered as successive delays hindered the completion of the work. For Coronado, see decada vi, lihro v, cap. ix, and dec. vi, lib. ix, cap. xi-xv.

Hodge, Frederick Webb.
A Zuñi foot race.
Am. Anthropologist, III, Washington, July, 1890.

- Prehistoric irrigation in Arizona. Ibid., vi, July, 1893.
- The first discovered city of Cibola. Ibid., VIII, April, 1895.
- The early Navajo and Apache. Ibid., vin, July, 1895.
- Pueblo snake ceremonials.
 Ibid., IX, April, 1896.

Holmes, William Henry.

Report on the ancient ruins of south-western Colorado.

Tenth Annual Report of the (Hayden) U. S. Geol. Survey. Washington, 1876.

- Illustrated catalogue of a portion of the collections made . . . during the field season of 1881.

 Third Annual Report of the Bureau of Ethnology, 1881-82, pp. 427-510.
- Pottery of the ancient Pueblos.
 Fourth Annual Report of the Bureau of Ethnology, 1882-83, pp. 265-360.

Icazbalceta, Joaquin Garcia. Coleccion de documentos para la his-toria de México. (2 tomos).—México, 1858-1866.

Cited in the preceding pages as Icazbalceta's Mexico.

- Nueva colección de documentos para la historia de México. (5 tomos).-

México, 1886-1892. Cited as Icazbalceta's Nueva coleccion.

Icazbalceta, Joaquin Garcia-Continued. - Don Fray Juan de Zumárraga primer

obispo y arzobispo do México. Estudio biográfico y bibligráfico. Con un apéndice de documentos inéditos

un apéndice de documentos inéditos 6 raros.—México, 1881.

Ses also the entrice under Cervantes de Salazar, Mendieta, Mota Padilla, for worke cdited by Señor Icazhalceta. Possessed of ample means and scholarly tastes, untiring industry and great historical and literary ability, Señor Garcia Icazhalceta will always be one of the masters of Spanish-American history. The extent of his researches, the accuracy and care which characterize all of his work, and the breath and insight with which he treated whatever subject attracted him, leave little for future students to desire. The more intimate the student becomes with the first century of the history of New Spain, the greater is his appreciation of the loss caused by the death of Señor Garcia Icazbalcsta.

Informacion del virrey de Nueva España, D. Antonio de Mendoza, de la gente que va á poblar la Nueva Galicia con Francisco Vazquez Coronado, Gobernador de ella.— Compostella, 21–26 Febrero 1540.

Doc. de Indias, XIV, 373-384. Partly translated on pp. 596-597 ante.

Informacion habida ante la justicia de la villa de Sau Cristóbal de la Habana, por do consta, el visorey (Mendoza) haber mandado é personado que na-víos algunos de los quél embíaba [no] tocasen en la dicha villa, a fin é causa que no diesen noticia del nuevo descobrimiento al Adelantado (de Soto).—12 Noviembre, 1539 en Ha-bana. Presentó en Madrid, 23 Diciembre, 1540.

Doc. de Indias, xv, 392-398. Ses page 370

Jaramillo, Juan.

Relacion hecha por el capitan Juan Jaramillo, de la jornada que habia hecho ala tierra nueva en Nueva España y al descubrimiento de Cibola, yendo por general Francisco Vazquez Coronado.

COTOHAGO.

Doc. de Indias, XIV, 304-317. B. Smith's
Florida, 154-163. Translated on pagee 584593 ante. There is a French translation in
Ternaux, Cibola, app. vi, 364-382.

King, Edward; Viscount Lord Kingshorough.

Antiquities of Mexico: comprising facsimiles of ancient Mexican paintings and hieroglyphics . . . illustrated and hieroglyphics . . . illustrated by many valuable inedited manu-scripts.—Mexico and London, 1830— 1848.

Nins vols. Bosides the reproductions of Mexicsn hieroglyphic writings, for which this magnificant work is best known, the later volumes contain a number of works printed from Spanish manuscripts. Despits the statement on the last page of many copies, the work was never completed, Motolinie's Historia breaking off abruptly in the midst of the text. See the note under King, in Sabin's Dictionary of American Books.

Kretschmer, Konrad.

Cretschmer, Konrad.

Die Entdeckung Amerika's in ihrer Bedeutung für die Geschichte des Weltbildes.—Berlin, 1892.

Festschriftder Gesellschaft für Erdkundo zu Berlin zur vierhundertjährigen Feier der Entdeckung Amerika's. The atlas which accompanies thie valuable etudy is made up of a large number of admirable faceimiles and copies of early maps, some of which are reproduced in the present memoir. It is certainly the best single book for the student of early American cartography. graphy.

Ladd, Horatic Oliver.
The story of New Mexico.—Boston, (1892).

For Nica and Coronado, see pp. 19-72.

Leyes y ordenançae nueuamēte hechae por su magestad pa la gouernacion de las Indias y buen tratamiento y conseruacion de los Indios: que so han de guardar en el consejo y audiécias reales q en el consejo y audiécias reales q en ellas residen: y por todos los otros gouernadores, juezes y personas particulares dellas.—(Colophon) Alcala de Henares, M. D. XLIII.

These "New Laws" were reprinted in 1585 and again in 1603. A new edition, with English translation and an introduction by Henry Stevens and F. W. Lncas, was issued in London, 1893. The Laws are printed in Icazhalceta, Mexico, 11, 204-227.

See Recopilacion.

Lummis, Charles F.

- Some strange corners of our country. -New York, 1892.
- -The land of poco tiempo.-New York, . 1893.
- The Spanish pioneers .- Chicago, 1893.
- The man who married the moon and other Pueblo Indian folk-stories.— New York, 1894.

Mallery, Garrick.
Sign language among North American
Indians compared with that among other peoples and deaf mutes.

First Annual Report Bureau of Ethnology, 1879-80, pp. 263-552. Fully illustrated.

Matthews, Washington.

Human bones of the Hemenway collec-tion in the United States Army Med-

ical Museum,

Memorrs National Academy of Sciences,
vol. VI, pp. 139-286, LIX plates. Washington, 1893.

Mendieta, Fray Gerónimo de. Historia eclesiástica Indiana; obra escrita á fines del siglo XVI, '. . . la publica por primera vez Joaquin Garcia Icazbalceta.—México, 1870.

Mendoza, Antonio de.

- Lo que D. Antonio de Mendoza, vi-rey y gobernador de la Nueva Spaña y presidente en la nueva audiencia y chancillería real que en ella reside, demas de lo que por otra instrucMendoza, Antonio de-Coutinued.

cion se le ha mandado hacer por mandado de S. M.—Barcelona, 17 Abril, 1535.

Doc. de Indias, XXIII, 423-425.

- Lo que D. Antonio de Mendoza vi-sorey y gobernador de la provincia de la Nueva Spaña, ha de hacer en servicio de Dios y do esta república, demas de lo contenido en sus poderes y comisiones, por mandado de S. M.-Barcelona, 25 Abril, 1535.

Doc. de Indias, XXIII, 426-445.

- Lo que don Antonio de Mendoza virey é gobernador de la Nueva Spaña y presidente de la real audiencia, ha de hacer en la dicha tierra, por mandado de S. M.—Madrid, 14 Julio, 1536.

Doc. de Indias, XXIII, 454-467.

-Carta de D. Antonio de Meudoza á la emperatriz, participando que vienen a España Cabeza de Vaca y Francisco Dorantes, que se escaparon de la armada de Pánfilo de Narvaez, á hacer relaciou de lo que en ella sucedió.-Méjico, 11 Hebrero 1537. Doc. de Indias, xiv, 235-236.

- Provisiou dada por el virey don Antonio de Mendoza al reverendo y magnífico señor Don Vasco de Quiroga, obispo electo de Mechoacan y oidor de Méjico, para contar los vasallos del marqués del Valle, Don Hernaudo Cortés. — Méjico, á 30 Noviembre, 1537.

 Doc. de Indias, XII, 314-318.
- Carta de D. Antonio de Mendoza, virey de Nueva España, al Empera-dor, dándole cuenta de varios asuntoe de su gobierno.—De México, 10 Diciembre, 1537.

 Doc. de Indias, 11, 179-211. B. Smith, Florida, 119-139, with faceimile of Mendoza's signature.

- Instruccion de don Antonio de Men-

- Instruction de don Autonio de Mendoza, visorey de Nueva España, (al VFray Marcos de Niza).

Doc. de Indias, III, 325-328, written previous to December, 1538. There is a French translation in Ternaux, Cibola, 249-253. A modern Euglish translation is in Baudelier, Contributions, 109-112.

- Lettere seritte dal illystrissimo signor don Antonio di Meudozza, vice re della nuoua Spagna, alla maesta dell' Imperadore. Delli cauallieri quali con lor gran danno si sono affaticati per scoprire il capo della terra ferma della nuoua Spagna verso tramontana, il gionger del Vazquez con fra Marco à sau Michiel di Culnacan con commissione à quelli regenti di assicurare

& non far piu schiaui gli Indiani.

**Rench translation in Ternaux, Cibola, 283-290. This appears to be the letter which Mendeza sent to the king to accompany the report of Fray Marcos de Niza.

Mendoza, Antonio de—Continued.
— Carta del virey Don Antonio de
Mendoza al Emperador.—De Jacona,

17 Abril, 1540.

Doc. de Indias, II, 356-362. A Freuch translation is in Ternaux, Cibola, 290-298.

For au English translation, see pp. 547-551

- Instruccion que debia observar el capitan Hernando de Alarcon en la expedicion a la California que iba a emprender de órden del virey D. Antonio de Mendoza.—México, postrero dia del mes de mayo de myll y quinientos y quarenta é uno. B. Smith, Florida, 1-6.
- Carta de D. Antonio de Mendoza á Juan de Aguilar, pidiendo se la autorizase para avenirse con los portuguesee, sobre la posesion de territo-rios conquistados... para que dello haga relacion á S. A. y á los señores de su consejo.

Doc. de Indias, III, 506-511. B. Smith, Florida, 7-10. "Acerca del descubrimiento de las siets ciudades de Poniente." Circa

- Carta de Don Antonio de Mendoza virey de la Nueva España, al comenda-dor mayor de Leon, participándole la muerte del adelantado de Guatemala y Honduras, y el estado de otros varios asuntos.—Mexico, 10 marzo, 1542. Cartas de Indias, pp. 253-255, and in fac-
- -Carta del virey Don Antonio de Mendoza, dando cuenta al príncipe Don Felipe de haber hecho el reparto de la tierra de Nueva España, y exponiendo la necesidad que tenia de pasar á Castilla, para tratar verbalmente con S. M. de ciertos negocios de gobernacion y hacienda.—Mexico, 30 octubre, 1548. Cartas de Indias, pp. 256-257.
- Carta del virey Don Antonio de Mendoza al Emperador Don Carlos, contestando á un mandato de S. M. relativo al repartimiento de los servicios personales en la Nueva España.-Guastepeque, 10 junio, 1549. Cartas de Indies, pp. 258-259.
- Fragmento de la visita hecha á don Antonio de Mendoza. Interrogatorio por el cual han de ser examinados los testigos que presente por su parte don Autonio de Mendoza.—8 Enero,

XLIV cargos, 303 paragrafos. Icazbalce-ta's Mexico, II, 72-140.

- See the Asiento y Capitulaciones con Alvarado above.

Mindeleff, Cosmos.

Casa grande ruin.

Thirteenth Annual Report of the Bureau of Ethnology, 1891-92, pp. 295-319.

- Aboriginal remains in Verde valley. Arizona. Ibid, pp. 179-261.

14 ETH--

Mindeleff, Victor.
A study of pueblo architecture: Tusayan and Cibola.

sayan and Cibola.

Eighth Annual Report of the Burcau of Ethnology, 1886-87, pp. 1-228, CXI plates. The textand illustrations of this admirable paper convey a very clear idea of the pueble dwellings of New Mexico and Arizona, and make it, on this account, of great value to students who have never visited these variance.

Molina, Alonso de.

Aqui comiença vn vocabulario en la len-

qui comiença vi vocabulario en la len-gua Castellana y Mexicana—(Colo-phon) Mexico, 1555.

Father Molina prepared a Vocabulario, Arte, and Confessionario in the Mexican languages, which are very valuable as a means of interpreting the native words adopted by the conquistadores. The origi-nals, and the later editions as well, of all three works are of very considerable rarity.

Morgan, Lewis Henry.
Houses and house life of the American

aborigines.—Washington, 1881.
Contributions to North American Ethnology, vol.1V. Houses of the Sedentary Indians of New Mexico, cap. VI-VIII, pp. 132-

On the ruins of a stone pueblo on the Animas river, in New Mexico, with a

ground plan. Report of the Peabody Museum, XII, Cambridge, 1880, pp. 536-556.

The seven cities of Cibola.
 North American Review, April, 1869, CVIII, 457-498.

Moses, Bernard.

The Casa de Contratacion of Seville.

ne Casa de Contratacion of Seville. Report of the American Historical Association for 1894, Washington, 1895, pp. 93-123. This paper is a very useful outline of the legal constitution and functions of the Casa de Contratacion, derived for the most part from Capt. John Stevens' English version (London, 1702) of Don Joseph de Veitis Linsge's Norte de la Contratacion de las Indias Occidentales. (Seville, 1672.)
There is an admirable account of the form of government adopted by the Spaniards for New Spain, by Professor Moses, in the Yale Review, vol. iv, numbers 3 and 4 (November, 1895, and Febusry, 1896).

Mota Padilla, Matias de la.

Historia de la conquista de la provincia de la Nueva-Galicia, escrita en

cia de la Nueva-Gallela, escrita en 1742.—Mexico, 1870.
Published in the Boletin of the Sociedad Mexicana de Geografia y Estadistica, and also issued separately with Noticios Biograficas by Señor Garcis Icazbalceta, dated Marxo 12 de 1872. It is so extensive work of the greatest value, although there are reasons for fesring that the printed text is not an accurate copy of the original manuscript. Cited as Mota Padilla.

Motolinia, Fray Toribio de Benavente ó. Historia de los Indios de la Nueva Es-

Icazbalcets's Mexico. 1, pp. 249, with an introduction of 100 pp. by Sr José Fernando Ramirez; in Doc. de España, LIII, 297-574; and also printed in Lord Kingshorough's Antiquities of Mexico, vol. IX. See nots under King.

Motolinia, Fray Toribio de Benavente ó-

- Esta es la relación postrera de Sívola, de más de cuatrocientas leguas ade-

A manuscript found among the "Memoriales" de Motolinia, now in the archives of the late Sr Leazhalceta. Printed for the first time in the present volume. See pages 566-571 ante.

Muriel, Domingo.

Fasti Novi Orbis et ordinationum apostolicarum, . . . npera D. Cyriaci Morelli.—Venetiis, MDCCLXXVI. See page 23 for a mention of evente in 1539-

Niza, Fray Marcos de.

Relacion del descubrimiento de las siete

elacion del descubrimento de las siete ciudades, por el P. Fr. Márcos de Niza.—2 Setiembre 1539.

Doc. de Indias, III, 325-351. Translated into Italian by Ramusio, III, fol. 356-359 (1556 ed.), and thence into English by Hakluyt, III, 366-373 (1600 ed.). A French translation ie in Ternaux, Cibola, app. I and II, 249-284.

Nordenskiöld, Gustav.

The cliff dwellers of the Mesa Verde, ne cliff dwelfers of the Mesa Verde, southwestern Colorado, their pottery and implements. Translated by D. Lloyd Morgan.—Stockholm, 1894.
Chapter xiv, "The Pueblo tribes in the sixteenth century," pp. 144-166, contains a translation of portions of Caetaneda, from the French version.

Oviedo y Valdés, Gonzalo Fernandez de. La historia general de las Indias.—
(Colophon) Seuilla, 1535.
Reprinted at Salamanca in 1547, and at Madrid in 1851, as follows:

Historia general y natural de las Indias, por el Capitan Gonzalo Fernandez de Oviedo y Valdés, primer cronista del Nuevo Mundo. Publicala la Real Academia de la Historia, con las enmiendas y adiciones del autor.

de los Rios.—Madrid, 1851–1855.

These four volumes form the definitive edition of Oviedo. They were printed from the author's manuscript, and include the fourth volume, which had not hitherto been printed.

Owens, John G.

Natal ceremonies of the Hopi Indians. Journal Am. Ethnology and Archeology (Boston, 1893), II, 163-175.

Pacheco-Cardenas Coleccion.

Coleccion de documentos inéditos relativos al descubrimiento, conquista, y colonizacion de las posesiones espa-nolas en América y Occeanía, sacados bajo la direccion de D. Joaquin

F. Pacheco y D. Francisco de Cardenas.—Madrid, 1864–1884.

In 42 volumes. The title-page varies much from year to year. There is as yet no useful index in print. Cited as Doc. de Indias.

Paez, Juan.

Relacion del descubrimiento que hizo Juan Rodriguez [Cabrillo] navegan-

Paez, Juan—Continued.

z, Juan—Continued.
do por la contracosta del mar del Sur
al Norte, hecha por Juan Paez.

Doc. de Indias, XIV, 165-191; B. Snith,
Florida, 173-189. Partió 27 Junio 1542.
This report, which was probably written
by the pilot Bartolomo Ferrel or Ferrelo,
has been translated in the Report of the U.
S. Geol. Survey West of the 100th Meridian,
VII. 293-314. See note on page 412 ante.

Peralta. See Suarez de Peralta.

Prince, Le Baron Bradford.

Historical sketches of New Mexico from the earliest records to the American occupation.—New York and Kansas City, 1883. For Cabeza de Baca, Marcos de Nizo, and Coronado, eee pp. 40-148.

Proceso del Marqués del Valle y Nuño de Guzmau y los adelantados Soto y Alvarado, sobre el descubrimiento de la tierra nueva—en Madrid, 3 Marzo, 1540; 10 Junio, 1541. Doc. de Indias, xv, 300-408. See page 380

Proctor, Edna Dean.

The song of the ancient people.-Boston 1893.

Contains preface and note by John Fiske and commentary by F. H. Cushing.

Ptolemy, C.

La Geografia di Clavdio Ptolemeo, con alcuni comeuti & aggiunti fatteui da

alcuni comenti & aggiunti fatteni da Sebastiano munstero, con le tauole non solamente antiche & moderne solite di stăparsi, ma altre nuoue.—
In Venetia, M. D. XLVIII.

The maps in this edition of Ptolemy's Geography for the first time present the results of Coronado's explorations. See plate XLI ante. The bibliography of Ptolemy has been set forth with great clearness and in most convenient form by Dr Justin Winsor in the Bibliographical Contributions of the Harvard College Library, No. 18; and with greater detail by Mr Wilberforce Eames, in volume XVI of Sabin's Dictionary of American Books.

Purchas, Samuel.

Pyrchas his pilgrimage. Or relations of the world and the religious observed and places discovered . . .-London, 1613.

The eighth book, America, ohap. VIII, Of Cibola, Tiguez, Quivira, and Nova Albion, pp. 648-663. There were two editions of this work in 1614, one in 1617, and one, the beet, in 1626, forming the fifth volume of the Pil-

Haklvytvs posthumus or Purchas, his pilgrimes. Contayning a history of the world, in sea voyages, & lande-trauells, by Englishumen & others. In fower parts, each containing fine bookes. By Samvel Pvrchas.—London, 1625.

Part (volume) IV, pp. 1560-1562, gives a sketch of the discovery of Cibola and Quivlra, sbridged from Ramusio. The best guide to the confused bibliography of Purchas is that of Mr Wilberforce Eames, in vol. XVI of Sabin's Dictionary of American Books.

Putnam, Frederick Ward.

The pueblo ruins and the interior tribes.
Edited by Frederick W. Putnam.
U. S. Geog. Survey West 100th Meridian,
VII, Archaeology pt. ii, p. 315, Washington,
1879. Appendix (p. 399) coutaine Albert S.
Gatschet's classification into seven linguistic stocks, etc.

Ramusio, Giovanni Battista.

Terzo volvme delle navigationi et viaggi.—In Venetia, MDLVI.

In this, the first edition of the third volume of Ramusio's collection, folice 354-370 contain the narratives which relate to the discoveries in the territory of the present couthwestern United States. The volumes of Ramusio have an especial value, because in many cases the editor and transletor used the originals of documents which have not since been found by investigators. Ramusio's Italian text furnished one chief reliance of Hakluyt, and of nearly all the collectors and translators who followed him, including, in the present century, Henri Ternaux-Compans. The best guide to the various iscues end editions of Ramusio is that of Mr Wilherforce Eames, in Sabin's Dictionary of American Books. The most complete single edition of the three volumes is that of 1806.

Recopilacion de leyes de los reynos de las Indias. Mandadas imprimir, y pvblicar por la magestad catolica del rey don Carlos II. Tomo I (-IV).— Madrid, 1681. New editions were issued in 1756, 1774, and

Ribas, Andres Perez de.

Historia de los trivmphos de nvestra Santa Fee entre gentes del nueuo Orbe: refierense assimismo las cosvaluares, ritos, y supersticiones que vanuan estas gentes; sus puestos, y temples: . . .—Madrid, 1645.

The mass of facts collected into this heavy volume throw much light on the civil as well as the ecclesiastical history of New Spain. tymbres, ritos, y supersticiones que

Rudo Ensayo, tentativa de una prevencional descripcion geographica de la provincia de Sonora, pilada así de noticias adquiridas por el colector en sus viajes por casi toda ella, como subministradas por los padres missioneros y practicos de la tierra.—San Augustin de la Florida, 1863.

Edited by Buckingham Smith. An English translation by Eusebio Guitéras le iu the Records of the American Catholic Historical Society, Philadelphia, June, 1894.

Ruge, Sophus.

uge, Sopnus.
Geschichte des Zeitalters der Entdeckungen.—Berlin, 1881.
In Allgemeins Geschichte, von Wilhelm
Oucken. Coronado's Feldzug nach Cibola
und Quivira, pp. 415-423. The map on page
417 is one of the best suggestions of Coronado's prohable route.

- Die Entdeckungs-Geschichte der Neuen Welt.

In Hamburgische Festschrift zur Erin-nerung an die Entdeckung Amerika's, Hamburg, 1892. I Band. Ooronado's Zug nach Oibola und Quivira, pp. 87–89.

Ruge, Sophus—Continued,

— Die Entwickelung der Kartographie
von America his 1570.—Gotha, 1892,
Festechrift zur 400jährigen Feier der
Entdeckung Amerikas. Ergänzungsheft
no. 106 zu "Peternann's Mitteilungen."
An admirable outline of theearly history of
the geographical unfolding of America.

Salazar, Francisco Cervantes. See Cervantes Salazar.

Santisteban, Fray Gerónimo de.

antisteban, Fray Gerónimo de.
Carta escrita por Fr. Gerónimo de Santisteban á don Antonio Mendoza, virey de Nueva España, relacionando la pérdida de la armada que salió en 1542 para las islas del poniente, al cargo de Ruy Lopez de Villalohos.

—De Cochin, de la India del Rey de Portugal. 22 Henero 1547.

Doc. de Indias, XIV, 151-165. Sec page 412 ante.

Savage, James Woodruff.

avage, James Woodruff.

The discovery of Nebraska.

Nebraska Historical Society Transactions, 1, 180-202. Read before the Society, April 16, 1880. In this paper Judge Savage accepts the etatemente that Quivira was situated in latitude 40 degrees north as convincing evidence that Coronado's Spaniarde explored the territory of the present State of Nebraska. This paper, together with one by the eame author on "A visit to Nebraska in 1662" (by Peūdoea), was reprinted by the Government Frinting Office (Washington, 1893) for the nes of the United States Senate, for what purpose the resolution ordering the reprint does not state. It forms Senate Mis. Doc. No. 14, 53d Congress, 2d eession. 2d eession.

Schmidt, Emil.

Vorgeschichte Nordamerikas im Gebiet der Vereinigten Staaten.—Braunschweig, 1894.

Die vorgeschichtlichen Indianer im Südwesten der Vereinigten Staaten, pp. 177–216. Compiled in large part from Nordenskiöld and V. Mindeleff.

Schoolcraft, Henry Rowe.
Historical and statistical information respecting the history, condition, and prospects of the Indian tribes of the United States.—Philadelphia, 1851— 1855.

For Coronado's expedition see vol. 1v, pp. 21-40. Schooleraft's map of Coronado's route is opposite p. 38.

Shipp, Barnard.
The history of Hernando de Soto and Florida; or, record of the events of fifty-six years, from 1512 to 1568.—Philadelphia, 1881.

For Coronado, see pp. 121-132.

Simpson, James Hervey.

Journal of a military reconnaissance
from Santa Fé, New Mexico, to the

Navajo country.

Senate Ex. Doc. 64, 31st Congress, 1st sess., Washington, 1850, pp. 56-168.

"Seven Cities of Cibola," and discussion of their probable location.

Smithsonian Report for 1869, pp. 309-340, Reprinted by the Smithsonian Institution, Washington, 1884. Contains an excellent map of Coronado's route.

Smith, (Thomas) Buckingham.

Coleccion de vários documentos para la historia de la Florida y tierras ad-yacentes. Tomo 1 [1516-1794].—Lon-

yacentes. Tomo I [1616-1794].—Londres (Madrid, 1857).
Only one volume was ever published. Cited as B. Smith's Florida. These documents are printed, for the most part, from copies made by Muñoz or hy Naverrete. See note to the English translation of Cabeza de Vaca's Naufragios, and see also Rudo Ensayo and Soto.

Sosa, Gaspar Castaño de. See Castaño de Sosa.

Soto, Hernando de.

Asiento y capitulacion hechos por el capitan Hernando de Soto con el Emperador Carlos V para la conquista y poblacion de la provincia de la Florida, y encomienda de la goberna-cion de la isla de Cuba.—Valladolid,

20 Abril, 1537.

Doc. de Indias, xv, 354-363. B. Smith, Florida, 140-146.

Narratives of the career of Hernando de Soto in the conquest of Florida, as told by a Knight of Elvas and in a relation by Luys Hernandez de Biedma, factor of the expedition. Translated by Buckingham Smith.-New York, 1866.

Bradford Club series, v.

Letter of Hernando de Soto [in Florida, to the Justice and Board, of Magistrates in Santiago de Cuba. July 9, 1539] and memoir of Hernan-do de Escalante Fontaneda. 'Trans-

do de Escalante Fontaneda. Translated from the Spanish by Buckingham Smith.—Washington, 1854.

This is not the place for an extensive list of the sources for the history of de Soto's expedition, and no effort has been made to do more than mention two volumes which have proved useful during the study of the Coronedo expedition. The best guide for the student of the travels of de Soto and Narvaez is the critical portions of John Gllmary Shea's chapter in Winsor's Narrative and Ortical History of America, vol. 11, pp. 283-298. рр. 283-298.

Squier, Ephraim George.

New Mexico and California. The ancient monuments, and the aboriginal, semicivilized nations, . . with an abstract of the early Spanish explorations and conquests.

American Review, VIII, Nov.; 1848, pp. 503-528. Also issued separately.

Stevens, John.

A new dictionary, Spanish and English. . . . Much more copious than any hitherto extant, with . . .

than any hitherto extant, with proper names, the surnames of families, the geography of Spain and the West Indies.—London, 1726.

Captain John Stevene was especially well read in the literature of the Spanish cohquest of America, and his dictionary is often of the utmost value in getting at the older meaning of terms which were employed by the conquistadores in a sense very different from their present use. Captain Stevens translated Herrers and Veitla Linage (see note under Moses), taking very great liberties with the texts.

Stevenson, James,
(Illustrated catalogues of collections obtained from the Indians of New Mexico in 1879, 1880, and 1881.)
Second Annual Report of the Euroau of Ethnology, 1880-81, pp. 307-465; Third Annual Report, 1881-82, pp. 511-594.

Stevenson, Matilda Coxe.

The religious life of the Zuni child.

Fifth Annual Report of the Bureau of
Ethnology, 1883-84, pp 539-555.

- The Sia.

Eleventh Annual Report of the Bureau of
Ethnology, 1889-90, pp. 9-157.

Suarez de Peralta, Joan.

Tratado del descubrimiento de las Yndias y su conquista, y los ritos . . . de los yndios; y de los virreyes y gobernadores, . . . y del principio que tuvo Francisco Draque para seer declarado enemigo.—Madrid, 1878.
See entry under Zaragoza and note on page 377 ante. This very valuable historical treatise was written in the last third of the XVI century.

Tello, Fray Antonio.

Fragmentos de una historia de la Nueva Galicia, escrita hácia 1650, por el Padre Fray Antonio Tello, de la órden de San Francisco.

Teazhalceta'e *Mexico*, 11, 343-438. Chapters viii-xxxix are all that are known to have survived.

Ternaux-Compans, Henri.

Voyages, relations et mémoires originaux pour servir a l'histoire de la découverte de l'Amérique publiés pour la première fois, en français.—Paris, 1837-1841.

Twenty volumes. Volume IX contains the translation of Castañeda and of various other narratives relating to the Coronado expedition. These narratives are referred to under the authors' names in the present list. It is cited as Ternsux's Cibola.

Thomas, Cyrus.

Quivira: A suggestion.

Magazine of American History X, New
York, Dec., 1883, pp. 490-496.

Tomson, Robert.

The voyage of Robert Tomson marchant, into Noua Hispania in the yeere 1555, with divers observations concerning the state of the countrey: And certaine accidents touching himselfe.

Hakluyt, III, 447-454 (ed. 1600). See note on page 375 ante.

Torquemada, Juan de.

Corquemaca, Juan de.

Los veynte i vn libros rituales y monarchia Yndiana, con el origen y guerras de los Yndios Occidentales.

Compvesto por Fray Ivan de Torquemada, Ministro Prouincial de la orden de S. Françisco en Mexico, en la Nueba España.—Seuilla, 1615.

This work was reprinted at Madrid in 1723 by Barcis. This, the second, is the better edition. The first two volumes contain an invaluable mass of facts concerning

Torquemada, Juan de-Continued.

the natives of New Spain. The comments by the author are, of course, of less significance.

Ulloa, Francisco de.

A relation of the discouery, which in the name of God the fleete of the right noble Fernando Cortez Marques of the Vally, made with three ships; the one called Santa Agueda of 120. tunnes, the other the Trinitie of 35. tunnes, and the thirde S. Thomas of the burthen of 20. tunnes. Of which

fleete was captaine the right worship-full knight Francis de Vlloa borne in the citie of Merida.

Hakluyt, 111, 397-424 (ed. 1600). Translated from Rannelo, 111, fol. 339-354 (ed. 1556).

- See Alarcon.

Vetancurt, Augustin de.

Teatro Mexicano descripcion breve de los svcessos exemplares, historicos, politicos, militares y religiosos del nuevo mundo Occidental de las Indias.-México, 1698.

- Menologio Franciscano de los Varones mas señalados, que con sus vidas exemplares . . . ilustraron la Provincia de el Santo Evangelio de Mexico.

This work forms a part of the second vol-ume of the Teatro Mexicano.

Villagra, Gaspar de.

Hietoria de la Nveva Mexico.—Alcala, 1610.

Villalobos, Ruy Lopez de. See Santisteban, Fray Gerónimo de.

Ware, Eugene F.

Coronado's march.

Agora, Lawrence, Kaneae, Nov., 1895 [not cempleted.] A translation of Caetaneda's narrative from the French of Ternaux.

Whipple, A. W., et al.

Report upon the Indian tribes [of Ari-

zona and New Mexico].

Pacific Railroad Reports, vol. III, pt. 3,
Washington, 1856.

Winship, George Parker.

A list of titles of documents relating to America, in volumes I-CX of the Coleccion de documentos inéditos para la historia de España.

Bulletin of the Boston Public Library, October, 1894. Reprinted, 60 copies.

— The Coronado Expedition, 1540-1542.

Fourteenth Annual Report Bureau of Ethnology, Washington, 1896. Contains the Spanish text of Castañeda, and translations of the original narratives.

Winship, George Parker—Continued.

- Why Coronado went to New Mexico in 1540.

Papers of American Historical Associa-tion, 1894, Washington, 1895, pp. 83-92.

New Mexico in 1540.

Boston Transcript, Oct. 14, 1893. A t lation of the Relacton de lo que Alvarado y Padilla descubrieron.

Coronado's journey to New Mexico

and the great plains. 1540-1542.

American History Leafet, No. 13, New York, 1894. Contains a translation of the Relacion del Succeso, and of Coronado's Letter to Mendozu, 20 October, 1541.

Winsor, Justin.
Narrative and critical history of America, edited by Justin Winsor (8 vol-

ica, edited by Justin Winsor (8 volumes).—Boston, 1889.

Besides Professor Haynes' chapter in volume 11, pp. 473-503 (see entry under Haynes), the same volume contains chapters by Dr Winsor on Discoveries on the Pacific Coast of North America, pp. 431-472; by Clemente R. Markham ou Pizarro and the Conquest and Settlement of Peru and Chile, pp. 5573, and hy John G. Shea on Ancient Florida, pp. 231-298. The fact that epecial investigators in minute fields of historical etudy have found omissions and errors in this encyclopedic work only serves to emphasize the value of the labors of Dr Winsor. There is hardly a subject of study in American history in which the etudent will not, of necessity, hegin hie work hy consulting the critical and bibliographical portions of Winsor's America.

Wytfliet, Cornelius

Descriptionis Ptolemaica Avgmentym, siue Occidentis Notitia Breui commentario illustrata Studio et opera Coruely Wytfliet Louaniensis.—Lo-vanii, M.D.XCVII.

For Coronado, eee p. 170, or p. 91 of the French translation of 1611. Qvivira et Anian. See plates LI-LIII ante.

Zamacois, Niceto de.

Historia do Méjico desde sus tiempos

mas remotos.—Méjico, 1878–1888. Nineteen volumes. For the chronicle of events in New Spain during the years 1 35– 1546, see vol. IV, 592–715.

Zaragoza, Justo.

Aragoza, Justo.

Noticias históricas de la Nueva España.—Madrid, 1878.

In this volume Sañor Zaragoza has added much to the inherent value of the Tratado of Suarez de Peralta (see eutry above) by his ample end scholarly notes, and by a very useful "Indice geográfico, biográfico, y de palabras Americanae." These indices, within their inevitable limitations, contain a great deal of information for which the student would hardly know where else to look. This is equally true of the indices to the Cartas de Indias, for the excellence of which Señor Zaragoza was largely responsible.

INDEX TO PART 1

			_
A 200	Page		Page
ABNAEI, genesis of the	87	AKÓME, native name for people of Acoma.	575
-, jugglery among the	145	Äkwinemi, mythic origin of name	218
—, piotography of the	xxxii	—, genealogy of	46, 48
—, totemio marks of the	65	ALARCON, D. DE, confusion of, with	F 0.7
ABORTION produced by use of hair	286	Alcaraz	501
ABSAROKA, investigation of the	xxxiv .	ALARCON, H. DE, expedition by sea, under.	
ACAPULCO, port on coast of New Spain	385	-, Colorado river discovered by	-
—, rendezvous for Alvarado's fleet	409	-, Estevan's death reported to	360
—, departure of Alercon from	403	-, message of, found by Diaz	
-, departure of Ulloa from	369	-, Coronedo'e fears for	555
ACAXES indiane of Culiacan	514	ALBAICIN, similarity of, with Hawikuh	564
ACCOMPANYING PAPERS, characterization		ALCARAZ, DIEGO DE, lientenant of Diaz	
of	1	-, incompetence of	502
ACCULTURATION of the indiane	xxxiv	—, death of	533
ACHA puebloe	519	ALEMAN, JUAN, inhabitant of Mexico	495
ACOCHIS, indian name for gold		ALEXERES, uncertain meaning of	507
A.COMA, Jaramillo'e name for	587	ALGONKIN habitat in 1634	15
—, Tigua name for	492	ALKALI soil, references to	586
-, Znñi name for	490	Alligators, danger from, in rivers of	F00
-, Alvarado's description of	594	New Galicie	539
-, Castañeda's description of	491	ALLOUEZ, C., on Rabbit-rock myth	117
-, description of, by companions of Coro-	F00 555	ALMAGRO, struggles of, in Peru against	376
nado		Pizarro	510
-, reputation of, in Sonora	357	ALMAGUER, ANTONIO DE, secretary in	598
-, visit of Arollano to	494	New Spain	296
-, vieit of Spaniards to			506 508
- worship of cross at	544	for Now Spain	545
—, see Acuco, Acus.	E107	Aloe, Mexican, use of, for clothing by	040
ACORNS, use of, by indians as food	517	pueblo indians	569
Acosta, José de, on Mexican sorcerers	138	ALVARADO, HERNANDO DE, appointment	000
ACOSTA, MARIA DE, wife of Pedro Casta-	470	of	477
fieds	470	-, Coronado protected by, at Cibola	483
Acuco, location of	490	, expedition of, to Rio Grande lvii, 390,	-
-, vieit of Alvarado to	403	-, report of discoveries by	594
-, cartographic history of	400	—, Pecos chiefe imprisoned by	493
-, see ACOMA, ACUS.	560	—, visit of, to Braba	511
Acucu, Coronado's comments ou name of.	523	—, wounded by indians	557
Acus, identified with Acoma	357	ALVARADO, PEDRO DE, lieutenant of Cor-	
-, Coronado'e account of	560	tes, conqueror of Gastemals	352
-, See ACOMA, ACUCO.	000	-, failure of expedition to Peru	352
A DOBE, description of 520.	562 569	—, unites with Mendoza for exploration.	353
—, making of, described	356	-, arguments before Council for the In-	
A GAVE, liquor made from	516	dies	372
— fiber, use of, for garments	517	, efforts to provide wives for colonists.	374
AGUAIAUALE, seaport of Culiacan	385	, arrival of, in New Spain	408
AGUAS CALIENTES, pueblo of	525	_, expedition of, to Peru	474
AGUILAR, JUAN DE, Mendoza'e agent in		, feats of	540
Spain	368	_, death of, at Nochistlan	410
AHACUS, identified with Hawikuh	358	AMATEPEQUE, revolt in, quelled by Coro-	
Alâmita, genealogy of	56	nado	380
AKKEEWAYSEE, Ojibwa treaty signer	28	Ambush, use of, by Spaniards	500
AKO, native name for Acoma	575	AMMUNITION, lack of, in New Spain	540
THO, HOUTO HAIRO TOT THOMAS THE			

INDEX TO PART 1

	Page		Page
Amulets of the Menomini	74	AUDIENCIA, expeditions into new territory	
ANACAPA ISLAND, vieit of Ferrel to	412	forbidden by	369
Andrew Tarascan remains in pueblo		AURORA BOREALIS in Menomini myth	210
country	592	AVILA, PEDRO DE, ringleader in rebellion	
ANOEL DE LA GUARDIA, island of	554	at Suya	533
Animakee Wara, Ojibwa treaty signer	28	AXA, province in great plaine	499
Animals of pueblo region	518	AZTEO warriors allies of Spaniards in	
- taken by Coronado for food supply	553	Mixton war	419
Antiquities of the Menomini	36–39	BARBITT, IRVING, acknowledgments to	553
Antonio de Ciudad-Rodrigo, Franciscan	354	BACALLAOS, name applied to Newfound-	
provincial in Mexico	204	land	513, 526
Antonio de Santa Maria, Franciscan	474	BACHELORS forbidden to hold land in	
friar	482	America	374
APACHE, arrow making by the		BACQUEVILLE DE LA POTHERIE on jug-	
-, atone arrowpoints among the		glery among Hudeon Bay indiane	140
-, atone implements of the	256	BADGER in Menomini myth	133
-, gormandism among the	287	BAO, see BEADED BAO, MEDICINE BAO.	
APALACHE BAY explored by Narvaez	346	BALCONIES, description of, in pueblo	
AQKIWÄSI, genealogy of	58	houses	523
ÂQUIU, name for Cionye	523	BALL, myetic, in Menomini myth	224
ARACHE, province of great plains		BALL-CARRIER, folktale of the	223
ARAE, indian village on great pleins	577	BALL GAME during Pontiac conspiracy	130
ARAHEI, province of, on great plaine	588	- in Menomini myth	166
ARAPAHO, ghost dance among the	xxxix	of the Menomini 127-	
— language, etudy of the	xli	-, mythic origin of	131
Arche, province near Quivira	593	—, eacred character of	. 135
Archeology, work in	xxxiv	BALSAS, RIO DE LAS, crossed by Coronado	
Architecture of the Menomini	253	on rafte	586
Arellano, Tristan de, lieutenant to Cor-	200	Bancroft, H. H., on Cabeza de Vaca's	
onado	508	route	348
- appointment of, as captain	477	—, mistake in dating Alvarado's report.	391
—, command of, in Coronado's army	391,	BANDELIER, A. F., researches in south-	
481, 572,	:	western history	339
— at Corazones	485	—, discussion of indian legends	345
_, arrival of, at Cibola and Tiguex 492,		-, on Cabeza de Vaca's route	347
ARISPA, settlement of	515	—, on Friar Juan de la Asuncion —, on route of Friar Marcoe	853
-, visit of Coronedo to	585		358
ARIVAYPA CREEE in Arizona	387	-, defense of veracity of Friar Mercos -, on date of Coronado's departure	
ARIZONA, aboriginal remains in		-, on Coronado's route from Culiacan	382 386
—, adobe of	529	—, identification of Chichilticelli by	
ARIZPE, see ARISPA.		-, identification of Hawikuh-Granada by	489
AREANSAS, novaculite quarries in	xxxv	—, identification of puebloe by	
ARKANSAS RIVER followed by Coronado.	397	-, Querechos identified with Apaches by	398
ARROW MAKING by Arizona tribes	275	-, identification of Rio Vermejo by	482
ARROWPOINTS, modern atone	281	-, identification of Vacapa by	355
— in gravea at Sikyatki	519	-, use of sources of Coronado expedition	000
- in Wisconsin mounds	38	by	414
— of Arizona tribes	256	-, considers the Turk indian probably a	
Arrows in Menomini myth	179	Pawnee	394
—, mystic, in Menomini myth	196	-, on Arizona indian liquor	518
— of the Menomini	274	—, on Opata poison	538
- used in gaming	245	—, on indian government and cetufae	520
ART PRODUCTS, classification of	xxxvii	-, on pueblo indian life and government.	561
ARTILLERY, substitutes for, devised by		—, on name of Cicuye	523
Spaniarda	500	—, on name Teya or Texis	507
-, use of, at Chiametla	481 `	—, on name Tutahaoo	492
—, use of, by indians	524	-, on Indian giants	485
-, use of, in exploring expeditions	546	-, on Acoma	499
ASHAWAKANAU, genealogy of	57	-, on Iapa and Guagarispa	585
ATAHUALPA killed by Pizarro	354	-, on location of Quivira	397
ATHAPASCAN BIBLIOGRAPHY, Work on	xlii	—, on location of Tiguex and Cicuye	491
ATTIEUMAAO, Ojibwa treaty signer	28	-, on Mateaki	517
AUDIENCIA, definition of	472	-, on Petlatlan	515
-, functions of the	350	-, on the Seven Cities	473

	Page		Page
BANDELIER, A. F., on Topira	476	Bison, pile of bones of	542
—, on Yuqueyunque	510	-, ekine of, found by Coronado at Cibola.	560
BANNOCE, linguistic affinity of the	525	-, stampade of	505
BANUELOS, B., miner of Zacatecas	538	BITUMEN used by indiana in making rafte.	407
BARBELS, uative American fish	517	BLACKBIRD, A. J., on Menomini totema	44
BARK used in mat making	259	-, on eignificance of Mä'näbŭah	169
-, see Birchrark.		BLACKFEET, poisoned arrows used by the.	28
BARRANCA, RIO DE LA, cressed by Coronado	586	BLANKETS of native American cotton	517
BARRIONUEVO, FRANCISCO DE, companion		BLASE, FATHER, Menomini grammar and	•
of Coronado	479	dictionary by	29
—, explorations of	510	BLIND MEN and the raccoon, folktale of	211
-, advanture of, at Tiguex	496	BLIZZARD experienced by Coronado	506
BASKET MAKING by the Menomini	259	BLOWOUN formerly used by indiane	286
Batuca, Opata settlement in Souora	637	BLUEJAY in Menomini myth	229
BAUTISTA, JUAN, on Mexican rain con-		BOARDMAN, E., land-treaty witness	28
jurers	150	Boas, Franz, acknowledgments to	xlii
BEADED RAGS of the Menemini	74	BOCANEGRA, HERNAND PEREZ DE. See	XIII
BEADS found in graves at Sikyatki	519	PEREZ.	
BEADWORK of the Menomini 264, 265,		BONESTEEL, A. D., on death of Oshkosh	47
BEANS, etores of, kept by indians	584	BOSTON TRANSCRIPT, translation of Alva-	4
	507	•	50.
-, wild, found by Coronado		rado'a report in	594
BEAR and the Eagle folktale	217	Bourke, J. G., en Apache medicine-men.	360
— in Menomini mythology 91, 131, 169, 175		—, on classification of arrows	278
- toten, Menomini, importance of	45	Bowlder, mystio, near Keshena, Wis	38
- in pueblo region		Bowl Game of the Menomiui	243
BEAVER in Menomiui myth	134	Bows discussed	281
BEAVER HUNTER and his sister, folktale of.	222	— of the Menomini	274
Beds of the Menomini	256	Bowsteings of the Menomini	275, 280
BEJARANO, SERVAN, teetimony of	598	Bowyer, Colonel, on Sauk and Fox ex-	
BELTS of the Menomini	272	puleion	19
BENAVIDES, A. DE, on methods of building	500	BOYOMO, river and settlement of	518
puebloa	520	Braba, pueblo of	52
-, on use of dogs by plains indians	527	-, description of, by Alvarado	59
BENITEZ, death of	500	—, village of, visited by Spaniarde	511
BERMEJO. See VERMEJO.		BRACELETS of Turk indian	49
Bernalillo, lecation of Tiguex at		BRADDOCE, GENERAL, defeat of	10
Berries, use of, by the Menomini	291	Bread of pueblo indians	52
BIBLIOGRAPHY, work in	xlii	-, nee of, among Celorado river indians.	48
- of Coronado expedition	599	BREVOORT, H. B., land-treaty witness	2.
BIDDLE, J. W., queted on Tomau	54-55	Bridge built by Spaniards across Cana-	
—, on death of Tomau	56	dian river	397, 50
BIGOTES, captain of Cicuya indiana	490	—, indian, across Rio Grande	51
-, see Whishers.		-, mystic, in Menomini myth	22
BILLEGAS, FRANCISCO DE, agent for De Soto		BRIGANTINES, French, on the coast of New	
in Mexico	366	Spain	54
-, correspondence of, with De Soto	370	Bristles need in drilling	26
BILOXI, etudy of language of	Ix	BROTHERTON land purchase	2:
BIRCHBARK, songs recorded on	107	Brunson, Alfred, quoted on the Menom-	
- used for canoes	293	ini	30
— naed for ntensils	288	Brush, E. A., land-treaty witness	2
- used in house building	25 3	BUENAGUIA, Alarcon's name for Colorado	
— naed in juggler's lodge	146	river	406, 57
- need in medicine lodge	72	Buffalo, see Bison.	
Birds, Mä/näbŭab and the	203	BUFFALO PLAINS visited by Spaniards	lvi
— of pueblo region	521	BUFFALO SKINS given to Coronado	50
Bison first seen by Coronado's force	391	- obtained through trade by Sonora in-	
-, description of 527		dians	35
- described by Cicuye indians	490	BULLET GAME of the Menomini	24
- described by Colorado river indians	405	BURGOS, JUAN DE, estates of, ferfeited for	
- described by companion of Coronado	570	bachelorhood	37
- described by Coronado	580	BURIAL among pueblo indians	51
- described by Jaramillo	587	— by Tiguex indians	59
-, Alvarado'a journey among	576	-, see Mortuary customs.	
-, Coronado'a army anpplied with meat		BURIEL, a variety of cloth	54
of	577, 581	BURNING of indian captives condemned	
- killed by plains indians	504	by Spaniarda	39

	Page [Page
BURNING of indians at stake by Spaniards.	497	CARDENAS, GARCIA LOPEZ, recalled to	
BUTTE DES MORTS, treaty of	27, 46	Spain 399, 5	
Buzzard in Menomini mythology	165, 202	CARDINAL POINTS in Potawatomi myth	209
G DE WAGA ARWAR NUMBER orrivel		CARDONA, ANTONIO SEBRANO DE. See	
CAREZA DE VACA, ALVAR NUÑEZ, arrival of, in New Spain	345, 474	SERRANO.	-
_, royal treasurer on Narvaez' expodition	347	CABON, JOSETTE, Menomini treaty signer.	28
-, journey of	lvi	-, sce Karon.	50 E9
_, narrative of Narvaez' expedition by	349	CARRON, genealogy of	50, 53
—, narrative of, translated by Ternaux	349	, medal presented to	18 45
tella Alvarado of his discoveries	352	CARBON FAMILY, importance of	40
, indian traditions regarding	589	CARTOGRAPHIO results of Coronado expe-	403
- efforts to verify reports of	354	CARVER, JONATHAN, medicine ceremony	400
- description of bison by	543, 548	described by1	11_113
necs gourde of indian medicine-men	360	—, on Cree jugglery	
, traces of, found by Coronado	505, 500	-, on Green Bay indian habitat	19
, in Corazooes valley	484, 585	—, ou progress of Green Bay	18
CABOT, SEBASTIAN, map of, cited	403	CASA DE CONTRATACION, description of	351
CARRILLO, J. R., voyage of, along Califor-		CASA GRANDE, attempts to identify with	
nia coast	411	Chichilticalli	387
CACTUS SPINES used for poisoning arrows.	285	Cass, Lewis, treaty commissioner	27, 28
CALIFORNIA, atudy of indians of	XXXVIII	-, experience of, at Ottawa ceremony	105
-, coast of, explored by Ferrel	412	CASS MANUSCRIPTS quoted on Canadian	
-, exploration of gulf of	309, 514	indian magie	144
-, peninaula of, mietaken for an island	514	— quoted on Rabbit-rock myth	117
, natives of ponincula of	514 146	CASTAÑEDA, ALONSO DE, death of	500
CALKINS, HIRAM, on Ojibwa jugglery	17	CASTANEDA, PEDRO DE, narrative of Coro-	
CAMPBELL, DONALD, at Detroit in 1761	1	nado expedition by lv, 4	
CAMPO, ANDRES DO, Portuguese compan-	400	-, manuscript of, in Lenox library 3	
ion of Padilla — remains in Qnivira		—, etory of an indian trader	345
— remains in Quivita ————————————————————————————————————	401, 544	—, explanation of troubles between Friar	
CANADIAN RIVER, journey of Alvarado		Marcoe and Estevan	355
along	391, 576	, etory of Estevan's death	360
- crossed by Coronado	397, 504	—, eaye Friar Marcos' promotion was ar-	
Cannibalism in Menomini myth . 168, 194	229, 231	ranged by Mendoza	364
Canoes of the Menomini	292	—, accusations against Friar Marcos	366
—, mythic origin of		—, mistake regarding departure of Alar-	205
—, burials iu		con	385
CANTELOUPES, introduction of, into pueblo		—, stories of revolt of Rio Grando indians.	393
country		-, credibility of his version of the Turk's	394
, i: dian use of, as food		atoriea of Quivira	470
CANYON OF THE COLORADO visited by		—, Spanish family name	511
Spaniarda		—, difficulties in manuscript of	
CAPETLAN, see CAPOTRAN.		-, peculiarities of style of	
CAPOTHAN, province in New Spain	529	CASTILLO, ALONSO DEL, same as Maldon-	,
CAPOTLAN or CAPOTEAN, indians from		ado	348
accompany Padilla		CATAWBA, proportion of warriors to pop-	
CAPTIVES held as alaves		nlation	33
CARBAJAL, death of Spaniard named		—, researches among the	xl
CARDENAS, DIEGO LOPEZ DE, name of		CATFISH, folktale of the	214
given by Mota Padilla		CATLINITE used for pipes by Menomini	248
CARDENAS, GARCIA LOPEZ, eucceeds Sa		CATTLE, early introduction of	lvi
maniego as field-master		- imported into New Spain	375
-, confusion of, with Urrea		CAVALLOS, BAHIA DE LOS, site of Narvaez'	945
- visits Colorado river lvii, 390		CEDEOS ARROYO DE LOS oposed by Con	347
-, indian village attacked by		CEDROS, ABROYO DE LOS, crossed by Coronado	584
-, Coronado protected by, at Cibola. 483		CENTIZPAC, a river in New Galicia	382
—, treachery of indiana toward		CEREMONIAL BATON described and figured.	72-73
-, indians interviewed by		- MEAL, use of, on Moki traile	488
-, interview of, with indians		CEREMONIES of pueblo indians 544,	
—, at Tiguex		-, pueblo, etudied by Fewkea	359
-, preparations for winter quarters by		- of Tiguex indians	598
—, accident to		CEREUS THURBEBII, see PITARAYA.	
-, death of brother of		CERTIFICATE of Tahekatshakemau	4

	Page [Page
CERVANTES, a Spanish soldier	503	CIBOLA, stories of, inspired by Friar Marcos	364
CEVOLA, 866 CIBOLA.		— captured by Coronedo lvii, 388, 556,	
CHAKEKENAPOK in Potawatomi myth	207	-, Castañeda'e description of	482
CHAMETLA, see CHIAMETLA.		—, Diaz' description of houses at	548
CHAMITA, ou site of Yuqueyunque 51	10 525	—, Coronado's description of	558
CHANNING, EDWARD, acknowledgments to	339		
CHANTS, Menomini ceremental	78,	-, description of	
		-, description of houses at	520
79, 86-8	1	—, cartographic history of	403
CHARCOAL used in medicine	136	—, see Zuni.	
CHARLEVOIX on Fux indian early hebitat.	19	Cicuic, see Cicuye, Pecos.	
— on Huron jugglers	139	CICUIQUE, see CICUYE.	
— on jugglery 15 — on the Menomini 15	52-158	CICUYE, synonymous with Pecoe	391
		—, description of	523, 525
CHARMS, hunting, among Menomini	67	 described by companions of Coronado . 	570, 575
—, love, of the Menomini		— described by Jaramillo	587
CHEMEHUEVI, arrow making hy the	275	—, indians from, visit Coronado	490
—, bows of the	281	-, Alvarado's visit to	491
—, stone arrowpoints of the	283	-, visit of Coronado to	502
—, stone chipping by the	283	-, treachery of indians at	509
—, stone implements of the	256	—, siege of, by Spaniarde	511
Cherino, Pero Almidez, see Almidez.		-, cartographic history of	403
CHEROKEE, proportion of warriors to pop-		-, river of, crossed by Spaniards	504, 510
ulation	33	CINALOA RIVER crossed by Coronado	584
CHEYENNE, ghost dance among	xxxix		386, 515
—, study of language of	xli	CLAN, see TOTEM.	
CHIA, indian village mentioned by Jara-	1	CLARK, WILLIAM, Menomini treaty com-	
millo	587	missioner	20, 21
-, mention of road to	594	CLASSIFICATION of indian tribes	xxvii
- cannon deposited in villages of	503	CLAUDE, see KONOT.	
-, see Sia.	ĺ	CLAW-AND-MIRROR trick	99-100
CHIAMETLA, appointment of Trejo in	500	CLIMATE of Cihola, Coronado's account of.	559
-, death of Samanisgo at 48	80, 547	CLOTHING of the Hopi	517
-, desertion of	383	— of indians at Quivira	582
CHICAGO, origin of name	238	— of indians at Sonora	515
CHICHILTICALLI, description of	516	— of indiane taken by Spaniards	495
— described by Jaramillo	584	— of plains indians	507
— described by Mota Padilla	487	— of pushlo indians	404,
-, limit of Diaz' exploration	303	517, 549, 562, 563, 569, 573,	
-, first sight of, hy Coronado	482	CLUBS, indian	498
- visited by Coronado	387	COAHUILA, a Mexican state	545
-, Coronado'e description of	554	COCHIN, 1stter from, to Mondoza	412
-, visit of Diaz to	480	Cochiti, pueblo of	525
_, visit of Friar Marcos to	475	Coco, Alvarado's name for Acoma	594
CHICHIMECAS, Mexican word for braves	524	Colima, town in western New Spain	385
-, Mexican indians	529		551
CHICKASAW, ball-game of the	129	-, illness of Mendoza at	505
CHICKENY, member of Menomini court	35	-, ravines of New Spain, characteristics	500
CHIEFS, Menomini, descent of	39, 43	Colonists of New Spain, characteristics	373
-, Menomini, gensalogy of	44-60	of	
, Menomini, succession of	44	Colonization of New Spain	374
CHIMNEYS not huilt by Menomini	253	Color significance in Menomini ceremo-	70
CHINA, coast of, connected with America. 5		nial	76 590
CHINA, COAST OI, COMMERCIAL WITH TEMPORAL OF	xliii	COLORADO, adobe of	520
CHINOGRAN BIBLIOGRAPHI, WOLK OHILLIA	207	COLORADO RIVER, discovery of	
CHIPIAPOOS in Potawatomi myth	229	—, visit of Diaz to	400, 480
CHIPMUNK in Menomini myth	220	-, visit of Cardenas to	
CHIPPEWAY, see OJIBWA.		COLUMBIA RIVER, drift of, seen by Ferrel.	412
Chippino, see Arhow Making.	129	COLUMBIAN EXPOSITION, Bureau collection	
CHOCTAW, hall game of the		at xxxvi, xxx	
-, proportion of warriors to population.	33	COMANCHE, identification of, with Teya	524
CHOUTEAU, A., Menomini treaty commis-	90 94	-, ghost dance among the	XXXXX 593
sioner	20, 21	-, linguistic affinity of the	525 509
CHRISTIANIZATION of indians, jugglery op-		Company a establishment of	502 473
posed to 1	38, 139	COMPOSTELA, establishment of	362
CHUMASH, shell drilling by ths	266	-, review of Coronado's force in	596
CIBOLA described by indians of Sonora	356 358	-, departure of Coronado from	
artent of range of	900	—, Repartura or Coronado mon	-111 211

	Pags		Page
COMUPATRICO, settlement of	515	CORTES HERNANDO, trial for murder of	
CONA, settlement of plains indians	507	wife of	473
CONANT, S., land-treaty witness	29	—, feats of	540
Connee, Henry, land-treaty witness	29	, prohably mistaken reference to, in	
Conquistadores, meaning of term in New		Ramusio	556
Spain	563	Cosmology of the Menomini	20
COPALA, name of province in great plains.	492	COTTON at Acoms, Coronado's account	
COPPER found by Coronado at Quivira	397	of	5 6 0
	577, 582	-, cultivation of, on Rio Grande	575
- recognized by Colorado river indians	405	- found at Cibola by Coronado	558
- arrows poisoned by corrosion	285	-, use of, by pushlo indiane	569
— bell found among Texas indians	350	— blanksts, native American	517
— mines, ancient, in Michigan x:	xxv, 345	— clotb at Tuesyan	489
— spaarheads on Manomini reserva	36, 37	COUNCIL FOR THE INDIES, investigates	
COQUITE, pueble of	523	charges against Cahaza da Vaca	349
CORAZONES, settlement of, by Arellano	572	COURT, INDIAN, among the Menomini	34
-, river and esttlement of	515	Cows, see Bison.	
-, description of, by Jaramillo	585	COYOTE in Selish myth	205
-, food enpply in	553	CRADLES of the Menomini	258
-, kindness of indians of		Chanes in pueblo region	521
—, or valley of Hearts, in Sonora	392	CREE, jugglery among the	141-143
—, Coronado's army in valley of	484	CREEK, proportion of warriors to popula	00
CORDAGE of the Menomini		tion	33
Corn, description of native American	518	CREMATION among pueblo indians	518
—, etorse of, kept by Indians	584	Crime among the Menomini	34
—, method of grinding, at pueblos	522, 559	CROSS, sign of, among pueblo indians	518
—, see Maize. Coronado, Francisco Vazquez, commis-		veneration for, among indians 544, raised by Coronado in Quivira	
eion of, as governor of New Galicia	251	Crow indians, arrows of the	591 2 79
—, escorte Friar Marcos to Culiacan	351 355	-, see ARSAROKA.	210
-, returns to Mexico with Frisr Msrcos.		Crows in Menomini myth	105 922
—, accompanied Mendoza to Mexico	376	- in pueblo region	521
-, request by, for investigation of per-	0,0	CRUZ, BAHIA DE LA, explored by Narvaez.	346
sonnel of force	377	CUCUMBERS, Manomini fondness for	73
—, marriage and history		Culiacan, San Miguel de	547
—, quelle revoltof minere at Amatepeque.	380	-, foundation of, by Guzman	473
-, rumors of his appointment as governor.	380	—, description of	513
—, wounded at Cibola 573, 565, 388,		-, arrival of Caheza de Vaca at	474
—, departure of, for Quivira		-, Coronado entertained at	384
—, return of, to Mexico	401	-, Coronsdo's departure from	-552
—, and of carser of	402	-, return of Coronado to	538
—, appointment of		CULT SOCIETIES of the Manomini	66
—, departure of, from Compostela	478	CULUACAN, 8ee CULIACAN.	
—, Tutahaco visited by	492	CURBANTS, wild, found by Coronado	510
-, letter written by, to survivors of Nar-		CUSHING, F. H., on Acus, Totonteac, and	
vasz' sxpedition	507, 590	Marata	357
—, separation of, from main army	508	-, on indian burials	518
—, cause of illness of 531,	538, 579	-, on indian fruit pressrves	487
—, departure of, from Culiacan	552	—, work of x xx	ví, xliv
—, regrets of, for failure of expedition	583	CUYACAN, ANDRES DE, indian ally of Coro-	
—, petition from, to Mendoza	596	nado	5 36
CORONADO EXPEDITION, memoir on 1, liv,	329-613	Directed appropriate hell governed the	100
Cortes, Hernando, defeats Narvaez	346	DAKOTA INDIANS, ball game of the	129
—, Marquie del valle de Oxitipar	350	-, mounds attributed to the	38
-, settloment at Santa Cruz	351	—, poisoned arrows need by the	285
-, declares Friar Marcoe' report to be a		Dalton, Captain, on Menomini warriore	xl
lia	367	in the Revolution	10
-, troubles of, with Mendoza	368, 409	Dance-Bags of the Menomini	18
-, expedition under Ulloa to head of gulf		DANCE INCLOSURE of the Dreamers	272
of California	369	DANCE, WAR, of the Winnebago	
-, arguments before the Council for the Indies	371	DANCES of the Menomini	25 247
—, efforts to populate New Spain	371	— of the Tahus	513
-, importation of cattle by	374	DANIEL, Franciscan friar and lay brother	474 558
-, name Nusva Eepaña givon by	403	Davis, Solomon, Oneida allotment ex-	A . A, 000
-, rivalry of, with Guzman	473	pendable by	30

	Page [Page
DAVIS, W. W. H., on destruction of New	- 0	DREUILLETTES, G., on the Green Bay tribes.	51
Mexican documents	535	DRILLING by the Mcnomini	264
Dā' wā-wýmp-ki-yas, Tusayan sun priests	518	DRUM, medicine, of the Menomiui	77, 112
DAV, mythic origin of	200	—, myetic power of	83
DAYLIOHT in Meuomini mythology	91	—, significance of the	159
DEER at Cibola	560	— used in Menomini jngglery	63
-, description of, by Colorado river in-		— used in moccasin game	
dians	405	- at Pecos	491
— in Menomini myth	201	Drunkenness, absence of, at Cibola	518
— in pusblo region	518	- among the Menomini	34 574
— of great plains	528	— among the Tahus	
DEER BRAINS, bows sized with DEMOTIC classification of indians	281 xxvii,	Durango, a Mexican state	545
-	xxxviii	-, province of New Spain	353
DESCALONA, LOUIS, labore of, at Pecos	401	—, mines iu	476
DESCENT among the Menomini	43	DWELLINGS of the Menomini	253
DE SOTO, see SOTO.		Dzhō'seQkwai'o, genealogy of	57
DIALECTS among plains indians	582		100 017
DIAZ, MELCHIOR, position of	477	EAGLES in Menomini mythology 92, 131,	
-, ordered to verify Friar Marcos' re-		, tame, kept by indians	516
ports	363	to	339
 Niza's report investigated by 547, 	553, 572	EARTH, Menomini personification of	87
-, on Niza's discoveries	383	Earthenware of indians mentioned by	٠.
-, in command of San Hieronimo	392	Castañeda	511
—, command of, at Corazones	484	—, see Pottery.	
-, exploration by 406, 480,		EARTHQUAKES near month of Colorado	
-, death of	407, 501	river	501
naw	55	ECLIPSE, effect of, at Cibola	518
—, indians uuder, in war of 1812	19	EDWARDS, N., Menomini treaty commis-	
DINWIDDIE, WILLIAM, work of	xxxvi	sioner	20, 21
DISEASE attributed to witchcraft	139	EELS, MYRON, acknowledgments to	xliii
-, treatment of, by jngglery	149-150	ELK PROPLE, myth of the	182
-, treatment of, by sucking	149	ELLIS, A. G., on Eleazer Williams	23
Divino contest in Menomini myth	189	-, on Menomini land cessions	22 46
DIVORCE among pueblo indians	521	, on selection of Menomini chief , on the Stambaugh treaty	29
-, see Marriage.		Encaconados, Sonoran use of term	358
DODGE, RICHARD I., on classification of		ERNEST, a Menomini, genealogy of	50
arrows	278	ESPEJO, ANTONIO DE, Mexican indiana	-
Do Campo, see Campo.	111	found at Cibola by	401, 536
Doos ceremonially eaten	111	-, on clothing of Znñi indians	517
- in Menomini myth	110, 101	-, on Coronado's attack on Tiguex	496
nado expedition	405, 407	—, on plaine indians	527
-, use of by plains indians 504, 507, 527,		ESPINOSA, death of 555	, 564, 586
DOMINGUEZ, quotations from dictionary		ESPIRITU SANTO river identified with Mis-	
of	545	sissippi	34€
Donado, ecclesiastical use of term	400	ESTEBANILLO, see ESTEVAN.	0.46
DORANTES, ANDRES, SURVIVOR OF Narvaez		Estevan, eurvivor of Narvaez expedition.	348
expedition	348	, qualifications as a guide	354 355
-, remains in Mexico to conduct explora-		— proceeds to Cibola in advance of Niza. —, travels of	474
tions	349	, death of 360, 475.	
—, travels of	474	-, Coronado's account of the death of	563
-, traces of, found by Coronado		-, death of, described by Colorado river	
DORANTES, FRANCISCO, mistake for An-		indians	405
dres	348	, native logends of death of	361
—, see CABEZA DE VACA.	হা হাত	ESTRADA, ALONZO DE, royal treasurer for	
DORSEY, J. O., linguistic researches by —, on indian religions concepts		New Spain	379
Drake, Francis, on indian giants		—, parentage of	474
DRAPER, L. C., on Eleazer Williams		ESTRADA, BEATRICE DE, wife of Coronado.	
—, quoted on Oshkosh		ESTREMADURA, Spanish province	511
-, quoted on Tehekatshakeman	45	ESTUFAS, descriptions of	520
DREAMER SOCIETY of the Menomini 63	, 157–161	—, description of, by Jaramillo	587
DREAMS, effect of certain	262	-, reference to	569
Dress, ceremonial, of the Menomini	74,264	at Cibola	518

INDEX TO PART 1

Page	Ps	age
ESTUFAS, very large, at Braba 511		200
-, see KIVA.		491
ETEERINGTON, CAPTAIN, and the Pontiac		594
conspiracy 130	— of the Menomini 273, 286-2	292
ETHNOLOGY, etatns of xxx	-of pueblo indians 506, 527, 549, 559, 569, 588,	593
EUDEVE, branch of Opata indiaus 537		595
EUPHORDIACEA, name of Opata poison 538	- supply of Spanish army	582
EXPLORATION by the Bureau xlvi		489
28		239
FACE-BLACKENING as mourning custom . 241	- products, collection of xxx	
FACIAL DECORATION of the Menomini. 75-76, 156 FASTING, ceremonial, by the Winnebago. 119	- 0 - 0	109
FASTING, ceremonial, by the Winnebago. 110 — in Menomini myth 224		246
FAUVEL, J. B. F., land-treaty witness 29		191
FEAST in Menomini myth	FORSYTH, R. A., land-treaty witness	29
—, ceremonial, of the Menomini 73	FOWRE, GERARD, work of xxxvi, xxx	
-, hunting, of the Menomini 151	Fowls, domestic, among the pueblos 521,5	16,
-, mortuary, of the Menomini	Fox in Menomini mythology 91, 172, 1	
-, mortuary, of the Ojibwa 68	Fox indians, early habitat of the 16,	
FEATHERING of arrows	—, expulsion of the	10
FEATHERS, indian trade in		176
—, significance of 268	l	543
—, use of, by pueblo indians 544, 559, 570		174
-, use of, for garmente 517	1	24
-, war, of the Menomini 268	l	18
Fences around Menomini graves 240-241	FRENCH AND INDIAN WAR	16
— of the Menomini	FEIO, EIO, crossed by Coronado 5	588
FERDINAND, KING, family of	FRUIT, introduction of, into pueblo coun-	
FERNANDEZ, DOMINGO, Spanish coldier,	try 5	550
death of 538	-, wild, of great plaine 5	528
FERREL, B. DE, pilot and successor of Cabrillo		519
FETICHES, found in graves at Sikyatki 519	-, see Mortuary customs.	
FEWKES, J. WALTER, excavations by 519	FURNITURE of the Menomini 2	256
—, researches at Tusayan and Zuñi 339, 359	GALERAS, JUAN, exploration of Colorado	
—, on estufes 529		189
—, on Hopi ceremonials 544, 550	GALICIA, NEW KINGDOM OF, in New Spain. 4	173
—, on snake dance 561	GALINDO, LUIS, chief justice for New	
-, on sun priests and kiva ceremonies 518		351
FIGUEROA, GOMEZ SUAREZ DE, companion	GALISTEO, pueblo of	
of Coronado		87
FINANCIAL statement xlix		L77
Fire, Menomini mythic origin of 40, 41, 128	—, messenger from Coronado to Mendoza. 392, 3	
-, Menomini personification of	—, messenger from Mexico to Coronado. 533, 5 — in Corazones	
—, perpetual, in Potawatomi myth 208 Fireerand, use of, by indians in travel-		184 537
ing		540
FIRERRAND RIVER, see COLORADO, TIZON.		241
Fire-handling by the Wabeno 151	GAME in pueblo region 518, 521, 5	
Fish in Menomini myth 125, 200, 217	— in Menomini region liv, 2	
- used by the Menomini	Games of the Menomini 241-2	
FISHHAWK in Menomini myth 200		21
Fishing by the Menomini	GARCIA, ANDRES, on effect of Marcos' re-	
FLAX, river of 554, 555	port 3	365
—, wild, on great plaine 528, 591	GARCIA ICAZBALCETA see ICAZBALCETA.	
FLETCHER, FRANCIS, on indian giante 485		559
FLETCHER, J. E., on Winnehago ceremo-		289
nial 110	GATSOHET, A. S., linguistic researches	
FLIGHT, symbols of		X)
FLINT, Menomini personification of 87	<u>.</u>	17
FLORIDA explored by De Soto		248
- explored by Narvaez		521
-, reputed had character of country of 545 FLOWERS, use of, in pueblo ceremonials 544		264
FLUTES at Pecos		-00 87
FOLKTALES of the Menomini 209-239	— of the Menomini 87, 1	
	01, 2	

Page	Page
GEOGRAPHICAL results of Coronado expe-	GREAT MYSTERY of the Menomini 33
dition 403	GREAT PLAINS, description of 527
GHOST DANCE among the Menomini 63	-, description of, by companion of Cor-
religion, memoir on	onado 570
-, study of the xxxix	-, Coronado's description of 580
GHOST SOCIETY of the Ojibwa	, dangers of traveling on 578
GIANTS in Monomini myth 205, 231	GREAT SPIRIT, see SPIRITUALITY.
-, discovery of tribe of	GREEN BAY, origin of name
-, indian, finding of, by Maldonado 484	—, indians on, in 1766
-, indian, visit of Diaz among	— abandoned by English 18
GILA RIVER, possible early visit to 353	—, land claims at 28
GILL, DR L. W., work of xxxvi, xlvii	—, progress of
GILL, J. K., acknowledgments to xlil	- visited by Jedidiah Morse 22-23
GITSCHEE, WAUBEZHAAS, Ojibwa treaty	GREY FRIARS, name of
signer 28	GRIGNON, A., on Menomini characteris-
GLODE, genealogy of 57	tics 34
—, see Konot.	-, Menomial slavory
GLUE used by indians 276, 284	-, on progress of Green Bay 18
GOATS, mountain, in pueblo country 550, 560	—, quoted on Aiâmita 56
—, mountsin, seen by Spaniards 516	, quoted on Carron
GOLD, discovery of, Suya	—, quoted on Konot
— found by Coronado at Cibola 563	-, quoted on Tomau 54, 56, 57
-, reports of, from Quivira 503, 504, 512	GUACHICHULES, Mexican native province. 545
- found at Quivira by Coronado 582	GUADALAJARA, citizens of, in Coronado's
— in Menomini myth 225	army
—, use of, in indian trade	-, defense of, in Mixton war 408, 410
GOMARA, F. L. ds, ou Chichimscas 524	—, election of magistrates at
-, on clothing of pueblo indians 517	GUADALAJARA, ANTON DE, native ally of Coronado
, description of bison by 543	
—, on illness of Coronado	GUADALAXARA, name of, changed in 1540 473 GUADALUPE CANYON, pueblos in 525
•	l m
—, on capture of Cibola	GUADIANA, Spanish river
-, on stories told by Turk indian	GUAGARISPA, sottlement of
-, on Quivirs and Padilis	-, see Arispa, Ispa.
Goose, see Geese.	Guas, province of great plains 503, 529
GORBALAN, FRANCISCO, companion of Cor-	GUATEMALA explored by Alvarado 352
onado	—, wives for settlers imported into 374
GOBMANDISM of the Menomini	GUATULCO, port of New Spain 369
GORRELL, JAMES, Green Bay governed by. 17	GUATUZACA, indian mythnlogical person-
-, abandonment of Green Bay by 18	ags
—, Menomini friendliness toward 34	GUEVARA, DIEGO DE, name of, cited by
-, on Menomini population	Mota Padilla 477
Gourd need by Estevan as sign of au-	-, indian village captured by 500
thority	GUEVARA, JUAN DE, appointment of son of. 477
—, nse of, for carrying water 490	GURVARA, PEDRO DE, appointment of, as
GOVERNMENT of pushlo indians 356, 518, 561	captain 477
— of Sonora indians 515	Gum used in blade mounting 285
— of the Menomini	GUTIERRES, DIRGO, appointment of, as cap-
GRAHAM, R., Menomini treaty commis-	tsin 477
sioner	Guyas, see Guas.
GRANADA, Coronado's name for Hawikuh. 389,	Guzman, Nuño de, president of Mexican
558, 564	audiencis
—, see HAWIKUH, CIBOLA.	—, position of, in New Spain
GRAND BAPTISTE, see RICE, JEAN B.	-, conquest of New Galicia hy 351
GRAND CANYON, discovery of lvii	, arguments of, before Council for the Indies
-, see Colorado River.	-, Culiacan settled by 513
GRAND MEDICINE SOCIETY, Menomini 66-138	-, expedition of, to Seven Cities
GRAPES, introduction of, into pushlo coun-	—, result of abuses of
try	, imprisoned in Mexico
-, wild, found by Coronado. 507, 510, 528, 582, 591 GRASSHOPPERS in Menomini myth 205	
	HACUS, use of name by Niza
— used as food	HAIR used for producing abortion 286
GRAVE POSTS of the Menomini	HAIR-CUTTING as a mourning custom 241
GRAVES, see MORTUARY CUSTOMS.	HAIR-DRESS of pueblo women 517

	Page		Page
HAIR-PLUCKING by the Menomini	210	HODGE, F. W., on Zuñi name of Acoma	490
HARLUYT, R., translation of Coronado's		, on probable identification of Teyas	524
letter by	552	-, on cotton at Tusayan	5 50
-, omissions in translation by	563	-, on pueblo of Matsaki	∙517
—, quotation from 554,		-, on native names for Taes	575
-, Znñi namo for Acoma 490,		-, on Zuñi foot racing	247
—, Znñi name for Acoma psople		HOFFMAN, W. J., memoir by, on Menomini	1 2 200
HALE, HORATIO, acknowledgments to	xliii 258	indians	
HAMMOCKS of the Menomini	519	-, work of HOLLAND LAND COMPANY, sketch of	xxxiii 21
HANO, a Tusayan village	590	HOLLAND COMPANI, SKetch of	522
HARAL, see HAXA.		—, researches of	XXXV
HAEALE, description of, told to Coronado.	576	HONDURAS, exploration of, by Alvarado	352
HARRISON, T., Menomini treaty commis-		Hoo Tshoop, Menomini tresty signer	28
sioner	21	Hopr, tribal name of indians at Tusayan.	390
HAWIKUH captured by Coronado	lvii	-, discovery of the	lvii
-, former importance of	358	—, collections from the	xxxix
—, scene of Estevan's death	361	-, natal ceremonies of	517
-, similarity of, with Albaicin	564	- paraphernalia found in graves at Sik-	
-, Spanish name for	389	yatki	519
HAWK in Menomini myth 92,	200, 233	—, tams esgles among	516
HAXA or HAYA, province near Mississippi		-, use of nrine by	522
river	1	-, see Moki, Tusayan.	
HAYNES, HENRY W., acknowledgments to.	339	Horses, cpidemic among, in New Mexico.	536
—, srror of Castafieda corrected by	501 382	-, utility of, in new countries	546
—, on date of Coronado's departure —, on identification of Cibola	389	Houses of plains indians	528
HEADBANDS of pushlo indians referred to.	549	—, see Adore, Architecture, Lodge. Huc-Aritz-pa., see Arispa.	
HEARTS of animals, uso of, as food	484	Humming-nird in Menomini myth	233
HEARTS VALLEY, named by Cabsza de		HUNTER and his sister, folktsle of the	222
Vaca	392	- and the Elk people	182
-, See Corazones.		— and the snow	216
HELL-DIVER in Menomini myth	204	-, young, myth concerning	181
HEMENWAY, AUGUSTUS, acknowledg-		HUNTING by the Menomini	272
ments to	339	-, decline of, among the Manomini	34
HEMENWAY EXPEDITION, bones in collec-		— feast of the Menomini	151
_ tion of	549	- medicine made by skunk	213
Hemes pueblos		- medicine of the Menonimi	155
—, visit of Barrionuevo to	510	- medicines, mystic origin of	93
—, see JEMEZ.	00.05	HUBON, jugglers among the	139
HENDRICK, S. U., a Stockbridge chief	22, 25	IBARRA, FRANCISCO DE, montion of	500
HENVERN LOVE OF COLORS AND ADDITE	573	IRERVILLE, L. D', colonization by	14
Hennepin, Louis, on sorcery among northern tribes	141	ICAZBALCETA, JOAQUIN GARCIA, acknowl-	
HENRY, ALEXANDER, on Ojibwa trestment	111	edgments to 339,	418, 568
of disease by jugglery	149	IDOLATRY among Tahus	513
-, on the Pontiac conspiracy	131	ILLINOIS INDIANS, population of, in 1634	15
HENSHAW, H. W., work of	I	ILLUSTRATIONS, preparation of	xlvii
xxxviii, x	. 1	Immigration, early, into New Spain	374
HERBALISTS of the Menomini	67	IMPLEMENTS of the Menomini	256
-, see Medicine-men.		INCAS, effect of stories of wealth of	350
HERNANDEZ, LUIS, Spanish soldier, death		INDIA, coast of, connected with America.	513, 526
of	538	INEMIKEE, Menominitresty commissioner	21
HERRERA, A. DE, on Coronado's visit to		INFANTADO, DUKE OF, appointment of	
Quivirs	509	brother-in-law of	477
-, on explorations by Diaz	406	INITIATION into Menomini Mitawit. 67, 68	-
-, quoted on nagualism	65	— into Winnehago society	110
—, quotation from	507	Inquisition, badge of, described	507
HEWITT, J. N. B., linguistic researches by	xl, xli	INTERMARRIAGE among the Menomini —, see Marriage.	35
-, on arrow-poisoning among Iroquoian	005	Interpreters, followers of Cabeza de	
HILLERS I K photographic work by	285	Vaca trained as	854
HILLERS, J. K., photographic work by HODGE, F. W., work of	xlviii	INTOXICANTS introduced among Menom-	011
-, acknowledgments to		ini	215
—, identification of cities of Cibols		IROQUOIAN languages, study of ths	xli
—, identification of plains indians	396	IROQUOIS, jugglers among the	139

TROOPING prisoned arrows used by the	Page		Page
IROQUOIS, poisoned arrows used by the IRWIN, MAJOR, on Sauk and Fox expul-	285	KCHEMNITO in Menomini mythology	
sion	19	Keoisse, Menomini treaty signer	28
ISLAND OF THE MARQUIS, Samp as Lower	10	KESHENA, shief, agreement of, to land	
California	351	treaty	
ISLETA, Coronsdo's visit to	492	-, town, mounds near	
—, name of Cibola at	517	Keshiene, genealogy of	
ISOPETE, see YSOPETE.		Keshimney, Menomini treaty signsr	28
ISPA, indian settlement visited by Corp-		KEY, PHILIP B., land-treaty witness	
nsdr	585	K'IAKIMA, a pueblo of Cibola	
-, see Arispa.		-, legend of Estevan's death at	
JACONA, Mendoza's letter from	551	K'iapkwainakwin, location of	358
Japanese, bows of the	281	Kirre, Amos, Menomini treaty commis-	
JARAMILLO, JUAN, on the visit to Quivirs.	396	Kichiaemtort, Menomini treaty signer	21
—, translation of narrative of	584	KILLIKINIE, of what composed	28 250
JEMES pueblos	525	—, see Tobacco.	200
-, see Hemes.		Kimiown, Manomini troaty signer	28
JERONIMO DE SANTISTEBAN, letter of, to		KINGFISHER in Menomini myth	116
Mendoza	412	KINOKE, genealogy of	49
JESUIT RELATIONS, abstracts from	xlii	KINZIE, J., JR., land-treaty witness	29
JOHNSON, SIR WILLIAM, indian conneil	10	KIOWA, investigation of the	xxxix
called by	18 17	KIVA, Coronado's description of	558
Jones, D. G., land-treaty witness	29	- described by Colorado river indians	405
JONES, PETER, jnggler lodge described by.	146	-, see Estufa.	
-, on Menomini love powders	153	KLALLAM, poisoned arrows used by the	285
-, on Ojibwa witchcraft	143	Knives of the Menomini	
-, on reputed power of medicine-bag	262	, stone, of plains indians	528
—, on the Menomini Wabeno	152	—, stone, of the Ute	106 107
Joseph, a Menomini, genealogy of	58	Kominikey, Menomini tresty signer	28
Josephine, see Dzhōseqkwaio.		Konapamik, see Shell.	20
JOSETTE, genealogy of	57	KONOT, genealogy of	51, 56
JUANA, Queen of Spain	477	Kosev, genealogy of	60
JEAN ALEMAN, name given to pushlo in-	40-	Koshkanoqna, genealogy of	49
dian	495		Ezn
—, treachery of	498	Lachimi river mentioned	553
Juan de la Asuncion, Franciscan friar in New Spain	353	La crosse, origin of game of	130
JUAN DE LA CRUZ, death of, at Tignex 4		— played by Menomini	244
JUAN RODRIGUES, ISLA DE, Spanish nams	,	LA FLESCHE, FRANE, on source of Omahs.	
for San Miguel	411	medicins rituals	62
JUEZ DE RESIDENCIA, functions of	474	LAGUNA, pueblo of	525
JUGGLEBS among Algonquish tribes	62	LAHONTAN, BARON, on Algunquian treat-	
—, myatic power of 1	04, 139	ment of disease	140
— of the Menomini 66, 97, 1		LA NATIVIDAD, arrival of Alvarado at	409
JUGGLERY practiced by the Winnebago	110	LAND assigned to Spanish settlers	374
—, compensation for	149	—, Menomini, area of — status of the Menomini	31
— described by Carver	112	LANGLADE, C. DE, Braddock defeated by .	31 16
— lodge of the Menomini 146-1	47, 255 93	—, indian council under	18
—, mystic origin of	95	- and the Pontiac conspiracy	130
KAKUENE, myth of	205	LANGUAGE as a basis of classification	xxix
KANONTEWANTETA, mother of Williams	24	—, development of	xxxi
Kansas, Castañeda's description of	528	—, diversity of, among plains indians	582
—, location of Qnivira in 3	97, 591	, difficulties of interpreting indian	394
—, see Quivira.		-, Menomini, effect of intermarriage on.	36
KANSAS BIVER crossed by Coronado	397	-, Menomini, foreign terms in	61
KARKUNDEGO, Menomini treaty commis-		—, Menomini, publications in	294
sioner	21	— of Menomini cult rituals	60
KARON, genealogy of	56	-, see VOCABULARY.	050
-, see Carron.	,,	LA PAZ, colony at, under Cortes	352
KARRY-MAN-NEE, Menomini treaty signer.	28	LARA, ALONSO MANRIQUE DE, companion of Coronado	477
Kaw-kaw-say-kaw, Menomini treaty signer	28	LARD, Menomini fondness for	477 286
KAW-NEE-SHAW, Menomini treaty signer.	28	Larvæ used as food	287

INDEX TO PART 1

Page		Page
LA SALLE in Mississippi valley 14	MAKYATA, see MARATA, MATYATA.	
LEBARNACO, Menomini treaty commle-	MALDONADO, ALONSO DEL CASTILLO, SUF-	
sioner 21	vivor of Narvaez, expedition	348
LEGERDEMAIN, see JUGGLERY.	MALDONADO, RODEIGO, appointmentof, ae	
LENOX LIBBARY, acknowledgment to lv, 339, 413	captain	477
LEON, JUAN DE, copy of ovidence made by. 598	-, oidor in New Spain	596
LEGPARD, see WILDCAT.	-, visit to seacoast by	484
LESLIE, LIEUTENANT, and the Pontiac con-	-, explores Gulf of California	392
epiracy	-, travele of	474
L'ESPAGNOL, Menomini tresty signer 28	-, camp of, attacked	499
LEYVA, FRANCISCO DE, on effect of Mar-	-, buffalo ekine given to, by indians	5 05
cos' report	-, horse of, injures Coronado	531
LIGNEY, - DE, expedition of 16	MALLERY, GARRICK, researches of	xxxii
LINGUISTICS, work in xxxix	—, indian eign language	504
-, see Language.	MALLETS, indian	498
Lino, Rio del, reference to 554,555	— of the Menomini	260
Lions, native American	Maluco, visit to, by Villalobos	412
— in pueblo region	Mä'näbüsh, etymology of	87, 114
-, mountaiu, found by Coronado at Ci-	-, signification of	162
bola 560	-, mythic origin of	87
LIPANS, poisoned arrows used by the 285	— abode of	206
LITTLE VALLEY, settlement of	and the ball game	131
LIZARDS used as food	-and the bear anamaqkiŭ	175
LLAMA, former habitat of	— and the birds	203
Lodges, ceremonial, of the Winnebago. 110	— and the buzzard	202
— of the Menomini 253	— and the kingfisher	116
—, see Medicine Lodge, Jugglery.	- and the warriors	118
Longevity among the Menomini 45	- and the water moneter	125
LOPEZ, DIEGO, appointment of, as captain. 477	— as a hunter	182
-, appointment of, as army-master 508	-, myth concerning	73
-, Samauiego succeeded by	— geneele myth	113
-, horse of, killed at Cibola 557	-, myetic gifts to	91, 118
-, adventure of, at Tiguex	-, search for	206
—, visit of, to Haxa	—, travels of	
LOPEZ DE CARDENAS, G., see CARDENAS.	MANBASSEAUX, Menomini treaty eigner	28
LORIMIER, a Caughnawaga chief	MANDAN elayes among Menomini	85
LOSMUERTOS, excavations at, in Arizona. 518 LOUISIANA, Biloxi indians of	Manibos, power derived from faith in	105 6 5
Love powders of the Menomini 67, 153-154	, indian regard for	39
Lower California, early name of	Manitouwauk, meaning of	19
-, colony in, under Cortes	MANRICH, A. DE, horse of, killed at Cibola.	557
-, Cortee' colony recalled from	Manrique de Lara, Alonso, see Lara.	501
LUCAS, native companion of Padilla 400, 535	MANUFACTURES of the Menomini	258
Luis, a Franciscan friar 556, 565, 579	Map drawn by Coronado	392
Luis de Escalona, settlement of, at	- showing results of Coronado expedi-	002
Cicuye 592	tion	403
Luis de Uneda remains at Cicuye 401, 534, 535	MAPLE SIRUP, use of, by Menomini	. 286
Lung Woman in Menominimyth 226	MAPLE-SUGAR making	287
,	-, mythic origin of	173
MACAQUE, a pueblo eettlement	MâQKATÂBI, genealogy of	57
—, see Matsaki.	MARATA, Coronado'e account of	560
MACCAULEY, CLAY, on Menomini Dreamer	- identified with Matyata	357
society	-, mention of, by Diaz	550
McGee, W J, researches of	Marco Polo, quotation from	571
MCKENNEY, R. T., treaty commissioner 21	-, etories of, compared with Castaneda	345
MCKENNEY, T. L., treaty commissioner. 27,28 MACKINAC, myth concerning	MARCOS, see NIZA.	
	MARCOUX, PERE, on early mission records.	24
MACKINAW, capture of	MARGARET, a Menomini, genealogy of	57
	MARJORAM, native American	517
MAGIC performed by the Wabeno 151	-, wild, found by Coronado	510
, see Jugglery.	-, wild, of great plaine	528
MAGO, Opats word for poisonous plant 538	Marksmanship of indiane	499, 507
MAGUEY, use of, for clothing by indians. 569	MARQUÉS, ISLA DEL, name of, given to	
MAIZE, description of	Lower California	486
-, see Corn.	MARQUIS OF THE VALLEY, title of, given to Cortes	473
•		4 (3

	~ .		
MAZORIO OF THE VALVEY ON CORTS	Page	Marcons Pears DE adventure of at	Page
MARQUIS OF THE VALLEY, see CORTES. MAREIAGE among the Tahus	513	MELGOSA, PABLO DE, adventure of, at Tiguex	496
— at Cibols		MELONS, native American	516
of settlers favored by government	374	-, stories of, kept by indians	584
MARTIN, DOMINGO, soldior with Coronado	597	MENDIETA, G. DE, cited on work of friars	
MARTIN, M. L., on Menomini land treaty.	26	in New Mexico	401
MÄSHA MANIDO, meaning of	39	MENDOZA, ANTONIO DE, Cabeza de Vaca	
MASKOTIN habitat in 1634	15	entertained by	348
MASON, O. T., on arrow classification	275	-, unsuccessful expedition of, under	
_, on arrow mounting	278	Dorantes	349
, on compound bows	281	-, effects of administration of	350
MASTODON in Potawatomi myth	209	-, plans of, for exploring expeditions	352
Máta, a pueblo milletone	522	-, instructions from, for Niza	354
MATÁRI, a pueblo milletone	522	-, report of, on Niza's discoveries	363
MATAPA, a settlement in Sonora	355	-, petitions by, for right of conquest	368
MATS of the Menomini	258	-, endeavors to prevent Cortes' expedi-	
— used in honsehuilding	255,514	tione	369
— nsed in medicine lodge	71 - 72	—, interference with navigation by	370
MATSARI, Cihola pueblo, description of	493	-, right of, to explore confirmed	373
—, ruins of pueblo settlement	517	—, importation of cattle by	375
- visited by Coronado	594	—, family of	376
MATSHIEINE, member of Menomini court	35	—, appointment of Coronado by	474
MATTHEWS, WASHINGTON, on llama in		-, friendship of, for Coronado	476
pueblo country		-, address to soldiers by	478
MATYATA, former New Mexican pueblo		-, instructions of, to avoid trouble with	400
MAUNE-HAY-RAITH, Menomini treaty		indiane	496
signer		—, complaints of, regarding arms	540
MAURAULT, J. A., on Abnaki genesis		—, requests for arms by	378
, on Ahnaki jugglery		-, disappointment of, on Coronado's re-	401
—, on Abnaki totemism MAYA CODICES, study of		turn.	401 596
MCHEMNITO in Menomini mythology		—, investigation ordered by —, agreement with Alvarado	409
MEAL, sacred, use of, at Tusayan		I	551
MEDAL presented to Carron		, illness of	470
MEDICAL preparations of the Menomini		MENOMINI, investigation of the	xxxiii
MEDICINE defined		—, memoir on the	
—, hunting, of the Menomini		MENOMINI E-VER, Menomini name of	39
- myetery in Potawatomi myth		MENSTRUATION, mythic origin of	173
, myetic origin of 89, 90, 92-93, 119		MERCATOR, G., map by, cited	403
-, practice of, by jugglery		MESA, Spanish soldier, cured by quince	
- preparations of the Menomini		jnice	538
used in ball game		MESAKKUMMIKOKWI in Potawatomi myth.	209
_, see DISEASE, JUGGLERY, MAGIC.		MESCALI, native American liquor	516
MEDICINE BAGS of the Menomini 75, 8	33-84, 261	MESQUITE, native American fruit	515
- of the Winnehago		MESSIAH CRAZE among the Menomini	68
, origin of		-, see Ghost dance.	
- in Potawatomi myth	. 208	METEORS in Menomini myth	210
—, reputed power of	100,	MEXICAN corcerers 138,	150-151
102, 104, 111, 113, 156			363, 375
MEDICINE-LODGE of the Menomini		MEXICO. GASPAR DE, native ally of Coro-	
—, Menomini, construction of 70		nado	536
—, Menomini, diagram of	. 75	MICEE POOIO, reference to	571
—, Mä'näbŭsh'e injunction regarding	. 199	MICHIGAN, ancient copper mines in	XXXV
, orientation of		MICHILIMACRINAC, siege of	18
MEDICINE-MEN, anthority of		Michoacan, province in New Spain	473
— of the Menomini.	. 66	—, journey of Mendoza across	478 xxxi
MEDICINE-SOCIETY of the Menomini	. 66, 138	MIDEWIWIN of the Ojibwa	67
MEDICINE-SONG in Menomini ceremonial	. 94	MIGRATIONS, extent of, of various tribes	34
MEDICINE-WOMEN, arrangement of, in		-, southern, of Menomini	218
Menomini ceremonial		Mills of pueblo women	52
MELAZ, JUAN		MILLS, N., Menominitreaty commissioner.	2
nado		MILWAUKEE, indians at, in 1673	18
wounded at Cibola	. 557	MINDELEFF, Cosmos, researches by	
- exploration of Colorado river canyon	8	MINDELEFF, VICTOR, reference to memoir	
ьу	. 489	hy	xlvii

	Page		Page
MINDELEFF, VICTOR, ground plan of Hawi-		Morse, Jedidiah, on Menomini marriage	
kuh by	263	—, on Menomini population	33
-, on pueblo mealing troughe	522	-, on Saux and Fox expulsion	19
MINER, JESSE, land-treaty witness	29	—, work accomplished by	22
Mink in Menomini myth 134,		MORTAR, substitute for, among pueblo	
MINNESUTA, pipeetone quarries in	XXXV	indiane	520
MISSIONARIES, Spanish, early enccess of,	28	Mortars of the Menomini	257
among indiane	551	MORTUARY ceremonials, Menomini	73
-, Spanieb, introduction of fruit by	550	— customs, Menomini 68-69	
MISSISSIPPI RIVER described by Cas-		- feast of the Menomini	69
tañeds	529	— feasts of the Ojibwa	68
— described to Coronado	504	Moses, Bernard, ou Casa de Contratacion	351
, description of	493	Moss, mythic origin of	164
-, Menomini name of	218	MOTA PADILLA, M. DE LA, acknowledg-	
—, mention of	510	ments to	414
-, Narvaez wrecked at mouth of	347	-, historian of New Galicia	375
Missouri slaves among the Menomini	35	-, description of Cibols by	483
- RIVER mentioned by Caetafieda	529	-, on Chicbilticalli	487
MITAWIT of the Menomini	66–138	-, on Coronado's route from Culiacan	386
—, origin of the	114	—, on death of Friar Juan	401
— ceremonies, decline of		—, on death of Samaniego —, on discovery of Colorado river	480 407
-, form of procession in -, list of members of	84-85	-, on indian giants	485
MITAWOK and Wabenosk compared	155	—, on atories told by Turk indian	492
MITCHELL, MARY M., illustrations pre-	100	—, on Torre's administration	474
pared by	xlvii	-, quotations from writings of 476,	
MIXTON PEÑOL, capture of	411	480, 483, 486, 487, 492, 497, 498, 500, 504,	
— WAR, causes of	408	518, 519, 520, 521, 522, 523, 530, 531, 535	
Mnemonic songs of the Ojibws	106	MOTECUHZOMA conquered by Cortes	345
Moazoninee, Ojibwa treaty eigner	28	MOTOLINIA, T. DE, correspondence of,	
MOCCASIN GAME of the Menomini	242	with friare accompanying Coronedo	413
MOCCASINS of the Menomini	268	Mounds, exploration of	xxxvii
-, use of, by pueblo women	517	— on Menomini reservation	36, 37
Mochila, settlement of	515	MOUNTAIN GOAT, horns of, eeen by Cor-	
Mochilagua, indian settlement of	515	onado	387
MODELING, work in	xlvii	MOUNTAIN LION, see LION.	0.17
MOHAVE, foot racing by the	246	MOURNING custom of the Menomini MOUSE in Menomini myth	241
Mohekunnuck, see Stockbridge.	287	Mozobong, Ojihwa treaty eigner	182 28
Moki, rabbit-hair mantles at	517	MUEQUOMOTA, Menomini treaty commis-	20
-, name for pueblo esttlements at Tu-	011	eioner	21
eayan	390	MULBERRIES, wild, found by Coronado. 507	
-, see Hopi, Tusayan.		Muñoz, -, copy of Alvarado's report	
MOLINA on name of Chichilticalli	516	hy	594
- on meaning of tlauele	524	—, documents copied by 572	, 580, 584
Moneeto Penayske, Ojibwa treaty signer	28	MUNSEE, land cession to	26, 31
Monominee Casbee, Ojibwa tresty signer	28	- land purchase at Green bey	23
MONTCALM, Menomini at fall of	16	— population and lands	31
MONTEJO, —, feats of, in Tabasco	540	Music, Menomini, character of	105
MONTEZUMA, see MOTECUHZOMA.	200	— of Pecos indiane	491
MOONEY TANKS morner by an about	209	— of pueble indians	
MOONEY, JAMES, memoir by, on ghost-dance religion	7 1	— used in ceremony	111 112
-, on identification of Querechos	l, lviii 396	Muskrat in Menomini myth	134
-, researches by xxxvi, xxxix, x		MUTINY of Spanish settlers at San Hier-	
MOORE, N. H., Menomini tresty commis-	,	onimo	502
eioner	21	MYANMECHETNABEWAT, Menomini treaty	
Moose and the Catfish folktale	214	signer	28
— people, defeat of the	182	MYSTICISM among indiana	li
MCRA RIVER, tributary of the Canadian	397	MYTHOLOGY of the Menomini	161-239
MORGAN, LEWIS H., on adobe	520	-, work in	xliv
MORSE, JEDIDIAH, on death of Tomau —, on maple-sugar making	55	MYTHE concerning Menomini toteme	39-41
-, on Menomini food	287 290	NAGUALISM of the Mexicans	85 11F
-, on Menomini land claime	290 21	-, see Jugglery, Magic, Medicine-men.	65, 115
		, , MAGIO, MEDICINE-MEN.	

	Page		Page
NAJERA, birthplace of Castañeda	470	NIZA, MARCOS DE, effect of report of, in	
NAMATAM, genealogy of	57	New Spain	365
Nanaboojoo, see Mä'näbüsh.		-, reports of, investigated by Diaz 480,	547, 558
NAPNI NAIOQTÄ, folktale of	228	-, eatisfiee doubts raised by Diaz	384
NARVAEZ, PANFILO DE, ordered to conquer	İ	-, mistakes of, concerning Cibola	578
Cortes:	345	-, description of bison by	543
-, imprisoned in Mexico	346	-, on indian pueblos	520
-, authority for explorations granted to.	346	-, sermon hy	482
-, expedition of	349	-, return of, to Mexico	
_, loses vossel on voyage from Spain	346	NOCHISTLAN, death of Alvarado at	410
-, route of expedition of	347	NOKOMIS in Menomini myth 87,	
-, drowned off mouth of Mississippi	347	NOQUET, habitat of the	36
loes of expedition of	474	NOTTAWAY, land cession to the	25, 26
-, expedition, rumors of enryivore of,		NOUKEK INDIANS identified	15
heard by Coronado	507, 590	NOVACULITE quarries in Arkaneas	XXXV
NATIVIDAD, departure of Alarcon from	478	NUNEZ, PEDBO, on effect of Marcos'	
NAVAHO, collections from the	xxxix	report	366
NAVARRETE,, cited on date of petition of			
Cortes	367	OATS, wild, of great plains	528
NAVARRO, GARCIA, on effect of Marcoe'		OAXACA, MARQUÉS DEL VALLE DE, title	
report	366	of, given to Cortes	473
NEBRASKA, description of, by Caetaueda.	528	OBANDO, FRANCISCO DE, killing of, hy	
	397	indiane	499,500
—, location of Quivira in —, description of Quivira	591	-, see Ovando.	
NEEOLE, nee of, among indians	562	OCKEWAZEE, Ojihwa treaty eigner	28
NEGRO slave, Estovan a purchaser of	348	ODERIC, FATHER, Menomini grammar and	
NEOROES, island of	545	dictionary by	295
, mention of, in New Spain 348, 379,		OFFENSIVE FOOD	287
- with Coronado		Offering of tobacco by Menomini	252
-, death of, accompanying Coronado		OGDEN, D. A., land cale to	22
NEMOAK SOCIETY of the Menomini		OGDEN LAND COMPANY, effect of Stam-	
NEPISSING, jugglere among the	62, 138	baugh treaty on	30
NEVADA, arrowpoint material found in	283	, —, operations of	22, 23
Newfoundland, Spanish name for	513	Onio, archeologic exploratione in	xxxvi
New Galicia, conquest of	372	OJIBWA and Meuomini intercourse	269
-, demoralization of Coronado's army in.	401	—, hall game of the	128-129
-, description of	513	-, foot-racing by the	246
— explored by Nuño de Guzman	351	— influence on Menomini language	61
-, uprising in, during Mixton war	408	—, investigation of the	xxxiv
New York indians, land cession to	25, 26	-, jugglery of the	146
—, land treaty with	29	—, land treaty with the	27
-, westward removal of	23	-, maple sugar among the	288
NEXPA RIVER followed by Coronado	585	-, medicine society of the	67
—, identification of	387	—, Menomini country claimed by	38
Niagara, indian council at	18	, mnemonic songs of the	106
Níaqtawápomi, a Menomini chief	44	, enow-enake game derived from	244
—, member of Menomini court	35	— treatment of disease by jugglery	149
—, portrait of	50	-, witchcraft among the	143
NICHOLAS, the Venetian, quotation from.	571	OJO CALIENTE visited by Alvarado	59-
NICOLLET, JEAN, explorations hy	12, 15	—, a Znāi summer village	358
NIGHT, mythic origin of	200	OKEMAWABON, genealogy of	60
Niópet, a Menomini chief	44	OLD SOUTH LEAFLET, translation of Coro-	
-, genealogy of	48	nado's letter in	552
-, member of Menomini court	35	OMAHA, source of medicine rituale of	62
—, portrait of	49	Oñate, Christobal de, acting governor	
	43	of New Galicia	351
—, importance of family of	62, 138	—, Coronado entertained by	478
Nipissing regarded as sorrerers	353	—, defense of New Galicia hy	408
NIZA, MARCOS DE, Vieit of, to Cibola	354	—, testimony of	598
-, career of, in Peru	474	ONATE, COUNT OF, appointment of nephew	
-, travels of		of	477
valley	359	Oñate, Juan de, reduction of pueblos by.	524
-, experience of, after Estevan's death	360	ONEIDA, Eleazer Williame among the	2
-, visit of, to valley containing gold	362	- land cession	26
—, eelection of, as provincial of Francis-		- land purchase at Green Bay	23
cans	364, 476	- population and lands	31

INDEX TO PART 1

	Page		Page
ONEIDA, tresty with the	30	PANTHER and the rabbit, folktale of	221
— visit to Green Bay	23	Panuco, reference to	592
Onondaga land purchase at Green Bay	23	— bay, location of	346
Onorato, companion of Frier Marcoe	355	PAPA, title of, given to priests at Zuñi	518
OPATA, a tribe of Sonora	537	PARKMAN, F., on d'Iberville'e coloniza-	
-, houses of the	515	tiou	14
OPUNTIA TUNA. See TUNA.		-, on French and English relations with	
OREGON, coast of, explored by Cabrillo	411	Indiane	17
ORIENTATION in juggler ceremony	147	—, oo Niagara indian council	18
of medicine-lodge		-, on the Pontiae conspiracy	130
ORNAMENTATION of pipes	248	PASQUARO, visit of Mendoza to	478
— of quivers	281	PATEATLAN, see PETATLAN.	204
ORNAMENTS OF the Regionism	24	PAWNEE mode of heir dressing — slaves among the Menomini,	394
OROZCO Y BERRA on Mexican nahualiem.	151	PEACE oeremonies at Tignex	35 400
ORTIZ, survivor of Narvaez' expedition	348	-, form of making, at Acoma	496
OSAOR slaves among Menomiui	35	PEACE PIPE of Menomini tradition	491 218
Oskashe, Menomini tresty eigner	28	PEACHES, introduction of, into pueblo	210
Oshkosh, agreement of, to land treaty	31	country	550
-, biographic notes on	46, 47	PEARLS on coast of Gulf of California	350
-, importance of family of	45	PECOS, labors of Friar Descelons at	401
—, genealogy of family of	45	— visited by Spaniarde	
-, family of, of pure blood	35	-, see Cicuye.	2 1 11, 002
-, genealogy of	46	PROS RIVER crossed by Spaniarde	504
—, grave of	240	Pemabeme. Menomini tresty signer	28
-, meaning of	46	PEMMICAN used by plains tribes	528
OTTAWA and Potawatomi intermarriage	44	PENETRATION of arrows	280
— and Potawatomi relationship	44	PENNYROYAL, native American	
, enclavement of captives by the	35	PENONAME, Menomini treaty commis-	,
- indians at Braddock's defeat	16	eioner	21
—, original totem of the	44	PEORIA language, study of the	xli
— eleight of hand	105	PEREZ, ALONSO, companion of Coronado .	597
OTTER in Menomini myth 91, 13		PEREZ, MELCHOR, mention of slave of	592
— in pueblo region	518	PEREZ DE BOCANEGRA, HEBNAND, testi-	
Ovando, Francisco de, treatment of, by		mony of	596
indians	522	Perez de Ribas, Andres, see Ribas.	
—, companion of Coronado	477	PERSONAL NAMES in Menomini myth	165, 166
	404	PEEU, Alvarado's expedition to	352
OVIEDO Y VALDEZ, G. F. DE, on Corazones.	484	PESTLES of the Menomini	257
—, on Indian clothing Owänognio, genealogy of	515	PETATES, or mats, used for houses	515
Owens, J. G., on Hopi dress	58 517	PETATLAN or PETLATLAN, indian settle-	
—, on Hopi mealing troughs	522	ment in New Galioia	355
Own in Menomiui myth 91, 17	1	—, description of	
OXITIPAR, district of, in New Spain	472	, description of, by Jaramillo	584
		-, description of indiene of	568, 572
PACASAS, Ternaux's name for Pacaxes	514	-, indian from, captive and interpreter	E00
PACAXES, indian tribe of Culiacan	514	at Cibola	563
PADDLES made by the Menomini	294	-, friendly indians at river of	548
PADILLA, JUAN DE, leader of friare with	400	-, river of, in Sinaloa	348
Coronado	400	PHELDS AND GODWAY indication land	
—, visit of, to Tusayan —, accompanies Alvarado	488 391	PHELPS AND GORMAN indian land pur-	01
-, report of discoveries by	594	PHILIP, King of Spain	21
-, journey of, to Quivira 571, 57		PHILIPPINE ISLANDS	474
–, remaine in Quivira		Philosophy of the Menomini	545 liii
PAEZ, JUAN, report of Cabrillo's voyage by	411	PHOTOGRAPHIC WORK	xlviii
Pahos, reference to	578	Picones, native American fish	517
PAINT found in graves in Sikyatki	519	PICTOGRAPHY, mnemouic, of the Ojibwa.	108
-, secred, origin of	91	—, work in	xxxi
PAINTING of pueblo indians	558	Picuris, pueblo of	519
PAIUTE, stone arrowpoints of the	282	—, name for Acoma among	492
PALMOS, RIO DE, probable identification of.	346	—, name of Taoe among	575
PANAMINT, stone arrowpoints of the	282	Pigeon in Menomini myth	233
Paniagua, Juan, miraculous recovery of.	500	Pike, Z. M., quoted on the Menomini	34
Panico, see Panuco.		—, quoted on Tomau	54

.

Pege	Pags
PILLING, J. C., bibliographic work of xlii,	PUESLO, use of term by Niza
xlviii, xlix	- method of building 520
PIMA, cultivation of cotton by the 350	- settlements, description of, by Colorado
—, Friar Marcos among the 356	river indians 404
PINE NUTS, use of. as food 517, 518	- settlements, description of, by Sonora
Piñon nuts, use of, as food 517, 522	indians
Pipes of the Menomini 159, 247, 253	PUERCO RIVER, pusblos on 491
— found at Sikyatki	Pu: cell, -, on proportion of warriors to
PIPESTONE quarries in Minnesota xxxv	population
PITAHAYA, native American fruit 515	PURIFICACION, defense of, in Mixton war. 409
Pizarro, Francisco, purcheses Alvara-	Pyromancy among Algonquian tribes 153
do'e expedition	
-, struggles of, in Pern 376	QUACRICHULES, see GUACRICHULES.
PLAINS, Spanish soldiers lost on 508	QUAREZ, AGONIEZ, wounded at Cibola 557
—, descriptions of indians of 527, 578, 580	QUEBEC, Menomini at siege of
-, see Great Plains.	QUERECROS, description of
Plants used as tobecco	—, description of, by Coronado 580
-, see Medicine.	-, description of, by Jaramille 587
Flums of great plains 528	- identified with Tonkswa 396
Plumstone game of the Menomini 241	—, manner of life of 504
in Menomini myth 188	QUERES, PUEBLOS of the 525
PORARES, F., death of	QUINCE JUICE, use of, as poison antidots 537, 541
Poison, native, of Sonora	OHIRIX Spaniarde visit province of 503 519 525
, use of, by indians 500, 502	
POISONED ARROWS discussed 284	QUIVERS of the Menomini
PONTIAC, hostility of, toward English 18	QUIVIRA, causes for stories of Turk regard-
-, ball game during conspiracy of 130	ing 588
-, Menomini participation in conspiracy	—, cartographic history of 403, 544
of	-, descriptions of, received by Coronado. 393,
Population of the Menomini	576, 580
—, proportion of warriors to	-, departure of Coronado for 503
— statistics, difficulties of obtaining 33	- visited by Coronado
PORCUPINE, folktale of the	—, description of
— found by Coronado at Cihola 560	-, description of, by Coronado 582
POTAWATOMI and Ottawa intermarriage. 44 — and Ottawa relationship 44	—, description of, by Jaramillo 589
- and Ottswa relationship 44 - at Braddock's defeat	—, mention of
-, dreamer society of the	-, death of Friar Padilla st 401
, babitat of, in 1634	
- story of Nanaboojoo	RABBIT and the panther, folktals of 221
Potseers in Wisconsin mounds 38	- and the saw-whet, folktale of 200
POTTERY formerly made by Menomini 257	- in Menomini myth 87, 113, 126
— found at Sikyatki 519	in Potawatomi myth 207
— of pueblo indians	_ rock, myth of the
POULTRY HOUSES of the Menomini 255	- skina, use of, for garments 517
POWELL, J. W., on indian linguistic	RACCOON and the blind men, folktale of 211
stocks	RACES of the Menomini 245
_, stone knives collected by 283	-, see FOOT-RACE.
POWOIYSNOIT, Menomini treaty signer 28	RAFTS made for Diaz by Colorado river
PRAIRIE DOGS seen by Coronado on great	indians
plaina 510, 528	, use of, in crossing Colorado river 486
PRESENTS, distribution of, at Mitawit cere-	RAIN, Worship of, by pueblo indians
mony 104	— ceremony of the Menomini
PRICE, C. M., Menomini treaty commis-	, Menomini mythic origin of 40
sioner21	
PRICELY PEAR, see TUNA.	RAMIREZ UE VARGAS, LUIS, see VARGAS. RAMUSIO, G. B., translation of Mendoza's
PRIESTS of proble indians 518	letter by
—, tee MEDICINE-MEN.	-, translation of Coronedo's letter by 552
PROPERTY, Menomini inheritance of 43	, quotation from
marks on arrows 278	RATTLE described and figured 148
PROSOPIS JULIFLORA, see MESQUITE.	good of the Menomini 77.78
PROSTITUTION among the Tahus 513	
PRUNES, wild, found by Coronado 507, 582, 591	tic orderin of
PROCEEDING MORE IN	The second of the second second
PTOLEMY, maps in geography of, cited 403 PUALA, Espejo's name for Tiguex pueblo. 496	
Publications, report on	
FUBLICATIONS, IONULUUM	

INDEX TO PART 1

	Page		Page
RED RIVER, identification of, with Zuñi		SAMANIEGO, LOPE DE, death of 383	
river	482	-, testimony concerning	597
-, possible southern limit of Coronado's		SANBENITOS, description of	
route across plains	399	SANCHEZ, ALONSO, soldier with Coronado.	
REGINALD, a Menomini, genealogy of	49	SANCHEZ, PERO, effect of Friar Marcoe'	•
RELATIONSHIP among the Menomini	43	report	366
Release of arrowa	280	SANDIA, name for Acoma at	492
RELIGION of plains indians	578	SAN DIEGO, pueblo of	525
- of pueblo indiana	573	SAN FELIPE, pueblo of	525
- of the Potawatomi	207	SAN FRANCISCO BAY overlooked by Ferrel.	412
— of the Tahua	513	SAN GABRIEL, vessel in Alarcon's fleet	385
- of Tignex indiana	575	SAN HIERONIMO DE LOS CORAZONES, found-	
- comparativa, atudy in	lx	ing of	484
RELIGIOUS BELIEFS, classification of	Ix	-, settlement of, under Diaz	408
RESIDENCIA, definition of	474	-, description of town of	515
REVOLT of pueblo indiana	392	-, events in, during Diaz' absence	501
REVOLUTION, Menomini warriora in	18	-, destruction of	530
RIBAS, ANDRES PEREZ DE, on Petlatlan	515	SAN JUAN, pnoblo of	510
RIBERGS, EL FACTCE, companion of Coro-		SAN JUAN RIVER named by Coronado	586
nado	477	SANJURJO, ALVARO DE, representative of	
RICE in Menomini mythology	40	De Soto in Mexico	380
—, wild, used by Menomini	290	SAN LUCAS ISLANDS, death of Cabrillo at .	411
RICE, JEAN B., a Caughnawaga chief	24	SAN PEURO BAY visited by Ferrel	412
RICE, MARY ANN, mother of Williams	24	- RIVER in Arizona	387
Riegs, S. R., linguistic manuscript by	xl	- VALLEY visited by Niza	359
RIO DE LA PLATA misgoverned by Cabeza		SANTA ANA, pueblo of	525
de Vaca	348	SANTA BARBARA, visit of Ferral to	412
RIO GRANDE, disappearance of, under-	0.10	SANTA CLARA, visit of Forrel to	412
ground	511	SANTA CBUZ, colony at, under Cortes	351
-, diacovery of; by Alvarado		- ISLAND, visit of Ferrel to	412
-, ice of, crossed by Spaniards	503	- RIVER in Arizona	387
-, limit of Narvaez' territory	346	SANTA CRUZ, ALONSO DE, early map of city	
—, puebloe near		of Mexico by	363
- visited by Spanish soldiers	390	SANTIAGO, use of, as war cry 388,	
Rope-making by the Menomini	260	SANTO DOMINGO, pueblo of	525
ROSE-BUSHES, wild, found by Coronado	507,	SAR-RAY-NUM-NEE, Menomini treaty eign-	
•	510, 517	er	28
ROWLAND, THOMAS, land-treaty witness	29	SAUK, enalavement of captives by the	35
RUDO ENSAYO, quotation from, on poison.	538	-, expulsion of the	16
Ruins, discovery of, by Alvarado	594	SAUK AND FOX expelled from Green bay .	19
-, see Mound, Puerlo.		SAU-SAY-MAN-NEE, Menomini treaty sign-	
RUSHES used for mata	259	er	28
Character Westernaments		SAVAGE, JAMES, on natural products of	
SAABEDRA, FERNANDARIAS DE, appoint-	401	Nebraaka	528
ment of, at Chiametle	481	SAVAGE, T. H., mound investigation by	36
SAABEDRA, H. A. UE, mayor of Culiacan SACATECAS, see ZACATECAS.	988, 984	SAW-WHET, rabbit and the, folktale of	200
Saint Regis land cassion	90	SCARAMOIO, name for a Spanish grass	555
SALAZAR, G. DE, royal factor for New	26	SCHOOLCRAFT, H. R., land-treaty witness.	28
Spain	E00 E07	SEBASTIAN, native companion of Padilla.	400, 535
SALDIVAR, JUAN DE, companion of Coro-	590, 597	-, negro slave of Jaramillo	592
nado	477	SEDELMAIR, PADRE, on indian giante	485
-, liautenant to Diaz	477	Selish, beadwork introduced among	269
—, carries Diaz' report to Mendoza	548 382	- myth of the coyote	205
—, explorations by	480	SEMINOLE, proportion of warriors to pop-	
, adventures of, at Tiguex	496	ulation	33
-, Indian village captured by	500	SENECA land purchase at Green bay	23
, eacape of indian woman from	510	—, removal of, to Green bay	23
SALISHAN BIBLIOGRAPHY, work on	xliii	Senora, see Sonora.	
SALT among pueblo indiane	550, 559	SERGEANT, JOHN, Stockbridge missionary	22
- found at Zuñi	389	Seri, Coronado's account of	554
— found by Spaniards on great plaina	510	-, nas of poison by	538
-, natural crystale, finding of, in Ari-		SERPENT in Menomini myth	132
zona	490	SERBANO, FRANCISCO, on offset of Marcos'	
— not used by the Menomini	286	report.	366
Samaniego, Lope de, appointment of, as	477	SERRANG DE CARDONA, ANTONIG, teatimo-	507

	Page		Page
SERVANTES, see CERVANTES.	ŭ	Silver, use of, by pueblo indians for glaz-	
SEVEN CITIES, stories and legends con-		ing	526
cerning	363, 553	—, use of, in indian trade	472
-, expedition to, under Guzman	473	- workers, stories of	473
-, see Cibola, Zuni.		SIMPSON, JAMES H., on location of Quivira.	397
SHAMANS of the Menomini	61–62	— on location of Tiguex	491
-, see MKDICINE-MEN.		Sinew used for bowstrings	275
SHANOT, genealogy of	57	- usod in arrow-making 276	, 277, 278
SHASHAMANEE, Menomini treaty commis-		- used in blade-mounting	284
SHAWANO OF SHAWAND Jones 641 25	21	Sinaloa, river and settlement of	515
SHAWANO or SHAWNEE danco of the Me-		—, see Cinaloa.	
nomini	248	SIOUX, ceremonials of the	111
- language, study of the	xli	—, ghost dance among the	xxxix
-, meaning of term	247	Sisseton, poisoned arrows used by the	285
SHEA, J. G., on Cabeza de Vaca's route	345	SITTING BULL, character of	63-64
-, on Menomini language	348	SIX NATIONS, Wisconsin land treaty with.	31
—, on Menomini native name	60 19	SKIN-DRESSING by the Menomini	261
—, on Menomini population	12 33	SKULLS used by Acaxes to decorate houses	
-, on possible conjunction of Coronado	00	SKUNK, folktale of the	213
and De Soto	371	— in Menomini myth	239
SHEEGAD, Ojibwa treaty signer	28	SLAVERY among pueblo indians — at Pecos	548
SHEKP given to friars by Coronado	592	- among the Menomini	491
-, merino, imported by Mendoza	375	SLAVES, captive indians used as, by Span-	35
-, mountain, description of, by Castañeda	487	iards	400 510
-, native American	516	- in army of Coronado	402
- taken by Spanish soldiers for food. 501,		SLEIGHT OF HAND, see JUGGLERY.	202
-, see MOUNTAIN GOAT.	,.	SMET, P. J. DE, on story of Nansboojoo	207
SHEEWANBEKETOAN, Ojibwa treaty signer.	28	SMITH, BUCKINGHAM, Cabeza de Vaos's	20,
SHEKKATSHOKWEMAU, see TSHEKATSHA-		relation translated by	347, 474
KEMAU.		-, copy of Alvarado's report printed by.	594
SHELL, magic, of the Menomini	75	—, documents printed by	
-, sacred, described and figured	101	-, quotation from document printed by	590
—, sacred, given to Mä'nähŭsh	91	SMOKE OFFEBING by the Potawatomi	209
-, sacred, in pictography	109	SMOKING among the Menomini	251
-, sacred, mystic power of 102-	104, 112	-, ceremonial, by the Menomini	78,
-, sacred, of the Winnebago	110	80, 81, 83, 85, 88, 99,	
— used as spoons	256, 257	—, ceremonial, in pictography	109
— used in bead-working	265	Snake-bag trick	97
— working by California tribes	266	SNAKE CEREMONY of the Menomini	36
Shinguaba Wossin, Ojibwa treaty signer.	28	SNAKE DANCE, significance of	561
Shivwits, stone knives among the	283	SNAKE POISON, use of, by indians	500
SHOANK-AY-PAW-KAW, Menomini treaty		SNAKEROOT, use of, by the Menomini	291
aigner	28	SNAKES, absence of, on great plains	513
SHOANK SKAW, Menomini treaty signer	28	-, in Menomini myth	132
SHOANK-TSHUNKSIAP, Menomini troaty		—, worship of, among Tahns	513
eigner	28	SNABES of the Menomini	274
Shoshom, linguistic affinity of the	525	Snow, mythic destruction of	216
-, stone arrowpoints of the	282	SNOWSHOES in Menomini myth	179
SHRINES of Sonora indians	515	— of the Menomini	263
SHUNIEN, genealogy of	58	SNOW-SNAKE game of the Menomini	244
-, portrait of	59	SOBAIPURI, Friar Marcoe among the	356
SIA, pueblo of	525	-, knowledge of Cibola among	358
— mentioned by Jaramillo	587	SOCIOLOGY, work in	66
—, report on the	xliv	SODOMY, absence of, at Cibola	XXXVII
—, see Chia.	l	- among indiana of Patetlan	
Sibola, see Cibola. Sibu'lodá', Isleta name for buffalo	517	- among indians of Petatlan - among indians at Suya	515
Sign language, work in	xxxi	- among Pacaxes	516 514
Sionalino by various means	xxxii	Solis, Francisco de	514
Signs, use of, by plains indians		Solis, Isidoro DE, mention of, by Jara-	529
Sikvatki, excavations at	519	millo	592
SILVER found by Coronado at Cibola	563	Solis de Meras, Gonzalo, mention of,	582
- found by Spaniards at Yuqueyunque	511	by Jaramillo	592
—, reports of, from Quivira 503, 5	504, 512	SOLOMON, S., Menomini treaty commis-	
— mines in Culiacan	514	sioner	21

\mathbf{Page}		Page
SOMATOLOGIC classification of indians xxvii	SUMAC, wild, in Quivira	591
Song, mnemonic, of the Ojibwa 106, 107	Sun and the young hunter, folktslo of	181
— of the Menomini	-, ceremony determined by position of	111
— of the moose	in Menomini mythology 92,	
-, rabbit, in Menomini folktale 221	— priests at Tusayau	518
-, see Chant.	- worship by plains indians	578
SONORA, description of	-, see ORIENTATION.	400
-, description of, by Jaramillo 585	SURGEON, mention of, in Spanish army	498
—, food supply in	SUTHERLAND, —, on descent of Menomini	49
- river and valley	chiefs ,	43 502
 valley, location of	SUYA, San Hieronimo removed to	502 515
-, esttlement of, by Spaniards 572	—, description of —, massacre of settlers at	408
- traversed by Friar Marcos	—, destruction of	
SORCERER, see JUGGLERS.	SWAN in Menomini myth	203
SORCERY among the Menomini Iii	SWEAT-BATH before medical treatment	149
- among Pacaxes	—, efficacy of	
SOTO, HERNANDO DE, account of meeting	-, importance of	117
with Ortiz	-, mystic origin of	92
-, soldiers of, hear of Coronado 510	SWEAT-LODGE, construction of	117
—, reputed route of 545	— of the Menomini	255
—, discoveries of	Symbols of flight	129
-, on great plains 529	SYNONYMY, work on	xlv
-, right of, to Niza's discoveries 371		
SOTOMAYOR, HERNANDO DE, on effect of	Tâaiyalone, a stronghold near Zuñi	390
Niza's report	-, see Thunder mountain.	
SOTOMAYOR, JUAN DE, companion of Coro-	TABU of animals among the Algonquian	64-65
nado 477	— of animals by Menomini	44
SOTOMAYOR, P. DE, chronicler of Cardenas'	TAHUS, a tribs in Culiacan	513
expedition 490	TANNING by the Menomiui	261
SPEARHEADS, copper, on Menomini re-	TANO, a pueblo tribe	5 23
serve	TAOS, pueblo of	525
Spinosa, see Espinosa.	- mentioned by Jaramillo	587
SPIRITUALITY among the indiane 39, 66	— called Valladolid by Spaniards	511
SQUASH, see GOURD, MELON.	—, name for Acoma at	492
SQUIRREL in Menomini myth 128, 132	_, visit of Alvarado to	575
—, see Prairie dog.	TARAHUMARA foot-racing	247
STAMBAUGH TREATY	TARASCA, a district in Michoacan	473
STABLINGS in pueblo region	TAREQUE, indian village on great plains.	577
STEVENS, JOHN, quotation from dictionary	TARTARS, use of dogs by	571 492
of	TATTOOED indians visit Friar Marcos	356
STEVENSON, JAMES, reference to memoir	TATTOONS among plains indians	506
byxlviii	-, practice of, among indians	516
STEVENSON, MATILDA C., memoir revised	TECUMTHA among the Menomini	55
by xlviil	_, pips of	248
—, researches by xliv, 359	-, war message to Menomini by	18
STICKNEY, G. P., cited on use of wild rice. 291	TEOUI branch of Opata indians	537
STOCKBRIDGE land cession 22, 25, 31	TEJO, stories told by	472
- land purchase at Green bay 23	TEMINO, Spanish soldier, death of	538
— population and lands 31	TENTS of plains indians, description of	504,
STONE ART, classification of xxxvii	578, 581, 583,	
STONE-CHIPPING by Arizona tribes 275	TERROO NAVALIS demogra to Algreen's	515
Stone implements of Arizona tribes 256	TEREDO NAVALIS, damage to Alarcon's ships by	407
— of the Menomini 260	TERNAUX-COMPANS, HENRI, translation of	407
STOVES of the Menomini	Castañeda by	lv. 413
STRADA, see ESTRADA.	-, translation of Coronado's letter by	580
STURGEON in Menomini myth 202	-, translation of Jaramillo by	584
— scales used in medicine	—, mistake in translating	398
SUAREZ, AGANIEZ, wounded at Cibols 388	—, mistake of, regarding Ispa	585
SUAREZ DE FIGUEROA, GOMEZ, see FIG- UEROA.	-, quotations of translation of Castaneda	
SUAREZ DE PERALTA, JOAN, reminiscences	by	472,
of Coronado's departure	481, 489, 494, 496, 499, 501, 5	
-, on return of Coronado	505, 508, 507, 508, 510, 511, 1 515, 517, 518, 521, 522, 524, 1	
SUGAR, see MAPLE SUGAR.	515, 517, 518, 521, 523, 524, 5 529, 531, 532, 533, 538, 539,	
		044, 04 0

Th was the or Thos	Page	(1)	Page
TE-UAT-HA OF TAOS.	511	TOTEMIC MARKS ON GRAVES	74, 240
TEULES, a Mexican term TEWA pueblos	524	- organization of the Menomini	42
Texas, copperfound in, by Cabeza de Vaca.	525 350	TOTEMS of the Menomini	30-42
-, intended destination of Narvaez	346	TOTONTEAC, oartographic history of	403
-, limit of De Soto's government	370	-, Coronado's account of	560
Teyas, Cicuye besieged by	524	-, cultivation of cotton at	550
— met hy Coronado 507,		— identified with Tuesayan	357
-, description of, by Coronado	581	-, see Hopi, Moki, Tusayan.	
— identified with Comanche	396	TOVAR, FERNANDO DE, position of	477
THOMAS, CYRUS, researches by		TOVAR, PEDRO DE, appointment of, as	.=-
THREADS of basewood fiber	259	ensign	477
THUNDER in Potawatomi myth	209	-, accompanies Gallego to Corazones	395
THUNDER MOUNTAIN, mesa near Zuñi	390	-, journey of, from Tiguex to Corazones.	577
—, rains at	517	-, at San Hisronimo.	502
-, visit of Coronado to	- 565	-, flight of, from Suya	
THUNDERERS in Menomini myth. 39, 40, 92.		-, discovery of Theayan by lvii, 390, 488	
TIBEX, see TIQUEX.		-, wounded by indians	557
TIBURON ISLAND in gulf of California	554	-, use of papers of, by Mota Padilla	536
TIENIQUE, possible printer's error in		TOWANAPEE, Menomini treaty commis-	01
Pacheco y Cardenas for Cicuye	587	sioner TRADE between plains and pueblo indians	21 578
TIGERS found in Cibola by Coronado	560	— among plains indians	578 527
TIGUA, name of Acoma among the	492	— of Sonora indians with Cibola	357
TIGUEX, cartographic history of	403	- of Spaniards with Colorado river in-	997
-, description of 519,	520, 524	dians	406
-, description of, by companions of Cor-	,	-, indian stories of	472
onado	569, 575	TRADITIONS preserved by medicine society	67
-, description of, by Jaramillo	587	TRAIL, method of marking, on great	
—, discovery of, by Alvarado … lvil, 390,	491, 594	plaine	
—, indians of, refuse to trust Spaniards	499, 503	TRANSPORTATION, sec DOOS, TRAVOIS.	, 505, 511
-, revolt of indians at	576	TRAPS of the Menomini	273
-, siege of, by Spaniarde	497,500	TRAVOIS, dog saddle used hy plains in-	210
—, death of Friar Juan at	401	dians	527
, river of, identified with Rio Grande	390	TREACHERY of indians in Mixton war	408
TIRIPITIO, meeting of Alvarado and Men-		- of indians toward Spaniards	498
doza at	409	TREATIES with the Menomini	20-31
TIZON, RIO DEL, Spanish name for Colo-		TREATY of Butte des Morts	27
rado river	407	TREE-BUEIALS of the Menomini	241
-, reason for name of	485	TREES, mystic, in Menomini ceremonial	90
—, see Colorado River.	250	TREJO, HERNANDO, death of brother of	500
TLAPA, estate at, given to Coronado	379 594	TRENTON GRAVELS, study of the	XXXV
TLAUELE, Mexicsn word	524	TROUGHS of the Menomini	257
Tobacco ceremony of the Menomini	215 247	TROWBEIDGE, —, Menomini and Winne-	
- dance of the Menomini	187	bago treaty by	25
— in Menomini myth		Tauxillo, adventure of, with devil	481
-, mystic origin of offering in Menomini ceremonial	200, 200	TSHAYRO-TSHOAN KAW, Menomini treaty	
- offerings to the dead	69	signer	28
— onerings to the dead— — nsed in ball game	128	TSHEKATSHAKEMAU, genealogy of	45, 52
-, use of, by Menomini		TSHISAQKA, see JUGGLERS.	
—, see Smoking.		TŬ-ATA', native name of Taos	575
TOBAR, see TOVAR.		TUBES, bone, used in treatment of disease	149
TOMAU, genealogy of	54, 58	TUÇAN or TUCANO, see TUSAYAN.	
—, death of	55-56	Tuna, native American fruit	515
TOMSON, ROBERT, on Mexico in 1556		—, preserve made from	487
-, quotation from	507	TUOPA, Picuris name for Taos	
TONALA, settlement of, by Guzman	473	TURE, name of indian slave who de-	
TONKAWA identified with the Querecho	396	scribed Quivira	
Topia or Topika, in Durango	353	-, communications of, with devil	
TOPIRA, expedition of Coronado to	476	—, stories of — stories of, told by Castañeda	
TORRE, DIEGO PEREZ DE LA, appointed to		-, Stories of, told by Castaneda	
replace Nuño de Guzman	357	-, reports of stories told by	
-, administration of	474	—, motive of, in misleading Coronado	588
-, mention of son of	592	-, execution of 509	
Torres of Panuco, wounded at Cibola	557	TURKEY PLUMES, use of, for garments	
TORRES OF FANUCO, WOLLING & CIDOLS			

Page	Pag
TURQUOIS brought from north by Sonors	VETANCURT, A. DE, on date of Padilla's
indians 357	martyrdom
—, collection of, by Estevan	Vigliega, horse of, killed at Cibols 55
— of pueblo indians 489, 518, 549, 561, 573	VILLALOBOS, R. G. DE, voyage of, across
-, presents of, made to devil	Pacific
-, mystic power of the	the Indies
Tusayan, ceremonials st	VILLAGRA, G., on marriage of pueblo in-
-, cultivation of cotton at 550	dians
-, description of	VIMONT, B., record of Nicollet's journey
-, description of, by Jaramillo 586	by 1
-, description of, by Zuñi indian 488	Virgins among the Tahus
- known to Sonora indians	-, treatment of, smong pueblo iudians 522, 52
-, visit of Tovar to 1vii, 390, 562, 593	VOCABULARY of the Menomini 294-32
-, Tucsno identified with 390	- of the Menomini, reference to li
—, see Hopi, Moki.	
Tuskarora land cession 26	Wâreno, shamans of the Menomini. 02, 66, 151-15
Tuskaróra-English dictionary, work	WABENO MITAMU, genealogy of
onxlii	WABOSSO in Menomini myth 20
TUTAHACO pueblos	WACAQUON, Menomini tresty commis-
-, Coronado's visit to 492	sioner 2
-, description of, by Jaramillo 587	WAKASHAN BIBLIOGRAPHY, work ou xlii
worship of cross at	WALAPAI, stone implements of the 256, 28
TUTAHAIO, Tigua name for Acoma 492	WALNUTS, wild, found by Coronsdo 50
TUTHEA-NÂY, Tigua name for Acoma 492	WAMPUM exchanged for prisoners 1 WAPA KA RIVER, Menomini name of 19
TUXEQUE, indian village on great plaine. 577	
TUZAN, see TUSAYAN.	
TWINE-MAKING by the Menomini 260	WARBANO, Menomini treaty commis-
UBEDA, F. LUIS DE, see LUIS.	sioner 2
ULLOA, FRANCISCO DE, explores gulf of	WARREN, W. W., on Ojibwa ceremonial
California	terms
-, limit of explorations of 404	WARRIORS, proportion of, to population. 3
Umbwayoeezhio, Ojibwa troaty signer 28	WASH, R., Menomini treaty commissioner 2
UPATRICO, settlement of 515	WATER, worship of, by pueblo indians . 56
URABA, indian village mentioned by Jar-	WATERCRESS, native American 51
amillo 587	WATER DEMONS in Menomini myth 227, 23
-, see Braba, Taos, Yuraba.	WATERMELONS, introduction of, into pue-
Urine, use of, as mordent	blo county 55
URREA, LOPE DE, companion of Coronsdo. 477	WAU-KAUN-HOA-NOA-NICK, Monomini
_, indians interviewed by 499	treaty signer 2
UTE linguistic affinity 525	WAUNK-TSHAY-HEE-SOOTSH, Menomini
— stone knives	treaty signer 2
Utensils of the Monomini	WAUWAUNISHKAU, Ojibwa treaty signer. 2
VACAPA, identification of	WAYISHKEE, Ojibwa treaty signer 2
VACAPAN, province crossed by Coronado. 487	WEAPONS, indian 49
VALLADOLID, Spanish name for Brabs 511, 525	-, lack of, in New Spain 54
VALLE DE LOS VELLACOS, see VALLEY OF	-, mystic power of 22
Knaves.	- of the Menomini 27
Vallecillo, settlement of	_ of pueblo indlans 404, 548, 56
VALLEY OF KNAVES, rebellious indians in 502	WEAVING, see BEAD-WORKING, MATS.
VARGAS, LUIS RAMIREZ DE, companion of '	WEEKAY, Menomini treaty commissioner 2
Coronado 477	Well dug by besieged indians
VAUDREUIL, MARQUIS DE, Canada surren-	WHEANK-KAW, Menomini troaty signer 2
dered by 16-17	WHISKERS, uame given to Cicuye indian. 490, 49
VEGETATION of great plains	- taken prisoner by Alvarado 49
of pueblo country	-, release of
VERA CRUZ, port of New Spain 348	WHITE MOUNTAIN APACHE RESERVATION
VERMEJO, RIO, crossed by Coronado 586	traversed by Niza
-, identified with Colorado Chiquito 482	— crossed by Coronado
VERMEJO, HERNANDO, companion of Cor-	WHITTLESEY, CHARLES, on Menomini characteristice
onado	TYT
VERMIZZO, HERNANDO, companion of Cor-	WICHITA LANGUAGE, study of the
	near
	Wicker Baskets among pueblo indians. 56
-, with Coronado at Cibola 388	

Pa	ge		Page
Wigwam, etymology of	70	XALISCO, settlement of, by Guzman	473
WILDCAT, native Algerican 5	517	—, destination of Alarcon at	478
— in pueblo region 5	518	XIMENA, pueblo of	523, 525
WILLIAMS, E. H., JR., on Eleazer Will-		-, name of, forgotten by Jaramillo	587
iams 23-	-24		
WILLIAMS, ELEAZER, eketoh of 23-	-24	YAQUI or YAQUIMI, river and settlement	
	30	of	515, 553
WIND, mystic origin of	92	- river followed by Coronado	584
WINE, native American, of pitahaya 5	516	- river north of Galicia	386
WINNEBAGO at Braddock's defeat	16	Yokes made by Menomini	289
- ceremony, Ojibwa embellishment of	62	YSOPETE, a painted plains indian	505, 507
-, early statue of the	19	- supplants Turk in confidence of Coro-	
·	109	nedo	509
— habitat in 1634	15	-, efforts of, to guide Coronado	588
	25	YUCATAN explored by Alvarado	352
· ·	27	YUCCA FIBER, use of, for garments	517
	110	-, preserve made from	487
-, origin of name 2	205	YUGEUINGOE pueblo	525
	25	-, indian form for Yuqueyunque	510
= .= .	143	YUMA INDIANS. Coronado's account of	554
Winship, G. P., memoir by, on Coronado		-, description of	485
expedition	313	YUQUEYUNQUE, pueblo of	525
WINSOR, JUSTIN, acknowledgments to. 339, 413, 5		-, visit of Barrionuevo to	-5 / 0
	501	-, see Yuoeuingge.	,
	14	YURABA, visit of Alvarado to	575
	233	, see Braba, Uraba.	
	514	· ·	
-, see Jugglery.	- 1	ZACATECAS, a Mexican province	545
	28	-, missionary work in	401
Wolves in Menomini mytb 11	15,	ZALDYVAR, see SALDIVAR.	
116, 172, 183, 201, 2	233	ZARAGOZA, JUSTO, editor of Susrez de Pe-	
- on great plains 5	528	ralta	364
Women, functions of, in pueblo ceremo-		-, on murder of Cortes' wife	473
nies 5	518	ZÁRATE-SALMERON on native American	
-, surrender of, by indians 4	199	liquor	516
	294	Zuñi, burial customs at	519
WOODENWARE of the Menomini 256, 2	257	—, ceremonishs of	
WOODPECKER in Menomini myth 2	229	-, discovery of	lvii
WOOD-WORKING by the Menomini 2	241	-, foot-racing by the	247
-, see Canoes.		-, fruit preserves made by	487
WRIGHT, MARY I., illustrations prepared		, name of Acoma among indians of	490
by xlv	vii	-, salt supply of.	550
-	- 1	—, tame eagles among	516
XABE, indian from Quivira, with Coro-		- treatment of Mexicans at ceremonies	361
nado 504, 5	511	- RIVER crossed by Coronado	482

0

